

National Environmental Policy Act (NEPA) Quarterly Schedule of Proposed Actions

Second Quarter, April - June 2002

Dakota Prairie Grasslands 240 West Century Avenue Bismarck, ND 58503

Hello!

Enclosed is the Schedule of Proposed Actions for the Dakota Prairie Grasslands.

Each year we conduct environmental analysis and planning for a wide variety of projects. Your participation in the analysis for these projects can promote better decisions by informing us of your concerns regarding the potential impacts of our proposed projects and by reviewing our analysis and alternatives.

This Schedule is produced quarterly and includes project proposals we anticipate working on in the coming months. Some of the projects on this list are repeated from the previous Quarter, while projects, which are just getting underway appear here for the first time.

The Schedule is not exhaustive. Analysis of some projects may start and finish before the next Schedule is published and mailed. When this happens, we will include the project in the Schedule as "completed".

The Schedule is used solely to provide notice to interested and affected agencies, organizations, and individuals of upcoming proposals, which may undergo environmental analysis and documentation. The purpose of the schedule is to give early, informal notice of proposals so the public can become aware of Forest Service activities and indicate their interest in specific proposals. It is not intended as a substitute for routine scoping described in Section 11 of the NEPA Handbook.

This schedule is not a NEPA document nor is it a solicitation for comments. Comments addressed to this schedule do not provide standing for appeal purposes. There is a contact person listed for each project, feel free to contact that person for additional information on projects that interest you.

If you have general questions or suggestions regarding this Schedule, please call our NEPA Coordinator, Charlene Bucha Gentry, at (701) 250-4443.

A map is included to show approximate proposal locations.

If you are no longer interested in receiving the Schedule, please let us know and your name will be removed from the mailing list.

Thank you for your interest in the Dakota Prairie Grasslands.

Sincerely,

Dave Pieper

David M. Pieper Grasslands Supervisor

NEPA Decision Terms

The Forest Service documents decisions in different ways depending on the type of environmental analysis conducted to inform the decision.

ROD (**Record of Decision**) - This type of decision is used when an Environmental Impact Statement (EIS) has been produced. Decisions documented in a Record Of Decision are subject to administrative appeal.

EIS (Environmental Impact Statement) - This document discloses the environmental impacts to be expected from the proposed action and from specific alternatives to the proposed action. An EIS is prepared when significant environmental impacts are anticipated. Your comments are requested within 45 days of release of a Draft Environmental Impact Statement (DEIS). **Your comments are considered prior to making the final decision** and are responded to in the Final Environmental Impact Statement (FEIS).

DN (**Decision Notice**) - This type of decision is used when an Environmental Assessment (EA) is conducted and it is concluded that no significant environmental impact will result from implementing the preferred alternative. (If a significant environmental impact will result, an EIS must be prepared.) Decisions documented in a Decision Notice are subject to administrative appeal unless there has been no expression of public interest in the action.

EA (Environmental Assessment) - This document discloses the environmental impacts to be expected from the proposed action and from specific alternatives to the proposed action. An EA is prepared when significant environmental impacts are not anticipated or when there is a question as to the extent of the impacts. Your comments are requested within 30 days of release of an EA. Your comments are considered prior to making the final decision and are responded to in an appendix to the EA.

DM (**Decision Memo**) - This type of decision is used when the environmental analysis has been "categorically excluded" (CE) from documentation in an EA or an EIS. Ordinarily, decisions documented in a Decision Memo are not subject to administrative appeal.

CE (Categorical Exclusion) - A number of categories of action have been determined from prior experience and analysis to result in no significant impact to the environment. If a proposed action falls into one of these categories, and if no extraordinary circumstances exist which might cause a significant impact in the specific case, these actions can be "categorically excluded" from documentation in an EA or EIS. Unlike an EA or EIS, there is no formal predecision comment period with a categorical exclusion (except for scoping).

The following categories have been created to provide consistency in the Project Status portion of the Schedule. Please refer to this table if you have questions regarding the meaning of a specific status.

through letters, meetings, field trips, or telephone.

Public Involvement: Public Involvement also described as scoping is an early and open process for determining the scope of issues to be addressed and for identifying significant issues related to a proposed action. During scoping the Forest Service invites participation from anyone interested in the proposed action, as well as affected Federal, State and local agencies and Indian Tribes. Scoping is often accomplished

Developing Alternatives: For an EA or EIS, alternatives are developed to address issues raised during scoping. Alternatives considered in detail must respond to the purpose of the project.

Analysis: The analysis phase includes managing issues identified during scoping, developing alternatives to the proposed action, and analyzing effects.

Comment Period: There is a 30-day comment period for an EA. There is a 45-day comment period on a Draft EIS. Solicitation of comments for an EA and EIS will include a legal notice in the Forest's Newspaper of Record. The appropriate decisional document is prepared for each project. Once a decision has been made, a legal notice is published in the Bismarck Tribune or the Rapid City Journal. The next step is to implement the project.

Decision Pending: Comments received on the proposal will be considered in decision-making.

Completed: Once a Decision Notice, Record of Decision, or Decision Memo is signed it will be entered in the Schedule as completed.

Project Status

Grassland-Wide Assessments, Amendments

Dave Pieper, Grasslands Supervisor

Map No.	Project Name	Contact or Team Leader	Project Description	Tentative Decision Date	Project Status
N/A	Bureau of Land Management and Forest Service Off- Highway Vehicle Plan Amendment for Montana, North Dakota, and South Dakota	Jerry Majerus (BLM) 406-538-1924	A joint proposal between the US Forest Service and the Bureau of Land Management for managing off-highway vehicle (OHV) use on public land.	January 2001	Final Environmental Impact Statement (FEIS) and Record of Decision signed January 4, 2001 - Appealed - Lawsuit in ND
N/A	Northern Great Plains Land Management Plan Revisions	Northern Great Plains Planning Team; USDA Forest Service, 125 North Main St., Chadron, NE 69337 308-432-0300	The Northern Great Plains Management Plans Revisions is a combined planning effort of the Dakota Prairie Grasslands, Medicine Bow-Routt, and Nebraska National Forests. This effort will revise the Three Land and Resource Management Plans for the National Grassland units on the Medicine Bow-Routt National Forest, all the units of the Nebraska National Forest, and the Dakota Prairie Grasslands. The three Management Plans describe the desired conditions for these public lands and set direction to maintain or move toward those conditions.	May 2002	FEIS and Revised Plans released July 27, 2001. Six-month comment period through January 22, 2002. Content Analysis of comments in process.
N/A	Forest Service Roadless Area Conservation	Scott Conroy National Forest System Roadless Project, PO Box 96090 Washington, DC 20090- 6090 703-605-5299	Forest Service proposes new regulations to protect certain roadless areas within the National Forest System. The proposed action would prohibit road construction and reconstruction in inventoried roadless areas and require responsible Forest Service officials to evaluate whether and how to protect roadless characteristics as part of the forest planning process at the next forest plan revision.	January 2001	FEIS and Record of Decision signed January 5, 2001 In Litigation Enjoined Under Review

Northern Great Plains Land and Resource Management Plan Revision Update The Northern Great Plains Land and Resource Management Plan Revision process has been underway for six years. On July 27, 2001 the Notice of Availability (NOA) for the FEIS and Revised LRMP was published in the Federal Register. This began a 180-calendar day comment period, which ended on January 22, 2002.

Letters received during the six-month comment period are currently undergoing content analysis for substantive comments and new issues. Following review of all comments, action or responses to substantive comments and new issues will be incorporated in the FEIS as appropriate and will be made available to the public. The Forest Service will continue to accept comments throughout the process until a Record of Decision (ROD) is signed. Comments can be sent to either the Chadron, Nebraska address or the Dakota Prairie Grasslands office. We anticipate signing a ROD in May 2002.

Miscellaneous Projects

Map No. – S = Sheyenne R.D., GR = Grand River R.D., MC = McKenzie R.D. and ME = Medora R.D.

lap No.	Project Name	Contact or Team Leader	Project Description	Tentative Decision Date	Project Status
S-1	Richland County Drain #10 Management	Colleen Rufsvold 701-683-4342	Proposal to grant Richland County Water Resource District a long term Special Use Permit for the purpose of day-to-day maintenance of 3.5 miles of the drain.		Information gathering
Sheyenne District Wide	District Transportation Plan	Colleen Rufsvold 701-683-4342	Evaluate which roads will be needed for future management and which roads can be removed from the system.	June 2002	Public Involvement
GR-3	Perkins County Rural Water Users	Mary Haase 605-374-3592	Construction of approx. 450 miles of water supply pipeline, pump stations, and storage facilities to provide potable water to Perkins County, SD. Approx. 15 miles of the pipeline will cross the Grand River NG.	Spring 2002	Public Involvement
Grand River District Wide	Apiary Special Use Permit	Mary Haase 605-374-3592	Proposal to issue a 5-year term permit for the placement of apiaries on the Grand River NG	Spring 2002	Decision Pending
MC-1	Livestock Water Dam Reclamation	Kevin Sullivan 701-842-2393	Reclamation of two abandoned stock water dams. Dams are located in SWSE Sec.10, T147N,R99W and the SESE of Sec. 23, T138N,R102W.	March 2002	Decision Pending
MC-20	Livestock Water Dam Reclamation	Kevin Sullivan 701-842-2393	Reclamation of seven abandoned stock water dams. Contact Kevin Sullivan for locations.	November 2002	Analysis
ME-6	Bear Paw Energy	Tina Thornton 701-225-5151	Proposal to bury 2,300 feet of 6 inch steel gas pipeline to connect the Mystery Creek Compressor Station to an existing pipeline.	March 2002	Public Involvement
ME-10	Bear Paw Energy	Tina Thornton 701-225-5151	Proposal to bury 800 feet of 6 inch poly gas pipeline to connect the Westport 21-29 well to an existing pipeline.	March 2002	Public Involvement
ME-37	Consolidated Telephone Coop	Tina Thornton 701-225-5151	Proposal to replace 2600 feet of telephone cable	May 2002	Public Involvement
ME-38	West Plains Electric Coop, Electric Line	Tina Thornton 701-225-5151	Proposal to bury 17,877 feet of 7.2KV electric line to connect to Upton #3-1H oil well to electric service. (Incorrectly entered as 3-14 in last quarterly)	Spring 2002	Analysis
ME-39	West Plains Electric Coop, Electric Line	Tina Thornton 701-225-5151	Proposal to bury 1143 feet of 7.2 KV electric line to connect the Westport Fed 21-29 oil well to electric service.	March 2002	Public Involvement
ME-41	Slope Electric Coop, Electric Line	Tina Thornton 701-225-5151	Proposal to bury 461 feet of 14.4 KV electric line to connect the Continental Bucklin 14-20H oil well to electric service.	April 2002	Public Involvement
ME-42	Slope Electric Coop, Electric Line	Tina Thornton 701-225-5151	Proposal to bury 171 feet of 14.4 KV electric line to connect the Continental Mosquito 14-17H oil well to electric service	March 2002	Public Involvement
ME-43	West Plains Electric Coop, Electric Line	Tina Thornton 701-225-5151	Proposal to bury 1,117 feet of 14.4 KV electric line to connect the Slawson 5-1 oil well to electric service.	Spring 2002	On Hold
ME-45	West Plains Electric Coop, Electric Line	Tina Thornton 701-225-5151	Proposal to bury 4,295 feet of 14.4 KV electric line to connect JV Tower Butte Tank Battery and oil well to electric service.	Spring 2002	On Hold

Miscellaneous Projects Continued Map No. – S = Sheyenne R.D., GR = Grand River R.D., MC = McKenzie R.D. and ME = Medora R.D.

Map No.		Contact or Team Leader	Project Description	Tentative Decision Date	Project Status
ME-	West Plains Electric Line	Tina Thornton 701-225-5151	Proposal to replace 2,898 feet of 7.2 KV electric line to connect Westport #1-1 oil well to electric service.	Spring 2002	On Hold
ME-	West Plains Electric Coop, Electric Line	Tina Thornton 701-225-5151	Proposal to bury 2898 feet of 7.2KV electric line to connect to Westport #1-1 oil well	July 2001	Project on Hold



Roads Projects

Map No. – S = Sheyenne R.D., GR = Grand River R.D., MC = McKenzie R.D. and ME = Medora R.D.

Map No.	Project Name	Contact or Team Leader	Project Description	Tentative Decision Date	Project Status
ME-12	Billings County Road Reconstruction	Tina Thornton 701-225-5151	Proposed reconstruction of existing road and replacement of existing bridge	March 2002	Decision Pending
ME-16	Billings and Golden Valley County – W. River Road (FH #12) Corridor Study	Tina Thornton 701-225-5151	Proposal to upgrade and realign Forest Highway 12 (West River Road) from Interstate I-94 to Bell Lake. NEPA document will be completed by Dept. of Transportation.	2002	Analysis
GR-2	Pasture 9 Road Reconstruction	Mary Haase 605-374-3592	Proposal to upgrade approx. 6 miles of road in Pasture 9 due to safety concerns	Summer 2002	Public Involvement
MC-17	Pasture 6 Two-Track Relocation	Kim Brunelle 701-842-2393	Relocation of approximately 475 feet of two track road to mitigate erosion concerns.	Spring 2002	Project Dropped
ME-40	Slope County Road Reconstruction	Tina Thornton 701-225-5151	Proposed reconstruction of 9,200 feet of FDR 784-3	May 2002	Decision Pending
S-2	1240 Road	Colleen Rufsvold 701- 683-4342	Reconditioning/reconstructing of 2 miles of road. Rehabilitation of abandoned road	September 2002	Public Involvement

Minerals, Oil, and Gas Projects

Map No. – S = Sheyenne R.D., GR = Grand River R.D., MC = McKenzie R.D. and ME = Medora R.D.

Map No.	Project Name	Contact or Team Leader	Project Description	Tentative Decision Date	Project Status
ME-2	Upton Oil Well Pad and Access Road 2-23	Cheryl Endrud 701-225-5151	Proposed construction of 2.5-acre well pad and approximately .25 miles of access road. This well would develop Private minerals.	June 2002	Public Involvement
ME-3	Amerada Hess MHMU 32H Oil well pad and access road	Roy Swalling 701-225-5151	Proposed construction of 2.5-acre well pad and approximately 1200 feet of access road. This well would develop outstanding (private) and federal mineral estate.	Spring 2001	On Hold
ME-4	Upton 13-1 Oil Well pad and access Road	Cheryl Endrud 701-225-5151	Proposed construction of 2.5 acre well pad and approximately 3500 feet of access road. This well would develop Private minerals.	April 2002	Public Involvement
ME-5	Summit Resources Seismic	Roy Swalling 701-225-5151	Proposal to conduct 2D shothole seismic	December 2001	COMPLETED, Decision Memo Signed 11/30/01
ME-7	Upton 3-13 Oil Well and Access Road	Cheryl Endrud 701-225-5151	Proposed construction of 2.9 acre oil well pad and approximately 1677 feet of access road. This well would develop Federal minerals.	May 2002	Public Involvement
ME-14	Upton 12-3 Oil Well Pad and access Road	Cheryl Endrud 701-225-5151	Proposed construction of 3.2-acre well pad and approximately 3500 feet of access road. This well would develop Private minerals.	February 2002	Dropped
ME-15	Upton 4-3 Oil Well Pad and access Road	Cheryl Endrud 701-225-5151	Proposed construction of 3.2-acre well pad and approximately 2100 feet of access road. This well would develop Private minerals.	February 2002	Dropped
ME-18	Upton 7-3 Oil Well Pad and access Road	Cheryl Endrud 701-225-5151	Proposed construction of 3.2-acre well pad and approximately 2000 feet of access road. This well would develop Private minerals.	February 2002	Dropped
ME-20	Belco Energy Corp. Federal 4-21H Oil well pad and access road.	Roy Swalling 701-225-5151	Proposed construction of 2.5-acre well pad and reconstruction of approximately .5 miles of access road. This well would develop Federal minerals.	Winter 2001	On Hold
ME-21	Westport Tree 14-33 Oil Well Pad and Access Road	Roy Swalling 701-225-5151	Proposed construction of 3.2 acre oil well pad and approximately 500 feet of access road. This well would develop Federal minerals.	February 2002	Analysis
ME-22	Whiting Petroleum Corp. 1-21H Oil well Pad and Access Road	Cheryl Endrud 701-225-5151	Proposed construction of 2.7-acre well pad and approximately 1 mile of access road. This well would develop Federal minerals.	June 2002	Public Involvement
ME-23	Upton 4-2 Oil Well Pad and access Road	Cheryl Endrud 701-225-5151	Proposed construction of 3.2-acre well pad and approximately 2900 feet of access road. This well would develop Private minerals.	February 2002	Public Involvement
ME-24	Upton 2A-11 Oil Well Pad and access Road	Cheryl Endrud 701-225-5151	Proposed construction of 3.2-acre well pad and approximately 1500 feet of access road. This well would develop Private minerals.	March 2002	Public Involvement

Minerals, Oil, and Gas Projects Continued Map No. – S = Sheyenne R.D., GR = Grand River R.D., MC = McKenzie R.D. and ME = Medora R.D.

Map No.	Project Name	Contact or Team Leader	Project Description	Tentative Decision Date	Project Status
ME-25	Upton 12-2 Oil Well Pad and Access Road	Cheryl Endrud 701-225-5151	Proposed construction of 2.6 acre oil well pad and approximately 2,700 feet of access road. This well would develop Federal minerals.	January 2002	Analysis
ME-26	Westport 24-29 Oil Well Pad and Access Road	Roy Swalling 701-225-5151	Proposed construction of 3.4 acre oil well pad and approximately 500 feet of access road. This well would develop Federal minerals.	February 2002	Analysis
ME-27	Whiting Petroleum Corp. 1-24H Oil well Pad and Access Road	Cheryl Endrud 701-225-5151	Proposed construction of 2.7-acre well pad and approximately 500 feet of access road. This well would develop Federal minerals.	June 2002	Public Involvement
ME-28	Whiting Petroleum Corp. 1-30H Oil well Pad and Access Road	Cheryl Endrud 701-225-5151	Proposed construction of 2.7-acre well pad and approximately 1 mile of access road. This well would develop Federal minerals.	June 2002	Public Involvement
ME-30	Whiting Petroleum Corp. 1-8H Oil Well Pad and access Road	Cheryl Enderud 701-225-5151	Proposed construction of 2.5 acre oil well pad and approximately 400 feet of access road. This well would develop Federal minerals.	January 2002	On Hold
ME-31	Whiting Petroleum Corp. 1-17H Oil Well Pad and access Road	Cheryl Enderud 701-225-5151	Proposed construction of 2.5 acre oil well pad and approximately .5 miles of access road. This well would develop Federal minerals.	January 2002	COMPLETED, Decision Notice Signed 12/26/01
ME-32	Whiting Petroleum Corp. 1-18H Oil Well Pad and access Road	Cheryl Enderud 701-225-5151	Proposed construction of 2.5 acre oil well pad and approximately .75 miles of access road. This well would develop Federal minerals.	January 2002	COMPLETED, Decision Notice Signed 12/26/01
ME-34	Equity Oil Company, 32-4 Oil Well Pad and Access Road	Roy Swalling 701-225-5151	Proposed construction of 2.5 acre oil well pad and approximately .5 miles of access road. This well would develop Federal minerals.	Late Summer 2001	On Hold
ME-36	Upton 1A-11H Oil Well Pad and Access Road	Cheryl Endrud 701-225-5151	Proposed construction of 3.7 acre oil well pad (4 wells) and approximately 2,000 feet of access road. This well would develop Federal minerals.	March 2002	Public Involvement
ME-46	Upton 10-2 Oil Well Pad and Access Road	Cheryl Endrud 701-225-5151	Proposed construction of 3.2 acre oil well pad and approximately 50 feet of access road. This well would develop Federal minerals.	March 2002	Public Involvement
ME-48	Upton 1-23H Oil Well Pad and Access Road	Cheryl Endrud 701-225-5151	Proposed construction of 3.7 acre oil well pad and approximately 2000 feet of access road. This well would develop Outstanding private minerals.	April 2002	Public Involvement
ME-52	Upton 2-23 Oil Well Pad and Access Road	Cheryl Endrud 701-225-5151	Proposed construction of 3.2 acre oil well pad and approximately 600 feet of access road. This well would develop Outstanding private minerals.	May 2002	Public Involvement

Minerals, Oil, and Gas Projects Continued Map No. – S = Sheyenne R.D., GR = Grand River R.D., MC = McKenzie R.D. and ME = Medora R.D.

Map No.	Project Name	Contact or Team Leader	Project Description	Tentative Decision Date	Project Status
ME-53	Upton 2-23 Oil Well Pad and Access Road	Cheryl Endrud 701-225-5151	Proposed construction of 3.2 acre oil well pad and approximately 2100 feet of access road. This well would develop Outstanding private minerals.	May 2002	Public Involvement
ME-54	Westport Tree Top 31-3 Oil Well Pad and Access Road	Roy Swalling 701-225-5151	Proposed construction of 2.5 acre oil well pad and approximately 800 feet of access road. This well would develop Federal minerals.	March 2002	Analysis
ME-51	Slawson 6-1 Oil Well Pad and Access Road	Cheryl Endrud 701-225-5151	Proposed construction of 2.5 acre oil well pad and approximately 1800 feet of access road. This well would develop Federal minerals.	April 2002	Analysis
MC-3	Nance Petroleum Seismic	Elmer Nordsven 701-842-2393	Proposal to conduct shot hole seismic exploration.	May 2002	COMPLETED, Decision Memo Signed 6/24/01
MC-4	Nance Petroleum 13- 30 Oil Well Pad and Access Road	Marvin Giese 701-842-2393	Proposed construction of 2.5 acre oil well pad and approximately 1.2 miles of access road.	March 2002	Decision Pending
MC-14	Griffon 8-32 Oil Well Pad and Access Road	Elmer Nordsven 701-842-2393	Proposed construction of 2.7 acre oil well pad and approximately 20 feet of access road.	June 2002	Public Involvement
MC-15	Headington Oil Seismic	Elmer Nordsven 701-842-2393	Proposal to conduct shot hole seismic exploration.	Spring 2002	Public Involvement Pending
MC-16	Nance Petroleum 11- 1 Oil Well Pad and Access Road	Marvin Giese 701-842-2393	Proposed construction of 2.5 acre oil well pad and approximately .5 miles of access road.	December 2001	COMPLETED, Decision Notice signed 11/30/01

Caring for the Land and Serving People

U.S. Forest Service Mission



Range and Vegetation Management Projects Map No. – S = Sheyenne R.D., GR = Grand River R.D., MC = McKenzie R.D. and ME = Medora R.D.

Map No.	Project Name	Contact or Team Leader	Project Description	Tentative Decision Date	Project Status
Sheyenne District Wide	Allotment Management Plans	Bernadette Braun 701-683-4342	Proposal is to develop or revise 33 Allotment Management Plans on the Sheyenne National Grasslands.		ON HOLD
S-6	West I Riparian Fence	Bernadette Braun 701-683-4342	Fence out rare plant habitat	April 2002	Public Involvement/Analysis
Cedar River National Grassland	Cedar River National Grassland Vegetation Management Plan	Kurt Hansen 605-374-3592	Proposal is to evaluate vegetation management on the Cedar River National Grasslands utilizing such tools as livestock grazing and prescribed fire. This project will result in the revision of the Allotment Management Plans on 9 allotments.	June 2002	Analysis/data collection
GR-4	Cedar River/Grand River Prescribed Burns	Bob Anderson 605-374-3592	Proposal to prescribed burn approx. 400 acres on the Cedar River NG and 1000 acres on Grand River NG	May 2002	Analysis
Grand River District Wide	Grand River National Grasslands Wells	Kurt Hansen 605-374-3592	Proposal is to evaluate the effects of installing water wells in several grazing allotments across the Grand River National Grasslands.	Spring 2002	Analysis
MC-10	NE McKenzie Range Project	Libby Knotts 701-842-2393	Update allotment management plans for pastures12, 13, and 14.	July 2003	Public Involvement
MC-11	Fencing	Kim Brunelle 701-842-2393	Proposal to fence approximately 40 acres to promote rehab of abandoned oil well pads in Pasture 5-5	February 2002	COMPLETED, Decision Memo Signed 11/30/01
MC-12	Fencing	Kim Brunelle 701-842-2393	Proposal to fence woody draw in Pasture 2-5 for rehabilitation purposes and 2) Relocate approximately 2 miles of fence in Pasture 2-5	March 2002	COMPLETED, Decision Memo Signed 11/30/01
MC-13	Pasture 6 Water Tank Relocation	Kim Brunelle 701-842-2393	Relocate water tanks to mitigate adverse impacts to range and archeological Resources	June 2002	Public Involvement
MC -18	Haying Permits	Kim Brunelle 701-842-2393	Haying of non-native crested wheatgrass at seven locations across the Mc Kenzie Ranger District. Contact Kim Brunelle for location of haying areas,	July 2002	Public Involvement
Sheyenne District Wide	2002 Vegetation Manipulation	John Kouns 701-683-4342	Spring and fall prescribed fire and mowing	February 2002	COMPLETED, Decision Notice signed 2/11/02
ME-1	East Marmarth Common Allotment Prescribed Burn	Brian Kempenich 701-225-5151	Proposal to prescribe burn approx. 100 acres in the East Marmarth Common Allotment	March 2002	Decision Pending
Medora District- Wide	Noxious Weed Control	Dean Williams 701-225-5151	Noxious weed control through use of chemical and biological means.	April 2002	Public Involvement

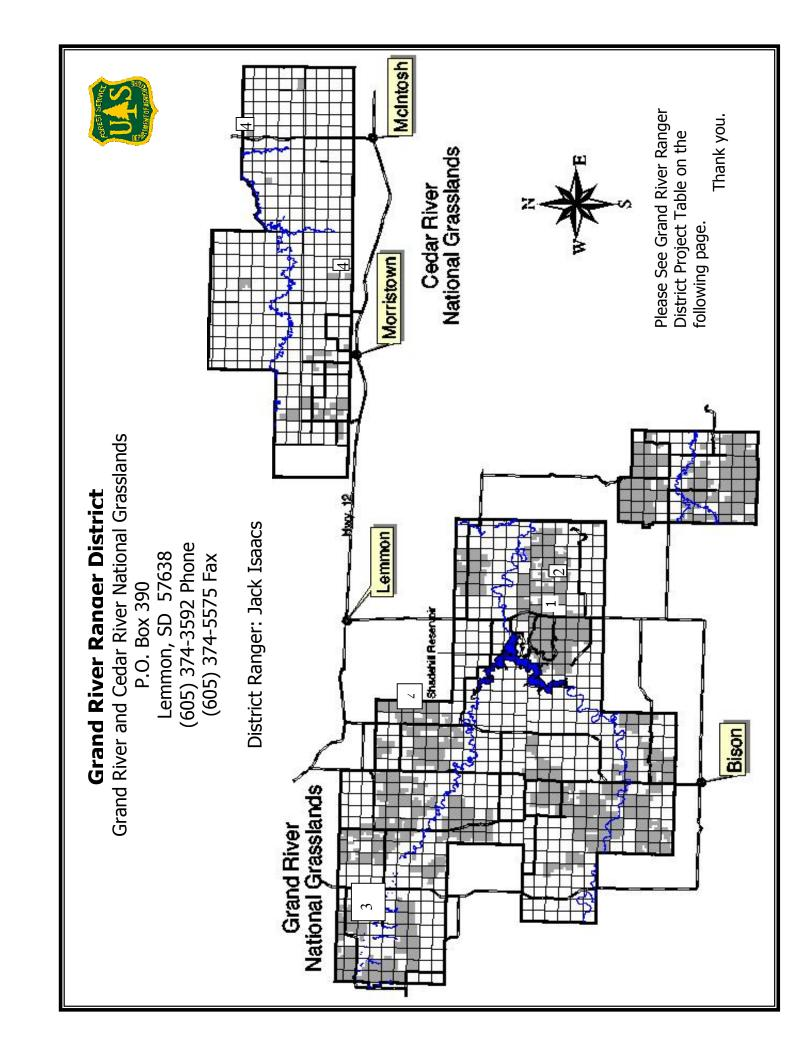
Recreation Projects

Map No. – S = Sheyenne R.D., GR = Grand River R.D., MC = McKenzie R.D. and ME = Medora R.D.

Map No.	Project Name	Contact or Team Leader	Project Description	Tentative Decision Date	Project Status
S-3	Hankinson Hills Recreation Project	Colleen Rufsvold 701-683-4342	Proposal is to build a campground and trail as well as reconstruct an existing road	October 2002	Project Initiation
S-4	Hoofda Hotel Outfitter and Guide Permit	Colleen Rufsvold 701-683-4342	Proposal to issue a O/G permit for horseback riding in the Hankinson Hills	December 2002	Project Initiation
GR-1	Little Egypt Road and Recreation Area Improvement	Mary Haase 605-374-3592	Proposal is to improve approximately 1.5 miles of system road for better access, construct approximately 5 miles of trail and trail head at the Pasture 9 reservoir.	Summer 2002	Analysis
MC-2	Corral Creek Bridge	Marvin Giese 701-842-2393	Proposal to construct a trail bridge across Corral Creek.	Winter 2002	Decision Pending
MC-5	Tobacco Garden Lewis & Clark Overlook/Interpretive Trail	Gary Foli 701-842-2393	Proposal to build an access road, parking lot, overlook, and interpretive trail along the shores of Lake Sakakawea.	Spring 2002	Public Involvement
MC-6	Little Knife Outfitters – Outfitter & Guide Permit	Tom Turck 701-250-4443	Proposal to issue a five year term special use outfitter and guide permit for guiding trail rides	July 2002	Public Involvement
MC-19	Sather Lake Campground	Gary Foli 701-842-2393	Renovation of Sather Lake Campground	Summer 2002	Public Involvement
ME-47	Theodore Roosevelt Medora Foundation Outfitter & Guide Permit	Tom Turck 701-250-4443	Proposal to issue a five year term special use outfitter and guide permit for guiding trail rides	July 2002	Public Involvement
ME-49	Logging Camp Ranch Outfitter & Guide Permit	Tom Turck 701-250-4443	Proposal to issue a five year term special use outfitter and guide permit for guiding big game archery hunts.	August 2002	Public Involvement

Hike the North Country National Scenic Trail for a Great Adventure!

The Sheyenne National Grassland is home to 25 miles of the North Country National Scenic Trail which when completed will run from Crown Point, New York to Lake Sakakawea, North Dakota. Along the walk in the grasslands you will see the Greater Prairie Chicken, remnants of tallgrass prairie, bur oak savannahs, and rare plants. The trail offers an array of outdoor experiences such as hiking, horseback riding, camping and picnicking. Whatever your interest, the North Country Trail invites you to come, explore, relax, and enjoy all that the Sheyenne National Grassland has to offer!



Grand River Ranger District Project Table

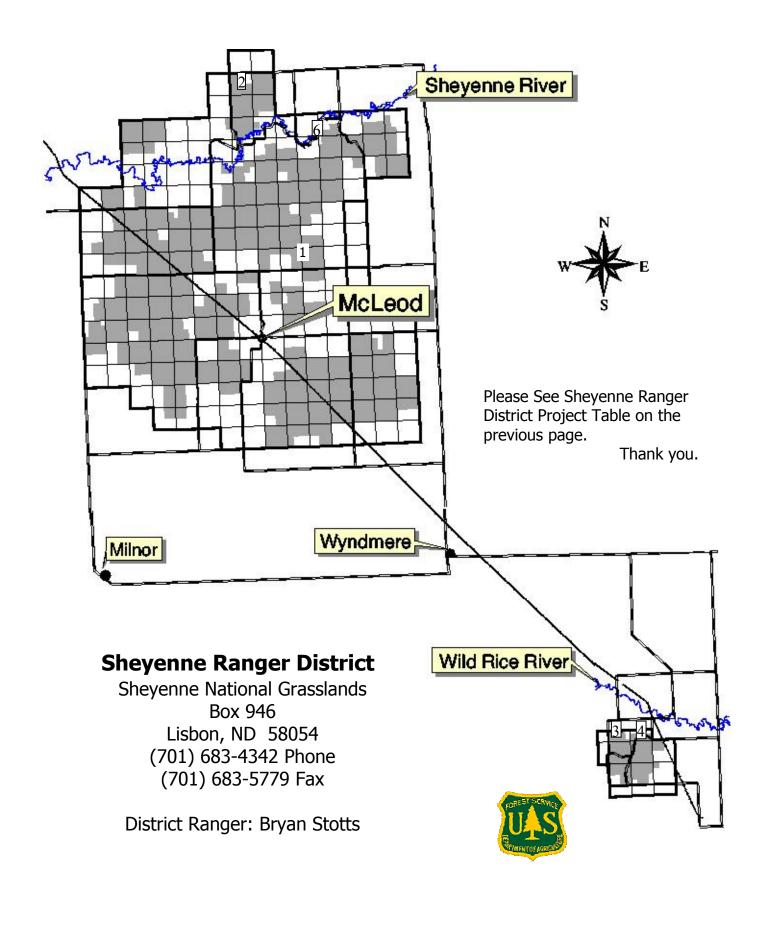
	<u> </u>		
MAP NO.	PROJECT NAME	Email address for Contact or Team Leader	Other Information
1	Little Egypt Road and Recreation Area Improvement	mhaase@fs.fed.us	Analysis
2	Pasture 9 Road Reconstruction	mhaase@fs.fed.us	Public Involvement
3	Perkins County Rural Water users	mhaase@fs.fed.us or Ron Melhouse, Bureau of Reclamation 701-250- 4242 ext.3614	Analysis
4	Cedar River/Grand River NG Prescribed Burns	banderson02@fs.fed. us	Analysis
District Wide	Apiary permit	mhaase@fs.fed.us	Decision Pending
District Wide	Grand River National Grasslands Wells	kahansen@fs.fed.us	Analysis area includes the entire Grand River National Grasslands as a result it is not identified on the map.
District Wide	Cedar River National Grasslands Vegetation Management Plan	kahansen@fs.fed.us	Analysis area includes the entire Cedar River National Grasslands as a result it is not identified on the map.

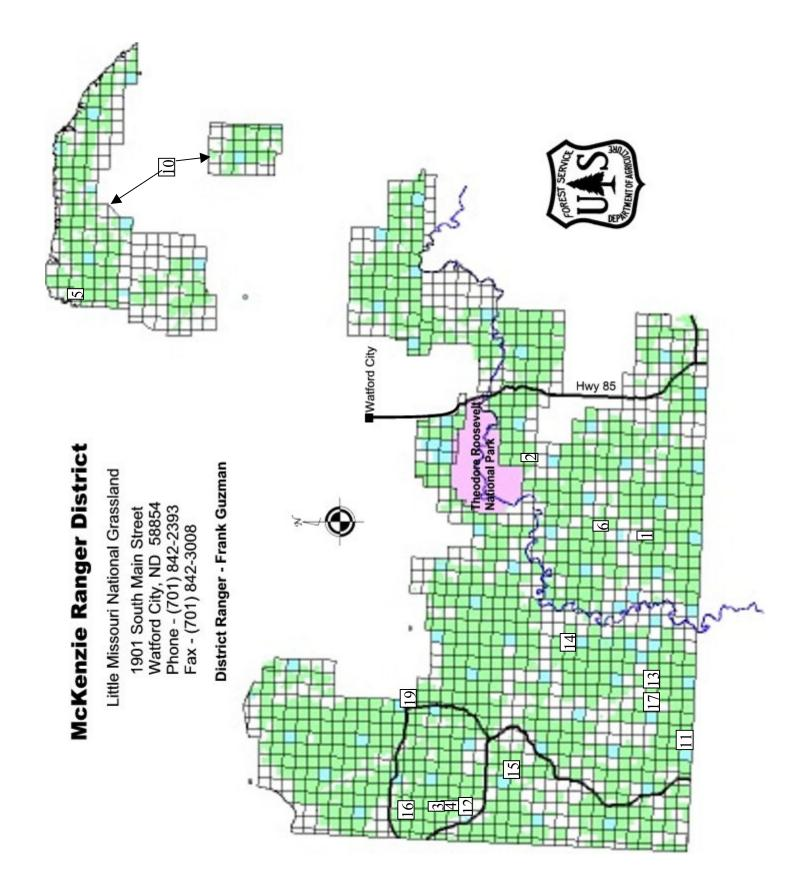
Off-Highway Vehicle Travel (OHV)

Remember: Please keep your wheeled, motorized vehicles on existing roads and trails. Don't drive where roads/trails are posted as "closed".

Sheyenne Ranger District Project Table

MAP NO.	PROJECT NAME	Email address for Contact or Team Leader	Other Information
1	Richland County Drain #10 Management	crufsvold@fs.fed.us	Information
			Gathering
District Wide	2002 Vegetative Manipulation	jkouns@fs.fed.us	COMPLETED
District Wide	Allotment Management Plans	bbraun@fs.fed.us	ON HOLD
2	1240 Road	crufsvold@fs.fed.us	Public Involvement
3	Hankinson Hills Recreation Project	crufsvold@fs.fed.us	Project Initiation
4	Hoofda Hotel Outfitter and Guide Permit	crufsvold@fs.fed.us	Project Initiation
District	Transportation Plan	crufsvold@fs.fed.us	Public Involvement
Wide			
6	West I Riparian Fence	bbraun@fs.fed.us	Public Involvement/ Analysis





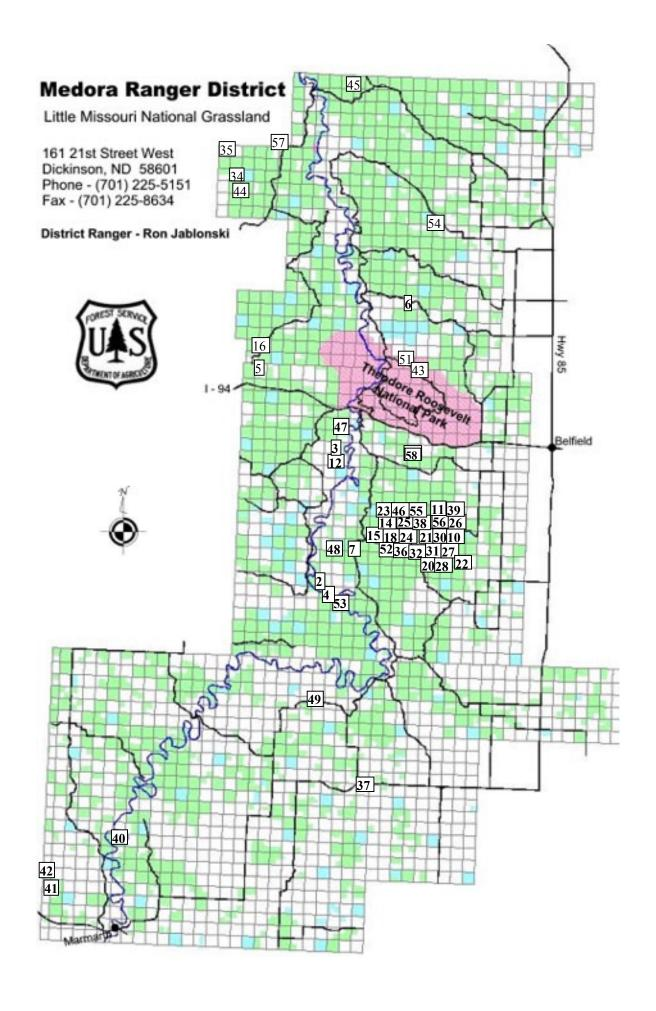
McKenzie Ranger District Project Table

MAP NO.	PROJECT NAME	Email address for Contact or Team Leader	Other Information
1	Abandoned Stock Water Dam Reclamation	ksullivan@fs.fed.us	
2	Corral Creek Trail Bridge	mgiese@fs.fed.us	
3	Nance Petroleum Seismic	enordseven@fs.fed.us	COMPLETED
4	Nance Petroleum 13-30 Oil Well Pad and Access Road	mgiese@fs.fed.us	
5	Tobacco Garden Lewis & Clark Overlook	gfoli@fs.fed.us	
6	Little Knife Outfitters O&G Permit	tturck@fs.fed.us	
10	NE McKenzie Range Project (formerly Pasture 12,13,&14 AMP Updates)	lknotts@fs.fed.us	
11	Fencing Pasture 5-5	kbrunelle@fs.fed.us	COMPLETED
12	Fencing Woody Draw and Fence Relocation Pasture 2-5	kbrunelle@fs.fed.us	
13	Pasture 6 Water Tank Relocation	kbrunelle@fs.fed.us	
14	Griffon 8-32 Oil Well Pad and Access Road	enordseven@fs.fed.us	
15	Headington Oil Seismic Permit	enordsven@fs.fed.us	
16	Nance Petroleum11-1 Oil Well Pad and Access Road	mgiese@fs.fed.us	COMPLETED
17	Two Track Relocation	kbrunelle@fs.fed.us	PROJECT DROPPED
18	Haying Permits	kbrunelle@fs.fed.us	
19	Sather Lake Campground Renovation	gfoli@f.fed.us	
20	Abandoned Livestock Dam Reclamation	ksullivan@fs.fed.us	

Check out NEPA and NFMA on the World Wide Web!

Here is a list of a few of the many sites out there...

USDA Forest Service (FS)	http://www.fs.fed.us/forum/nepa/welcome.htm
Environmental Protection Agency (EPA)	http://www.epa.gov/
President's Council on Environmental Quality	http://ceq.eh.doe.gov/
USDI Bureau of Land Management (BLM)	http://www.blm.gov/
USDI Fish and Wildlife Service (FWS)	http://www.fws.gov/
Federal Energy Regulatory Commission	http://www.fedworld.gov/ferc/ferc.html
USDI National Park Service (NPS)	http://www.nps.gov/index.htm
Government Printing Office (GPO online)	http://www.access.gpo.gov/index.html




Medora Ranger District Project Table

MAP NO.	PROJECT NAME	Email address for Contact or Team Leader	Other Information
2	Upton 2-23, Well Pad and Access Road	msexton@fs.fed.us	ON HOLD
3	Amerada Hess MHMU 32H, Well Pad and Access Road	rswalling@fs.fed.us	ON HOLD
4	Upton 13-1 Well Pad and Access Road	cenderud@fs.fed.us	
5	Summit Resources Seismic	rswalling@fs.fed.us	COMPLETED
6	Bear Paw Energy Gas Pipeline to Compressor Station	mthornton@fs.fed.us	
7	Upton 3-13 Oil Well Pad and access Road	cenderud@fs.fed.us	
10	Bear Paw Energy Gas Pipeline to Westport 21-9	mthornton@fs.fed.us	
11	West Plains Electric Coop Electric Line	mthornton@fs.fed.us	
12	Billings County Road Reconstruction	mthornton@fs.fed.us	
14	Upton 12-3 Well Pad and Access Road	cenderud@fs.fed.us	DROPPED
15	Upton 4-3 Well Pad and Access Road	cenderud@fs.fed.us	DROPPED
16	Billings and Golden Valley County – W. River Road (FH #12) Corridor Study	mthornton@fs.fed.us	
18	Upton 7-3 Well Pad and Access Road	cenderud@fs.fed.us	DROPPED
20	Belco Energy Corp Federal 4-21H Well Pad & Access Road	rswalling@fs.fed.us	ON HOLD
21	Westport 14-33, Well Pad and Access Road	rswalling@fs.fed.us	
22	Whiting 1-21H Oil Well Pad and Access Road	cenderud@fs.fed.us	
23	Upton 4-2 Oil Well Pad and Access Road	cenderud@fs.fed.us	
24	Upton 2A-11 Oil Well Pad and Access Road	cenderud@fs.fed.us	
25	Upton 12-2 Oil Well Pad and Access Road	cenderud@fs.fed.us	
26	Westport 24-29, Well Pad and Access road	rswalling@fs.fed.us	
27	Whiting 1`-24H Oil Well Pad and Access Road	cenderud@fs.fed.us	
28	Whiting 1-30H Oil Well Pad and Access Road	cenderud@fs.fed.us	
30	Whiting Petroleum Corp. 1-8H Oil Well Pad and Access Road	cenderud@fs.fed.us	
31	Whiting Petroleum Corp. 1-17H Oil Well Pad and Access Road	cenderud@fs.fed.us	COMPLETED
32	Whiting Petroleum Corp. 1-18H Oil Well Pad and Access Road	cenderud@fs.fed.us	COMPLETED
34	Equity Oil Company 32-4 Oil Well Pad and Access Road	rswalling@fs.fed.us	
36	Upton 1A-11H Oil Well Pad (4 wells) and Access Road	cenderud@fs.fed.us	
37	Consolidated Telephone Line Replacement	mthornton@fs.fed.us	

Medora Ranger District Project Table Continued

MAP NO.	PROJECT NAME	Email address for Contact or Team Leader	Other Information
38	West Plains Electric Coop Electric Line	mthornton@fs.fed.us	
39	West Plains Electric Coop Electric Line	mthornton@fs.fed.us	
40	Slope County Road Reconstruction	mthornton@fs.fed.us	
41	Slope Electric Coop Electric Line to Continental Bucklin 14-20H well	mthornton@fs.fed.us	
42	Slope Electric Coop Electric Line to Continental Mosquito14-17H well	mthornton@fs.fed.us	
43	West Plains Electric Coop Electric Line	mthornton@fs.fed.us	ON HOLD
45	West Plains Electric Coop Electric Line	mthornton@fs.fed.us	ON HOLD
46	Upton 10-2 Oil Well Pad (4 wells) and Access Road	cenderud@fs.fed.us	
47	Theodore Roosevelt Medora Foundation O&G Permit	tturck@fs.fed.us	
48	Upton 1-23H Oil Well Pad (4 wells) and Access Road	cenderud@fs.fed.us	
49	Logging Camp Ranch O&G Permit	tturck@fs.fed.us	
51	Slawson 6-1 Oil Well Pad and Access Road	cenderud@fs.fed.us	
52	Upton 2-23 Oil Well Pad (4 wells) and Access Road	cenderud@fs.fed.us	
53	Upton 2-23 Oil Well Pad (4 wells) and Access Road	cenderud@fs.fed.us	
54	Westport Tree Top 31-3 Oil Well Pad and Access Road	rswalling@fs.fed.us	
56	West Plains Electric Coop Electric Line	mthornton@fs.fed.us	ON HOLD
	Noxious Weed Control (District Wide)	dewilliams@fs.fed.us	





If you are receiving more than one copy of the NEPA Quarterly Schedule, have an address correction, or wish to have your name removed from our mail list, please call us at (701) 250-4443 or write to Grassland Planning, 240 West Century Avenue, Bismarck, ND 58503.

Receipt of the NEPA Quarterly Schedule indicates you are on our mailing list. Under the Freedom of Information Act (FOIA), unless there is clearly an unwarranted invasion of personal privacy, the Forest Service will release names and addresses on the mailing list.

Visit us on the World Wide Web at http://www.fs.fed.us. Visitors can find news, regulations, interest articles, and a variety of National Grassland and National Forest news and information. From the national home page you can navigate to the home page of your favorite National Grassland and/or National Forest. You can visit the Dakota Prairie Grasslands homepage at http://www.fs.fed.us/r1/dakotaprairie/index.html.



Forest Service employees can be reached via the Internet. If you would like to send your comments or questions directly to Team Leaders or Project Contacts in this schedule, use the first letter of the first name and then the last name, all in lower case with no space. Following the name add @fs.fed.us. A completed address would look like this:

sbear@fs.fed.us

Tread Lightly!



The United States Department of Agriculture (USDA) prohibits discrimination in its programs on the basis of race, color, national origin, sex, religion, age, disability, political beliefs, and marital or familial status. Persons with disabilities who require alternative means of communication (Braille, large print, audiotape, etc.) should contact the USDA Office of Communication at (202) 720-2791 (voice) or (800) 855-1234 (TDD). To file a complaint, please write the Secretary of Agriculture, U. S. Department of Agriculture, Washington, D.C., 20250 or call (800) 245-6340 (voice) or (800) 855-1234 (TDD). USDA is an equal opportunity employer.

USDA Forest Service Dakota Prairie Grasslands 240 West Century Avenue Bismarck, ND 58503

Official Business
Penalty for Private Use \$300

Pre-Sorted Standard U.S. Postage Paid Permit No. 151 Great Falls MT