

1958 aerial photography of 3 Island and Levey Park area.



Photo 1. Left Bank, 3 Island area, 1958 oblique.



Photo 2. Left Bank, 3 Island area, 1958 oblique.



Photo 3. Left Bank, 3 Island area, 1958 oblique.



3 ISLAND AND LEVEY PARK AREA

- ICE HARBOR

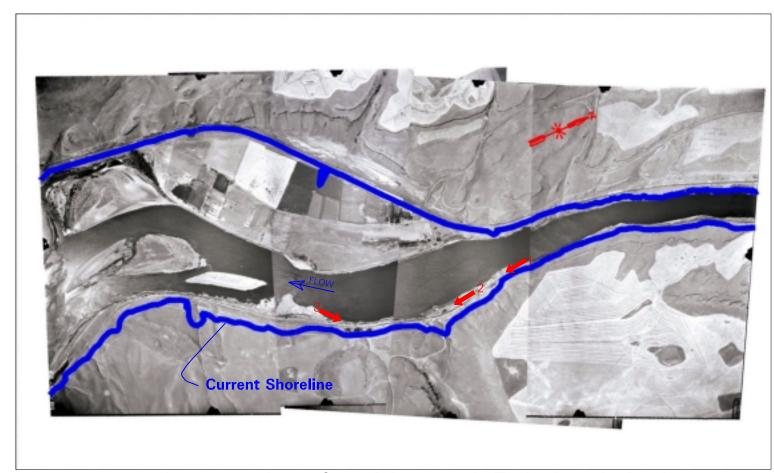
LOWER SNAKE RIVER Juvenile Salmon Migration Feasibility Study

Figure 1.

LOWER — MONUMENTAL ' DAM

3 ISLAND & LEVEY PARK AREA

NOTES:



1958 aerial photography of 19 Mile and Fish Hook Park area.



Photo 1. Left Bank, 19 Mile area, 1958 oblique.



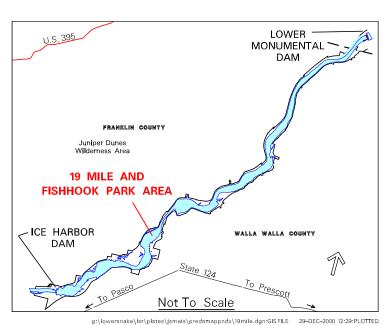
Photo 2. Left Bank, 19 Mile area, 1958 oblique.



1991 aerial photography of 19 Mile and Fish Hook Park area.



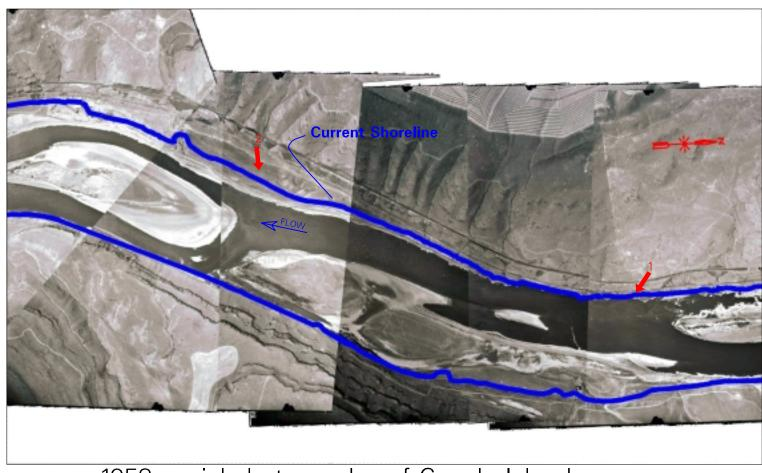
Photo 3. Left Bank, 19 Mile area, 1958 oblique.



LOWER SNAKE RIVER Juvenile Salmon Migration Feasibility Study

Figure 2. 19 MILE & FISH HOOK PARK AREA

#### NOTES:



1958 aerial photography of Couch Island area.



Photo 1. Left Bank, Couch Island area, 1958 oblique.




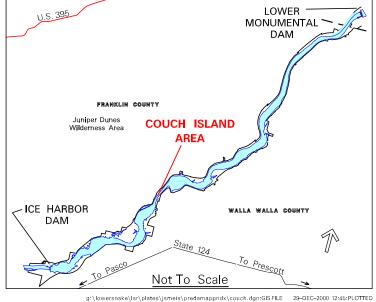


Photo 2. Left Bank, Couch Island area, 1958 oblique.



1991 aerial photography of Couch Island area.

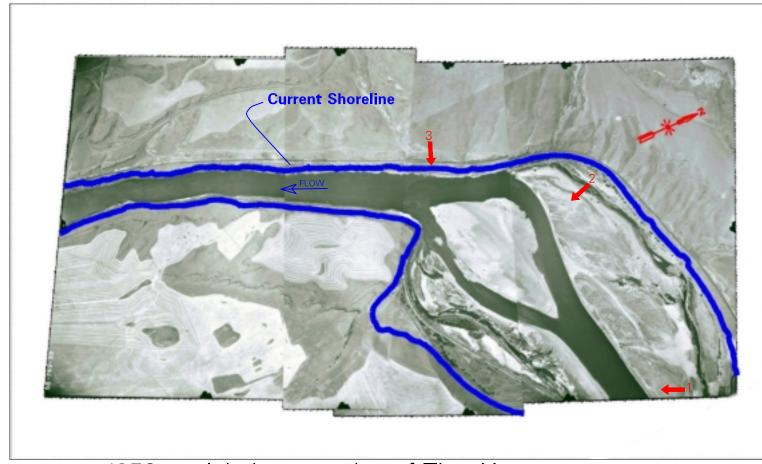




LOWER SNAKE RIVER Juvenile Salmon Migration Feasibility Study

Figure 3.
COUCH
ISLAND AREA

#### NOTES:



1958 aerial photography of The Narrows area.



Photo 1. Left Bank, The Narrows area, 1958 oblique.



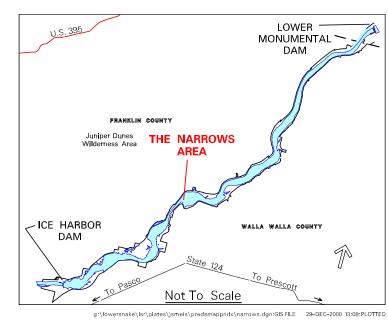
Photo 2. Left Bank, The Narrows area, 1958 oblique.



1991 aerial photography of The Narrows area.



Photo 3. Left Bank, The Narrows area, 1958 oblique.

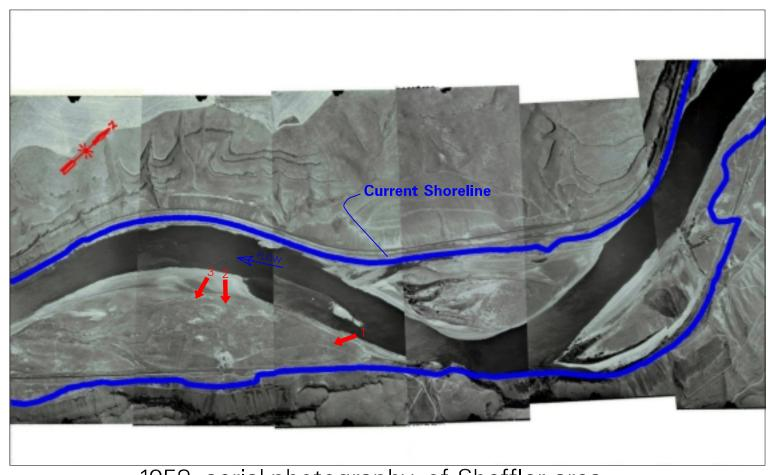


GEOGRAPHIC
INFORMATION
SYSTEMS
Corp. of Englover
Walle Walle Date Letter

LOWER SNAKE RIVER Juvenile Salmon Migration Feasibility Study

THE NARROWS AREA

#### NOTES:



1958 aerial photography of Sheffler area.




Photo 1. Left Bank, Sheffler area, 1958 oblique.

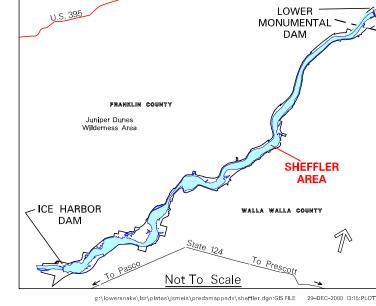


Photo 2. Left Bank, Sheffler area, 1958 oblique.



Photo 3. Left Bank, Sheffler area, 1958 oblique.






GEOGRAPHIC
INFORMATION
SYSTEMS
Copp of Engineere
Wello Wello Detribt

LOWER SNAKE RIVER Juvenile Salmon Migration Feasibility Study

Figure 5.
SHEFFLER
AREA

## NOTES:



1958 aerial photography of Windust Park area.



Photo 1. Left Bank, Windust Park area, 1958 oblique.



Photo 2. Left Bank, Windust Park area, 1958 oblique.




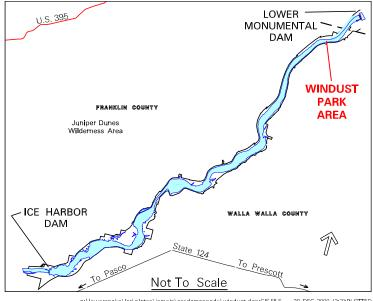
#### NOTES:

Numbered arrows on 1958 aerial photograph mosaic represents approximate location and direction of oblique photography. Number represents numbered oblique image.



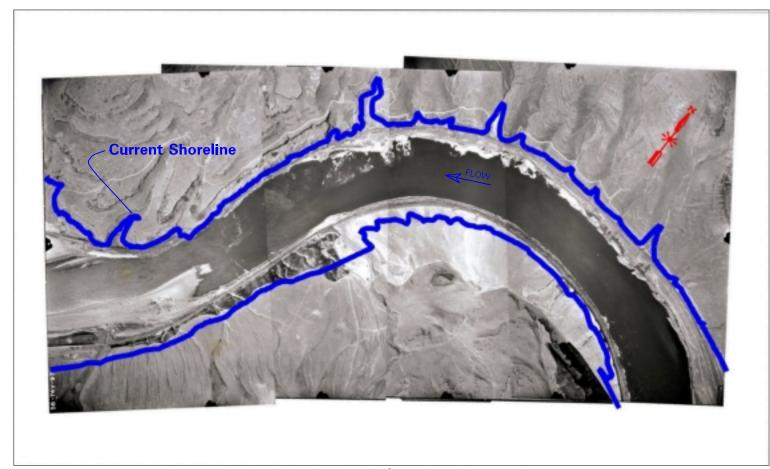
1991 aerial photography of Windust Park area.







LOWER SNAKE RIVER Juvenile Salmon Migration Feasibility Study


Figure 6. WINDUST PARK AREA

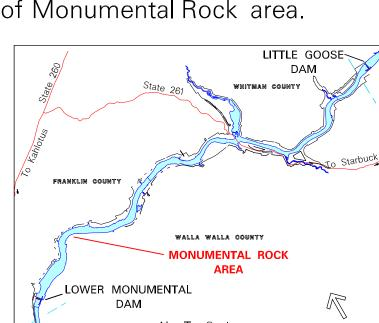


1958 aerial photography of Monumental Rock area.









1992 aerial photography of Monumental Rock area.





 Numbered arrows on 1958 aerial photograph mosaic represents approximate location and direction of oblique photography. Number represents numbered oblique image.

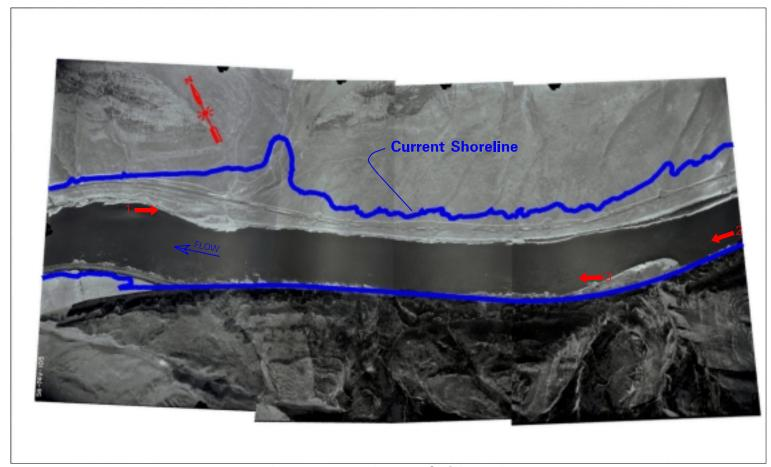


LOWER SNAKE RIVER Juvenile Salmon Migration Feasibility Study

Figure 7.

MONUMENTAL

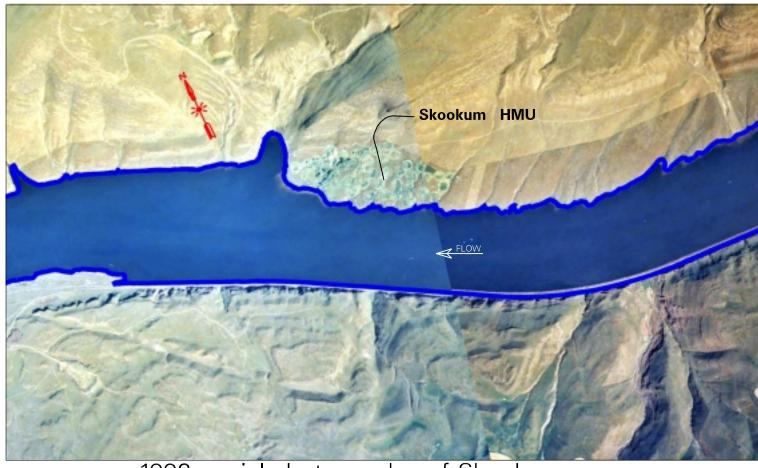
ROCK AREA



1958 aerial photography of Skookum area.



Photo 2. Left Bank, Skookum area, 1958 oblique.



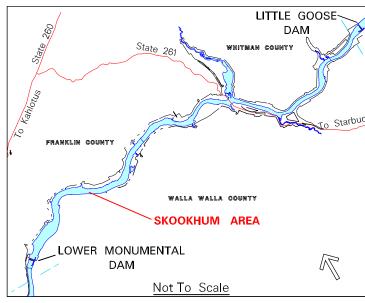
1992 aerial photography of Skookum area.



Photo 1. Right Bank, Skookum area, 1958 oblique.



Photo 3. Left Bank, Skookum area, 1958 oblique.





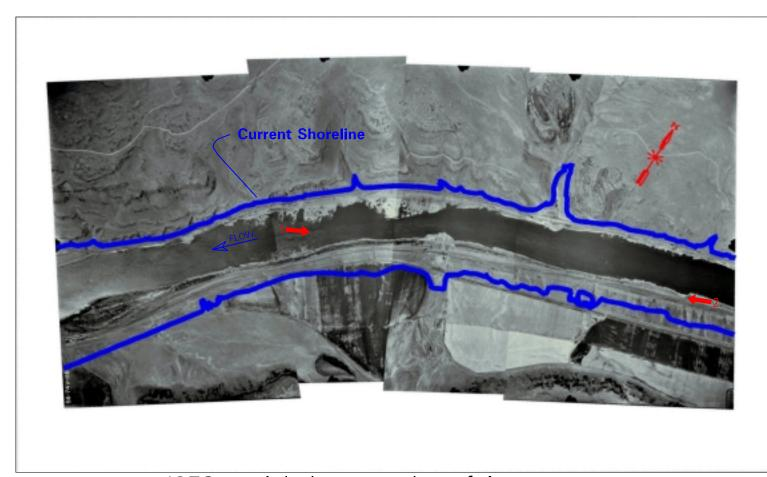
LOWER SNAKE RIVER Juvenile Salmon Migration Feasibility Study

Figure 8.

SKOOKUM

AREA

## NOTES:




1958 aerial photography of Ayer area.

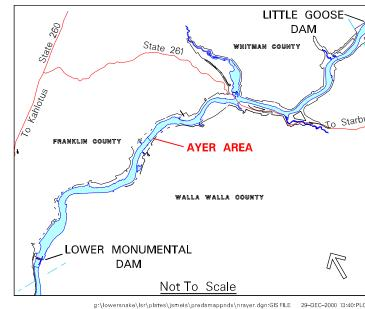


Photo 1. Right Bank, Ayer area, 1958 oblique.



Photo 2. Left Bank, Ayer area, 1958 oblique.







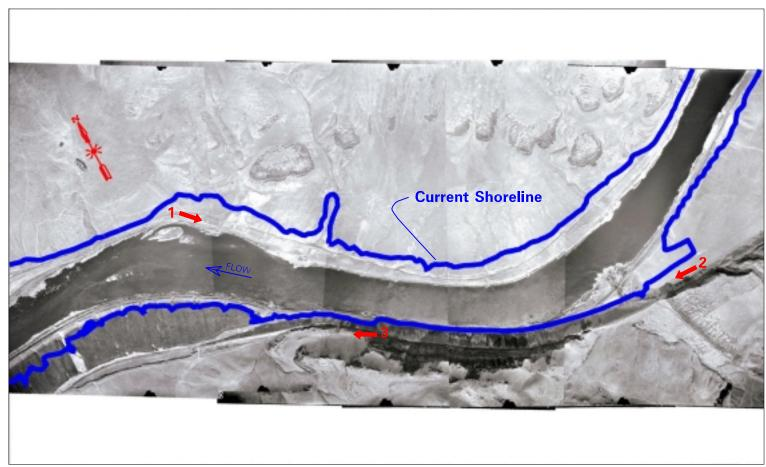
LOWER SNAKE RIVER Juvenile Salmon Migration Feasibility Study

Figure 9.

AYER

AREA

## NOTES:



1958 aerial photography of 55 MIle area.





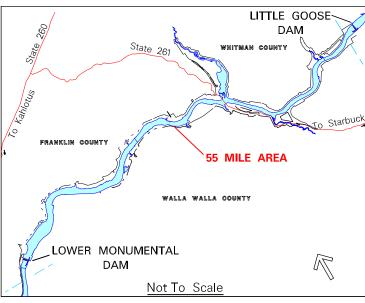
1992 aerial photography of 55 Mile area.



Photo 2. Left Bank, 55 Mile area, 1958 oblique.



Photo 3. Left Bank, 55 Mlle area, 1958 oblique.





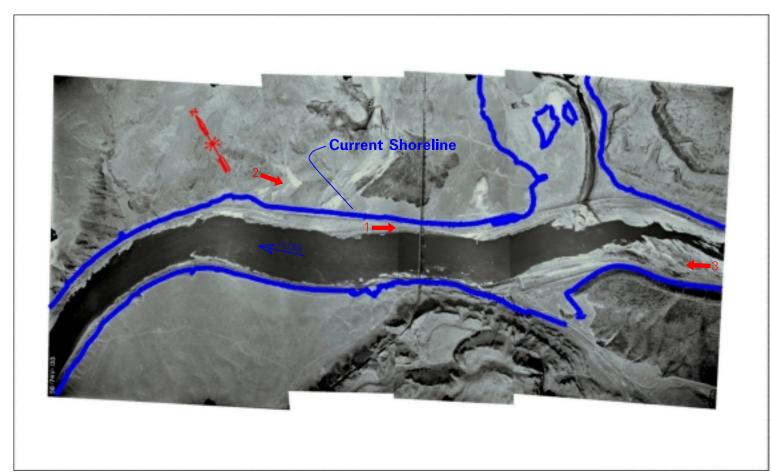
LOWER SNAKE RIVER Juvenile Salmon Migration Feasibility Study

Figure 10.
55 MILE
AREA

## NOTES:

Numbered arrows on 1958 aerial photograph mosaic represents approximate location and direction of oblique photography. Number represents numbered oblique image.

Photo 1. Right Bank, 55 Mile area, 1958 oblique.




1958 aerial photography of Lyon's Ferry area.



Photo 1. Right Bank, Lyon's Ferry area, 1958 oblique.



Photo 2. Right Bank, Lyon's Ferry area, 1958 oblique.



State 267

WINTMAN COUNTY

LYON'S FERRY

AREA

WALLA WALLA COUNTY

LOWER MONUMENTAL

DAM

Not To Scale

3. Left Bank, Lyon's Ferry area, 1958 oblique.



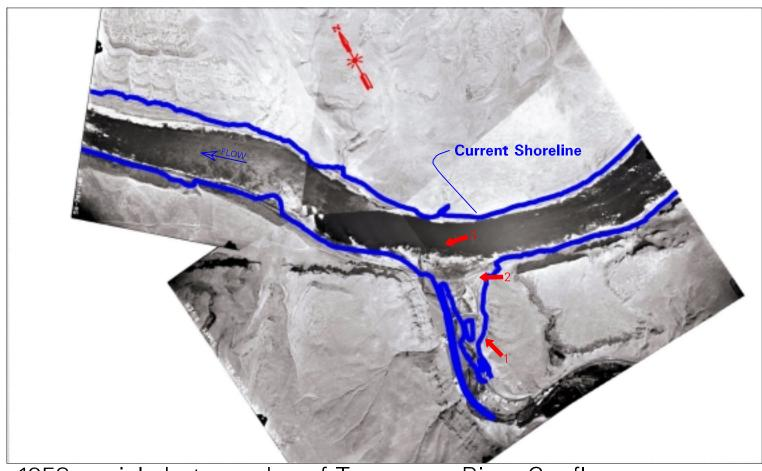
LOWER SNAKE RIVER Juvenile Salmon Migration Feasibility Study

Figure 11.

LYON'S
FERRY AREA

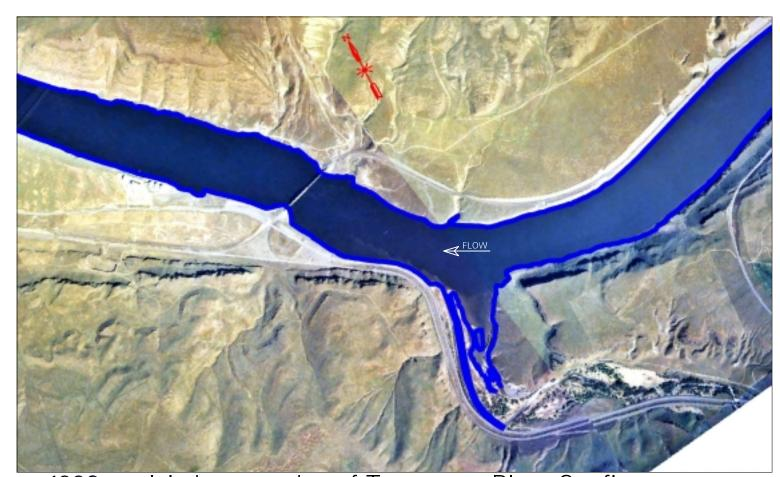
LITTLE GOOSE

## NOTES:



1958 aerial photography of Tucannon River Confluence area.





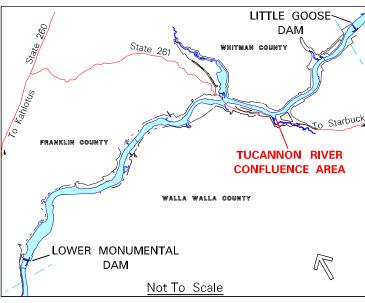
1992 aerial photography of Tucannon River Confluence area.



Photo 2. Left Bank, Tucannon River area, 1958 oblique.



Photo 3. Left Bank, Tucannon River area, 1958 oblique.





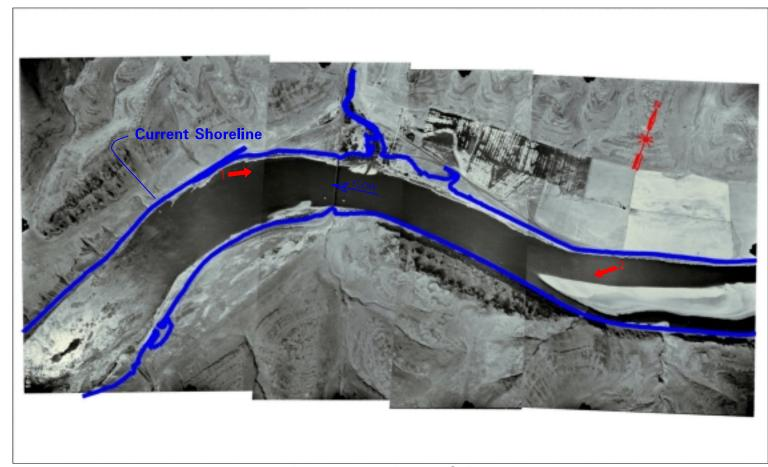
LOWER SNAKE RIVER Juvenile Salmon Migration Feasibility Study

Figure 12. TUCANNON RIVER CONFLUENCE AREA

## NOTES:

Numbered arrows on 1958 aerial photograph mosaic represents approximate location and direction of oblique photography. Number represents numbered oblique image.

Photo 1. Left Bank, Tucannon River area, 1958 oblique.




1958 aerial photography of Riparia area.

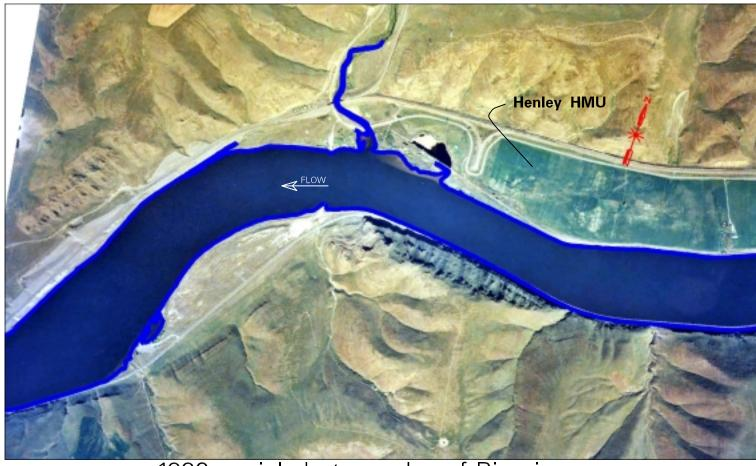


Photo 1. Right Bank, Riparia area, 1958 oblique.

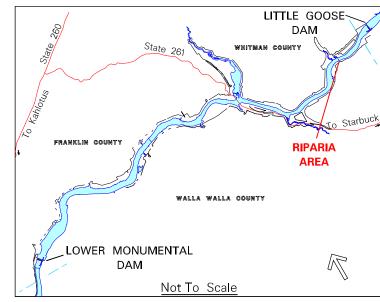


Photo 2. Left Bank, Riparia area, 1958 oblique.





1992 aerial photography of Riparia area.

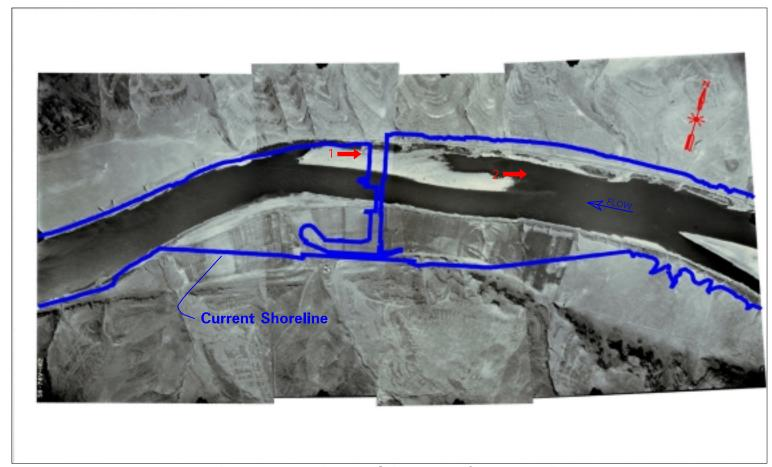




LOWER SNAKE RIVER Juvenile Salmon Migration Feasibility Study

Figure 13.
RIPARIA
AREA

## NOTES:



1958 aerial photography of Little Goose Dam area.




Photo 1. Right Bank, Little Goose Dam area, 1958 oblique.

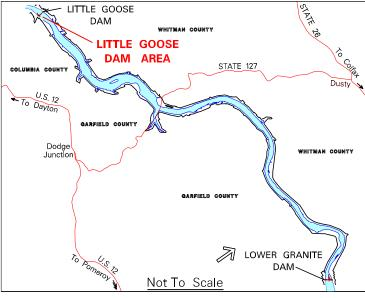


Photo 2. Right Bank, Little Goose Dam area, 1958 oblique.



1992 aerial photography of Little Goose Dam area.







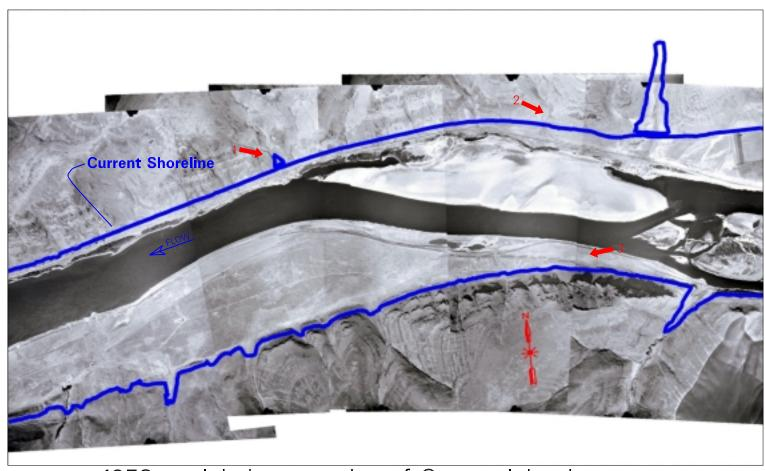
LOWER SNAKE RIVER Juvenile Salmon Migration Feasibility Study

Figure 14.

LITTLE GOOSE

DAM AREA

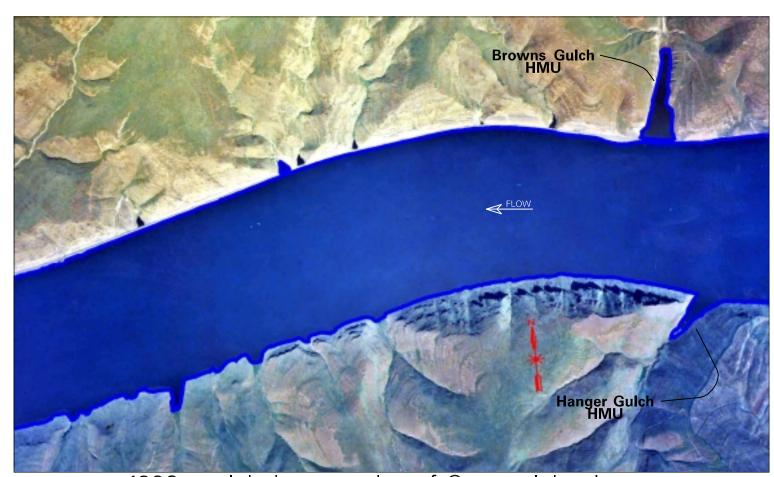
## NOTES:



1958 aerial photography of Goose Island area.



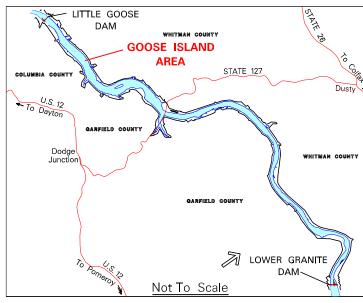
Photo 2. Right Bank, Goose Island area, 1958 oblique.



1992 aerial photography of Goose Island area.



Photo 3. Left Bank, Goose Island area, 1958 oblique.



g:\lowersnake\lsr\plates\jsmeis\predamappndx\gooseisl.dgn:GISFILE 03-JAN-2001 08:34:PLC



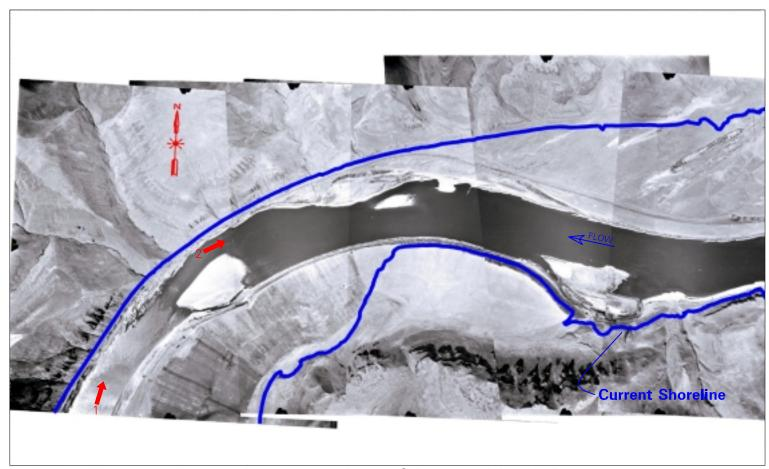
LOWER SNAKE RIVER Juvenile Salmon Migration Feasibility Study

Figure 15.
GOOSE
ISLAND AREA



Photo 1. Right Bank, Goose Island area, 1958 oblique.

#### NOTES:



1958 aerial photography of New York Bar area.




Photo 1. Right Bank, New York Bar area, 1958 oblique.

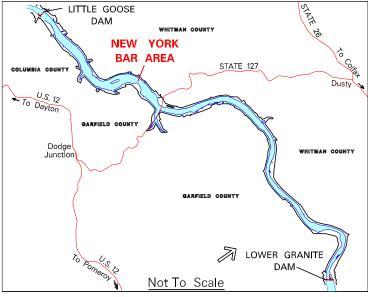


Photo 2. Right Bank, New York Bar area, 1958 oblique.




1992 aerial photography of New York Bar area.





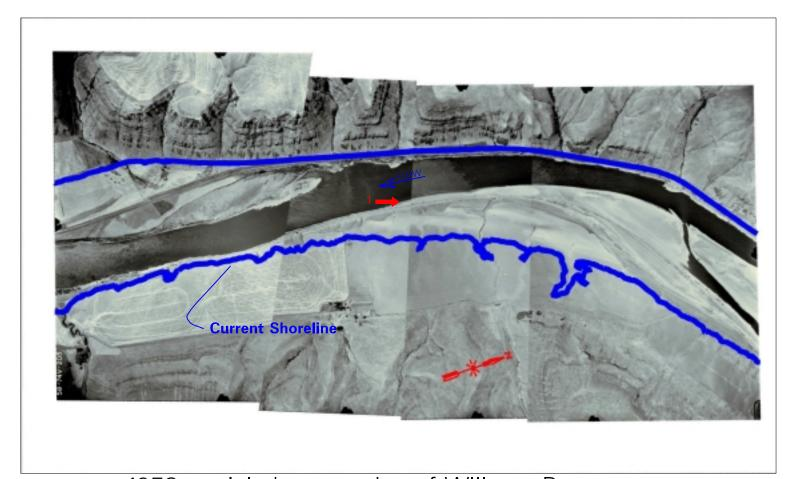
::\lowersnake\lsr\plates\jsmeis\predamappndx\nwyork.dgn:GIS FILE 03-JAN-2001 08:48:PLOTTI



LOWER SNAKE RIVER Juvenile Salmon Migration Feasibility Study

NEW YORK BAR AREA

#### NOTES:



1958 aerial photography of Willow Bar area.




# Photo 1. Right Bank, Willow Bar area, 1958 oblique.

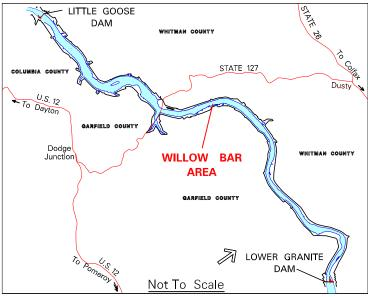
## NOTES:

Numbered arrows on 1958 aerial photograph mosaic represents approximate location and direction of oblique photography. Number represents numbered oblique image.



1992 aerial photography of Willow Bar area.

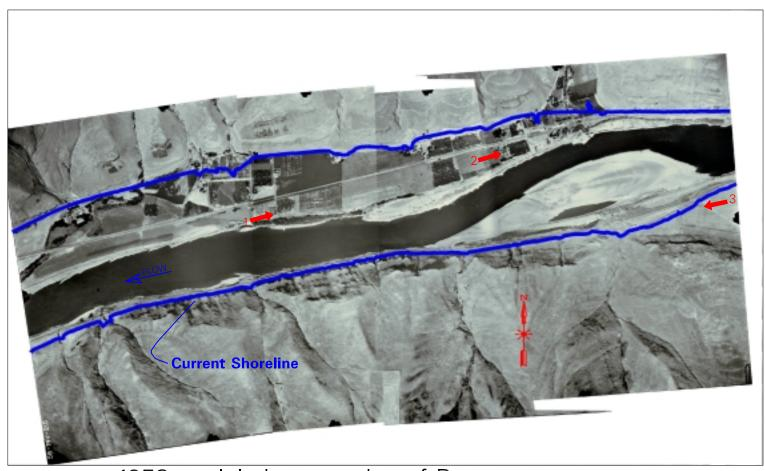






LOWER SNAKE RIVER Juvenile Salmon Migration Feasibility Study

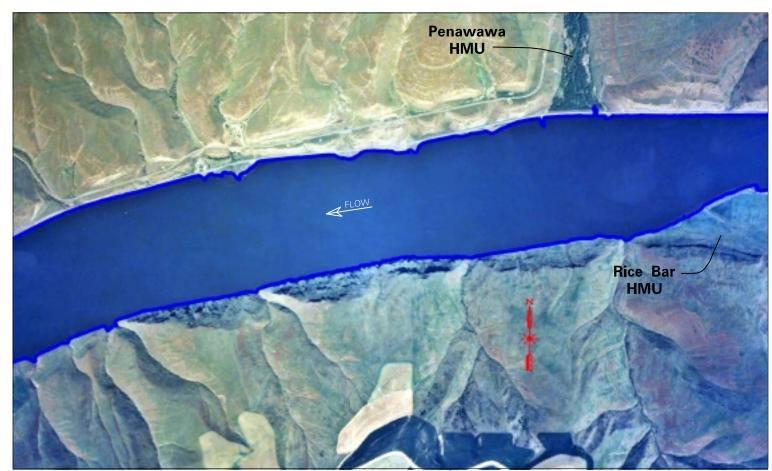
Figure 17. WILLOW BAR AREA



1958 aerial photography of Penawawa area.



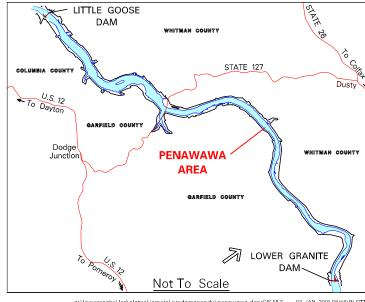
Photo 2. Right Bank, Penawawa area, 1958 oblique.



1992 aerial photography of Penawawa area.



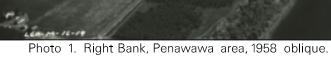
Photo 3. Right Bank, Penawawa area, 1958 oblique.



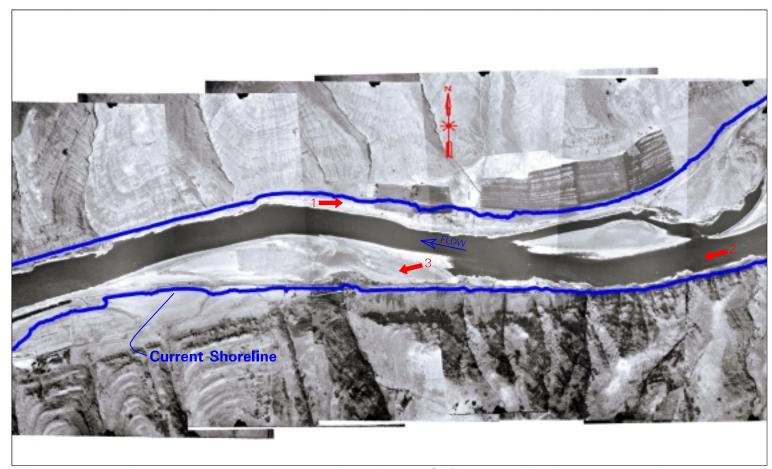


LOWER SNAKE RIVER Juvenile Salmon Migration Feasibility Study

Figure 18.
PENAWAWA
AREA



#### NOTES:



1958 aerial photography of Shultz Bar area.



Photo 1. Right Bank, Shultz Bar area, 1958 oblique.



Photo 2. Left Bank, Shultz Bar area, 1958 oblique.



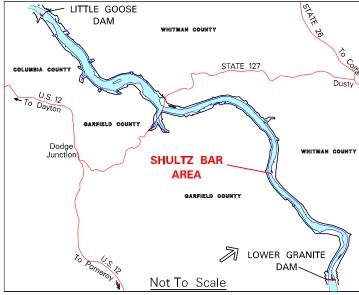


Photo 3. Left Bank, Shultz Bar area, 1958 oblique.





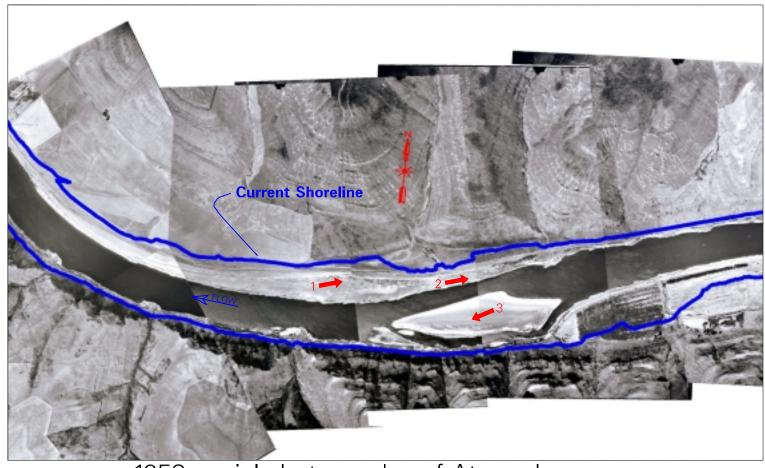




LOWER SNAKE RIVER Juvenile Salmon Migration Feasibility Study

Figure 19.
SHULTZ
BAR AREA

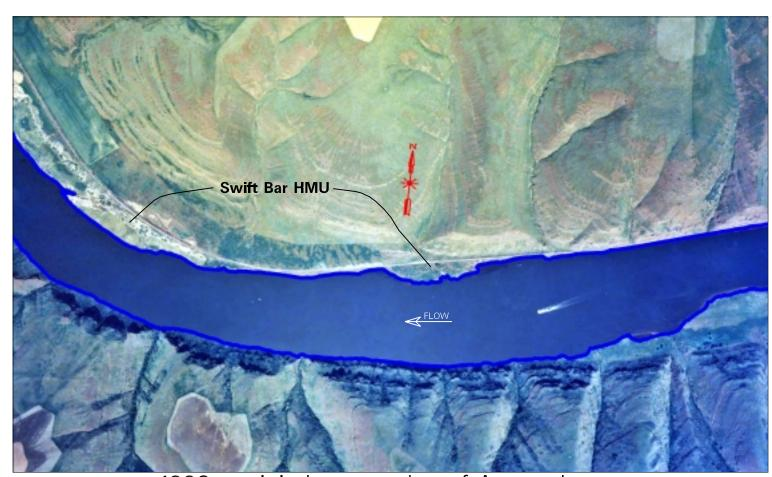
## NOTES:



1958 aerial photography of Atwood area.



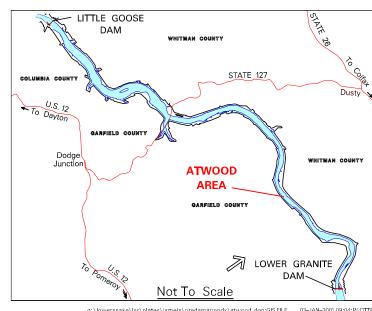
Photo 2. Right Bank, Atwood area, 1958 oblique.



1992 aerial photography of Atwood area.



Photo 3. Left Bank, Atwood area, 1958 oblique.



Towershare Its (histes fishers by each mapping fatwood agriculture and the second

## GEOGRAPHIC INFORMATION SYSTEMS Corp. of Engineers Welle District

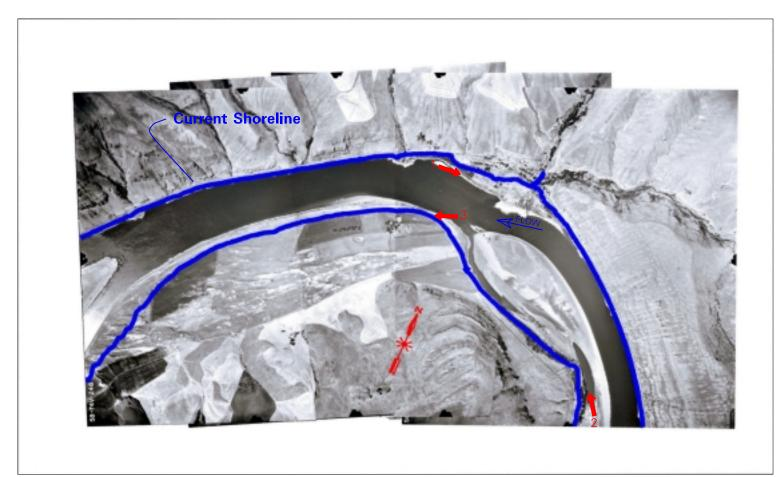
LOWER SNAKE RIVER Juvenile Salmon Migration Feasibility Study

Figure 20.
ATWOOD
AREA



Numbered arrows on 1958 aerial photograph mosaic represents approximate location and direction of oblique photography. Number represents numbered oblique image.

Photo 1. Right Bank, Atwood area, 1958 oblique.



1958 aerial photography of Almota area.



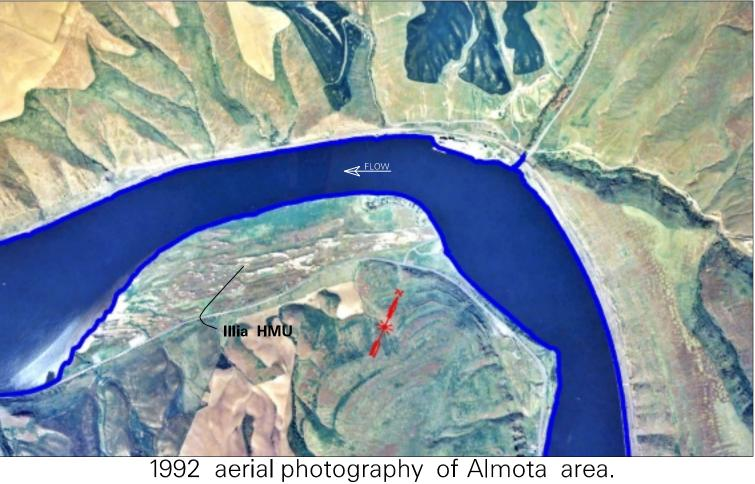
Photo 1. Right Bank, Almota area, 1958 oblique.



Photo 2. Left Bank, Almota area, 1958 oblique.



Photo 3. Left Bank, Almota area, 1958 oblique.



LITTLE GOOSE





**AREA** Nower Granite

STATE 127



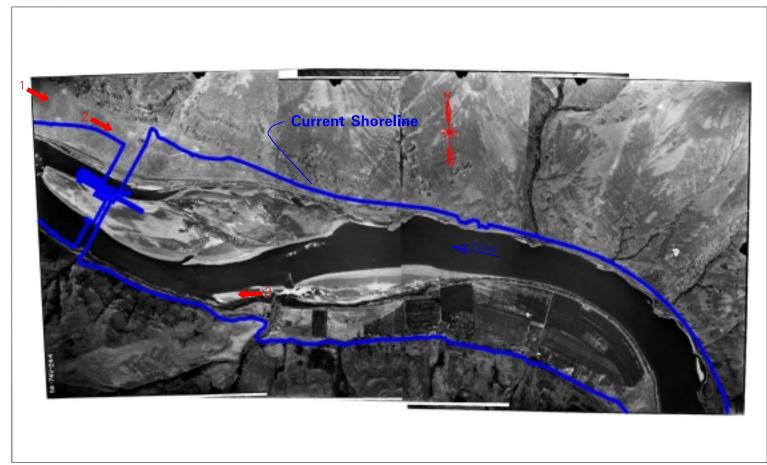
LOWER SNAKE RIVER Juvenile Salmon Migration Feasibility Study

Figure 21.

ALMOTA

AREA

## NOTES:



1958 aerial photography of Lower Granite Dam area.



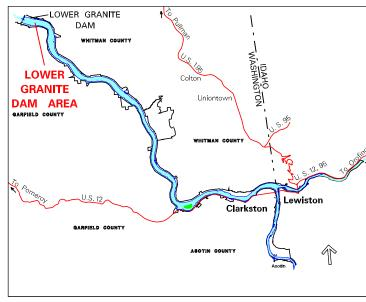
Photo 2. Right Bank, Lower Granite Dam area, 1958 oblique.



1992 aerial photography of Lower Granite Dam area.



Photo 3. Left Bank, Lower Granite Dam area, 1958 oblique.



g:\lowersnake\lsr\plates\jsmeis\predamappndx\lladam.dgn:GISFILE 02-JAN-200114:03:

## GEOGRAPHIC INFORMATION SYSTEMS Corp. of Engloses Well Well District

LOWER SNAKE RIVER Juvenile Salmon Migration Feasibility Study

Figure 22.

LOWER GRANITE

DAM AREA



Photo 1. Right Bank, Lower Granite Dam area, 1958 oblique.

#### NOTES: