FINAL San Andres National Wildlife Refuge Comprehensive Conservation Plan

Las Cruces, New Mexico

Prepared For:

United States Fish and Wildlife Service Region 2 500 Gold S.W. Albuquerque, New Mexico 87103

Prepared By:

Research Management Consultants, Inc. 1746 Cole Blvd. Suite 300 Golden, Colorado 80401

September 25, 1998

COMPREHENSIVE CONSERVATION PLAN APPROVAL

for the San Andres NWR, Las Cruces, NM 1998

The attached Comprehensive Conservation Plan for the San Andres NWR was prepared for the Service by Research Management Consultants, Inc. (RMCI), Golden, Colorado, under the supervision of Regional and Refuge staff. Maps have been developed by and in cooperation with the U.S. Department of the Army, White Sands Missile Range. The contents and format are found to be in compliance with Service policy on the preparation of Comprehensive Conservation Plans, and is hereby submitted for approval.

Submitted by:

7								
İ	h	om	as	P.	Baca,	M.P.A.,	Senior	Natural

Resource Planner

Approved by:

Maara Weisenberger, Aging Refuge Manager

San Andres NWR

9-22-98 Date

pncurrence by:

Renne Lohoefener, Geographic ARD

Concurrence by:

Nancy Kaufman

Regional Director, Region 2 U.S. Fish and Wildlife Service

Table of Contents

VISIO	NC		4				
Execu	ıtive Sı	ımmary	6				
1.0	INTRODUCTION: AREA OF ECOLOGICAL CONCERN AND REGIONAL						
	SET	ΓΙΝG	8				
	1.1	Refuge and Area of Ecological Concern Challenges and Opportunities	9				
2.0	PLANNING PERSPECTIVES AND CONSIDERATIONS						
	2.1	National Wildlife Refuge System	10				
	2.2	The Service & Ecosystem Management	10				
	2.3	Planning Perspectives	11				
	2.4	The Issues	11				
	2.5	The Need for Action					
	2.6	Expected Planning Outcomes	13				
	2.7	Public Involvement	14				
3.0	ARE	AREA OF ECOLOGICAL CONCERN AND REFUGE RESOURCE DESCRIPTION					
			15				
	3.1 Biological Resources						
		3.1.1 Vegetation	15				
		3.1.2 Wildlife					
		3.1.3 Baseline inventories					
	3.2	Climate	17				
	3.3	Geology	17				
	3.4	Soils	18				
	3.5	Water Management	18				
	3.6.	Cultural and Historic Resources Features	18				
	3.7	Socio-economic Features	18				
	3.8	Land Status	19				
	3.9	Refuge Staffing and Facilities	19				
4.0	LEG	AL, POLICY, AND ADMINISTRATIVE GUIDELINES, AND OTHER SPEC	CIAL				
		ISIDERATIONS					
	4.1	Legal Mandates					
	4.2	Agency-Wide Policy Directions					
	4.3	Refuge Purpose Statements	30				
5.0	SAN	I ANDRES NWR MANAGEMENT PROGRAM	3				
2.0	5.1	Biological Diversity, Wildlife, and Habitat Enhancement	3				
	5.2	Cultural Resources					
	5.3	Public Use, Wildlife Interpretation and Education					
	5.4	Interagency Coordination and Relationships					
	J.7	TITE THE PROPERTY OF THE PROPE					

	5.5	Improvement of Starting and Funding	. 30
6.0	REFE	RENCES	. 38
7.0	LIST	OF PREPARERS	. 40
Appen	dices		
• •	A.	Birds of San Andres NWR	
	В.	Mammals of San Andres NWR	
	C.	Listed Flora of San Andres NWR	
	D.	Listed Fauna of San Andres NWR	
	E.	Maps	
	F.	Refuge Operating Needs (RONS)	
	G.	Proposed Staffing Chart	
Enviro	nments	al Assessment	EA-1

VISION

The San Andres National Wildlife Refuge (SANWR), is located in the southern third of the San Andres Mountains in south central New Mexico, and lies within the northern most extension of the Chihuahuan Desert. This mountain range is one of the largest contiguous, relatively undisturbed Chihuahuan Desert land masses in the United States. The precipitous east escarpment of the range rises above the basin floor about 5,000 feet to an elevation of 8,900 feet above sea level. The land has virtually reverted to its pre-grazing vegetation stands due to the absence of grazing by domestic stock since 1952.

Since the Refuge's establishment in 1941, primary emphasis in resource management has been focused on restoring a remnant population of desert bighorn sheep (*Ovis canadensis mexicana*), a State-listed endangered species in New Mexico. However, desert bighorn sheep populations within the San Andres Mountains have recently decreased to near extinction due primarily to scabies mite infestation and further complicated by drought conditions, predation, and very poor reproduction. While the Refuge most likely will continue to play a role in the recovery and/or reestablishment of healthy populations of this species, the Refuge intends to continue broadening its focus to include all Refuge resources. With a better understanding of natural biodiversity, ecosystem approaches to wildlife and habitat management will continue to become a higher priority for the Refuge. Baseline inventories of various taxonomic groups of flora and fauna will continue to serve the Refuge well to improve understandings of natural regimes of succession, recruitment, and predator/prey relationships on the Refuge and surrounding lands.

Although there is no public use on the Refuge due to the jurisdictional control of the White Sands Missile Range (WSMR), the Service understands that it is especially important that the Refuge maintain contact with the general public through exhibits in high profile areas of the community (e.g., malls, banks, etc.) and educational presentations to schools, civic clubs, and other groups. The future of the Refuge may include the development and eventual construction of an interagency/international visitor center on Interstate 10 near the New Mexico State University. At times there are more than 30,000 vehicles/day that pass by Las Cruces on I-10. This type of exposure would greatly enhance the knowledge of the general public to the existence, mission, and goals of the Service, as well as the San Andres National Wildlife Refuge. The facility could also be equipped with enough office space for biologists from Mexico, who would be working on borderland projects in cooperation with U.S. biologists. Because land ownership pertaining to the Refuge is complex, the Service will have many challenges and opportunities to continue existing partnerships and establish new ones.

There is much to be learned concerning the San Andres Mountain Range and the plant and wildlife resources within it. The Refuge has been and will continue to be an important factor in the overall

effort to protect those unique resources. Because there is restricted access and the lands remain relatively undisturbed, the future will continue to provide the Refuge with opportunities to serve as a natural laboratory in support of research on southwestern flora and fauna, Chihuahuan Desert ecosystems, hydrological status, fire effects (prescribed and natural), and historical/cultural sites. These understandings will provide the Refuge and the Service with the tools necessary to make informed natural resource management decisions in support of the Refuge's purposes and the mission of the National Wildlife Refuge System.

Executive Summary

The Comprehensive Conservation Plan (CCP) for the San Andres NWR will serve as a management tool to be used by the Refuge staff and its partners in the preservation and restoration of the refuge's and the surrounding ecosystem's natural resources. In that regard, the plan will guide management decisions over the next ten to twenty years and set forth strategies for achieving Refuge goals and objectives within that time frame.

The results of the planning process are perhaps best summarized by the following major Refuge goals that are supported by a series of objectives and specific implementation strategies. Those goals include:

- GOAL I: To protect and enhance wildlife, plant and habitat resources within the San Andres Mountains Ecosystem including strategies that benefit native flora and fauna, the status of desert bighorn sheep, neotropical migratory birds and other species of concern.
- GOAL II: To protect and preserve archeological resources and historical sites.
- GOAL III: To increase public understanding and awareness of the San Andres National Wildlife Refuge and the San Andres Mountains Ecosystem through effective wildlife education and interpretation initiatives.
- GOAL IV: To strengthen interagency and jurisdictional relationships in order to coordinate efforts with respect to Refuge and surrounding area issues, resulting in decisions benefitting plant, wildlife, and habitat resources on the Refuge and the San Andres Mountains Ecosystem.
- GOAL V: To have effective staffing and funding that will result in long-lasting protection, maintenance, and enhancement to wildlife and habitat resources on the Refuge. Effective staffing and funding levels should lead to the achievement of the Refuge Purposes and the Mission of the National Wildlife Refuge System.

In order to achieve these goals the following objectives have been established:

- Enhancing refuge baseline biological data collection;
- Establishing and protecting an augmentable scabies free desert bighorn population;
- Reducing and eliminating non-native plant and animal species:

- Implementing cost effective fire management strategies for habitat protection and enhancement;
- Continuing cultural resource inventory and monitoring efforts;
- Continuing effective educational outreach;
- Improving coordination efforts with other agencies and stakeholders; and,
- Improving use of internal budgetary reporting mechanisms to achieve effecting staffing and facilities levels.

In order to accomplish the above objectives, the San Andres NWR CCP establishes the following strategies:

- Continue herpetofauna surveys;
- Continue to mist net and band neotropical migratory birds;
- Conduct point count surveys of neotropical migratory birds;
- Conduct small mammals surveys to improve baseline data;
- Conduct annual mule deer and mountain lion surveys to determine population trends and effects on bighorn sheep habitat;
- Continue cooperative efforts with WSMR regarding Land Condition Trend Analysis program transects;
- Gather air quality data from air quality stations on the refuge;
- Participate with New Mexico Department of Game and Fish in efforts to transplant and track radio collared sentinel rams;
- Conduct and promote research on scabies mite in the San Andres Mountains;
- Determine effects of ungulate encroachment and consider establishment of special depredation hunts;
- Reduce salt cedar refuge-wide by at least 20% using various methods of extraction:
- Develop prescribe burn proposals for portions of Bennett Mountain, Black
 Brushy Mountain and San Andres Mountain approximately 5,000 acres);
- Monitor and evaluate effects of burning strategies;
- Engage in public outreach to foster better understandings of refuge fire management efforts;
- Conduct Global Positioning System (GPS) survey of known archeological and historic sites;
- Construct shelters for historical sites in jeopardy from natural degradation;
- Participate in cooperative effort with state and federal agencies to establish an off site visitor center that would emphasize refuge resources and those of other jurisdictions;
- Construct an information kiosk and associated interpretive information at the San Augustine Pass parking area;
- Improve interagency coordinating efforts; and,
- Secure needed staffing, funding, and facilities to assist in the implementation efforts to achieve plan goals and objectives.

1.0 INTRODUCTION: AREA OF ECOLOGICAL CONCERN AND REGIONAL SETTING

San Andres National Wildlife Refuge (SANWR) was established in 1941 by Executive Order 8646 for the "...conservation and development of natural wildlife resources". The Refuge is located approximately 30 miles northeast of Las Cruces, New Mexico, in Dona Ana County, and encompasses 57,215 acres of the southern portion of the San Andres mountain range. For purposes of this plan, the entire San Andres Mountain Range will be considered the "area of ecological concern." The San Andres mountain range is about 80 miles long, forming an arc six to 12 miles wide that concaves to the east. The mountain range is bordered by the Jornada del Muerto plains to the west and the Tularosa Basin to the east.

Primary emphasis since establishment has been the restoration and management of desert bighorn sheep (Ovis canadensis mexicana), currently a state-listed endangered species in New Mexico. The Refuge in 1970 had an estimated population of 200 desert bighorn sheep. Recent population counts indicated that the sheep populations have been nearly decimated due to scabies infestation, predation, drought conditions, and poor reproduction factors. One of the overriding questions the Refuge must face in the context of this planning effort is determining the Refuge's role as suitable bighorn sheep habitat if supplementation occurs. ²

The Refuge is surrounded by federal lands belonging to the White Sand Missile Range, (WSMR), which encompasses the Refuge in entirety; the Agricultural Research Service-Jornada Experimental Range (JER) has research rights on approximately 40% of the western half of the Refuge; and the National Aeronautical and Space Administration-White Sands Test Facility (NASA) borders the southwestern corner of the Refuge.

The Refuge serves primarily as a buffer for the WSMR, as no actual missile impacts occur within Refuge boundaries according to the current Memorandum of Agreement (MOA). During special training missions, such as the annual Roving Sands, low-level military aircraft flights do occur over the Refuge, but this has not been a widespread problem. The Refuge is not open to the public due to security restrictions established for the military defense weapons testing that is conducted on WSMR. This also affects access for Refuge staff, especially on the eastern side of the mountains.

¹An "Area of Ecological Concern" can be defined as: An essentially complete ecosystem (or set of interrelated ecosystems) of which one part can not be discussed without considering the remainder" [Malheur National Wildlife Refuge Master Plan and environmental Assessment, 1985, pg.7].

Reintroduction of desert bighorn sheep into the Refuge would entail a cooperative effort with the New Mexico Department of Game and Fish and WSMR. The remnant bighorn sheep population at San Andres NWR is part of a state wide distribution of approximately 210 free-ranging sheep including populations in the Hatchet, Peloncillo, and Alamo Hueco Mountains. The San Andres herd is considered unique in that it represents the last indigenous herd in the state. Existing genetic analysis and other biological research is being considered as managers map out the future of this species and whether there is a place for them at San Andres. At some point, managers and biologists will have to decide whether there is enough research to move forward with population augmentation, or whether additional study is necessary.

The JER retains certain research rights over almost half of the Refuge. This land was transferred from the JER to the U.S. Fish and Wildlife Service for the establishment of the Refuge. Due to the type of terrain available and the potential for conflicts between desert bighorn sheep and domestic stock, the JER has not conducted any livestock research on the Refuge. The Refuge does not have boundary fences, which is a detriment to conducting grazing research on-Refuge and/or near its boundaries.

1.1 Refuge and Area of Ecological Concern Challenges and Opportunities

Challenges (not in order of priority)

- 1. Acquisition of additional staffing needed to accomplish goals;
- 2. Baseline research for floral and fauna species inventories;
- 3. Protecting and enhancing desert bighorn sheep habitat;
- 4. Reestablishment of viable populations of desert bighorn sheep;
- 5. Effective non-native species control;
- 6. Preservation and protection of cultural resources.
- 7. Increasing public awareness and understanding; and
- 8. Facilities maintenance:

Opportunities

- Develop an off site visitor center in cooperation with other involved agencies;
- Pursue an agreement with WSMR that would allow WSMR to relinquish control of the current property in-holdings within SANWR to SANWR in the event of the cessation of WSMR or curtailment of WSMR jurisdiction over the in-holdings;
- The Service in cooperation with the New Mexico Department of Game and Fish (NMGF), develop an effective strategy to control the exotic species such as Oryx (Oryx gazella) on the Refuge;
- The Service in cooperation with the JER, develop policies that will protect and preserve the native habitat on the Refuge; and
- The Refuge, in cooperation with New Mexico Department of Game and Fish (NMGF), develop an effective strategy for the reestablishment and protection of viable populations of State endangered desert bighorn sheep on refuge lands.

2.0 PLANNING PERSPECTIVES AND CONSIDERATIONS

2.1 National Wildlife Refuge System

The Service is the principal agency responsible for conserving, protecting, and enhancing fish and wildlife and their habitats. The Service manages a diverse network of more than 500 National Wildlife Refuges, a System which encompasses 92 million acres of lands and waters. National Wildlife Refuges are established for specific purposes and provide habitat for thousands of species of birds, mammals, fish, herptofauna, and invertebrates. Other refuges within the immediate area include the Bosque del Apache NWR approximately 100 miles to the north and the Bitter Lake NWR approximately 140 miles to the east.

2.2 The Service & Ecosystem Management

The Service has defined 52 ecosystems within the United States based primarily upon watershed designations. The Upper and Middle Rio Grande Ecosystem (Ecosystem) contains biomes endemic to the desert southwest. The Refuge and the surrounding San Andres Mountains Area of Ecological Concern is a major component of this larger defined Ecosystem.

Based upon a broad set of issues present throughout the entire defined Ecosystem, the Service has developed a management goal and a broad set of sub-goals for those ecosystems. The following is a list reflecting the Service's established the Ecosystem goal and sub-goals:

GOAL -- To protect, restore, and maintain viable levels of biotic diversity within the Upper/Middle Rio Grande Ecosystem.

SUB-GOALS --

- To recover Federal and State-listed threatened and endangered species and their habitats, and ensure that species not currently listed are managed to avoid future need to list them under the Endangered Species Act;
- 2) To maintain migratory bird populations at healthy levels;
- To reverse declining trends in quality and quantity of riparian/wetland habitats; restore, maintain, and enhance the species composition, aerial extent, and spatial distribution of riparian/wetland habitats;
- To protect, restore, and maintain native fish and aquatic communities, and to promote sport fisheries management where native fish and other aquatic organisms are not adversely affected;
- 5) To protect, maintain, and restore upland terrestrial communities at the landscape level;

- 6) To interpret the link between healthy, stable ecosystems and human/community health; and
- 7) To protect and enhance water quality and quantities for aquatic, wetland, and riparian habitat.

2.3 Planning Perspectives

This planning effort will integrate three perspectives so that the management direction over the next 10 years will produce holistic management approaches for the Refuge lands and to the degree cooperative ventures permit, the San Andres Mountains Ecosystem.

The three management planning perspectives are as follows:

- (1) A broad natural resource protection and conservation perspective for the Upper and Middle Rio Grande Ecosystem that relates the Service's overall commitment to protecting and restoring biome and ecosystem functions, structure, and species composition while still providing for sustainable socioeconomic use;
- (2) A more narrow yet regional perspective for San Andres Mountains Area of Ecological Concern issues; (i.e., endangered species and biological diversity, non-native species management, water and air quality, inter-jurisdictional cooperation, etc.); and
- (3) A focused perspective for the Refuge's habitat and wildlife management activities, cooperative efforts with partners, compatibility of other uses, water rights, research and monitoring, archeological and historical resources, and improving public appreciation of refuge resources.

An understanding of these three perspectives and the relationship between them leads to the formulation of an integral set of refuge goals, objectives, and management actions/strategies for the next 5 to 10 years.

2.4 The Issues

Goals and objectives have been designed to address the Refuge's problems and opportunities inclusive of the following list of the general issues that confront the San Andres NWR programs.

Issue 1. Biological Diversity, Wildlife, and Habitat Management;

- Habitat management and enhancement
- Fire management
- Scientific Data Collection / Data sharing
- Water Rights and Management of Riparian Areas
- Bighorn Sheep population enhancement and protection
- Air quality monitoring

Problems remain with respect to the survivability of healthy populations of the state endangered desert bighorn sheep. The refuge, in coordination with the NMDGF, must develop objectives and strategies that address both the short and long-term survivability of this species. With careful management, the natural diversity of the Refuge biological resources can be enhanced while providing improved habitat for this and other species of concern.

For the long-term however, the foundation of effective habitat management for a diversity of species is an understanding of the species and their interrelationships within the Area of Ecological Concern. The tools suggested for effective habitat management include prescribed burning and management of non-native species. Prescribed burning and control of non-native flora and fauna can be used to enhance the habitat and protect and promote natural diversity.

Extensive baseline scientific data collection needs to be continued on the refuge and surrounding lands. The Refuge will need to continue cooperative research efforts with the Department of the Army by providing support for programs such as the Land Condition Trends Analysis (LCTA) project. A continuation of field data collection using transects and arrays to gather information will be essential to a better understanding. Also at issue is the future of the Refuge's air quality. Air quality is now an important concern because of declining air quality in the El Paso-Juarez metroplex, only 50 miles south of the refuge. Continued monitoring will be vital using a newly established air monitoring station.

Issue 2. Public Use, Recreation, and Wildlife Interpretation & Education;

- Public Awareness
- Educational Outreach

Because the Refuge is closed to the public, public awareness and educational outreach must be centered off the Refuge. The Refuge headquarters has insufficient room and facilities to allow for visitor and educational activities. An off-Refuge visitor and education center, possibly created in cooperation with other local agencies and jurisdictions, would be a logical and efficient way to educate and increase awareness of the public about the San Andres Mountains ecosystem and the U. S. Fish and Wildlife Service.

Issue 3. Interagency and Jurisdictional Relationships;

- Land Acquisition
- Memorandums of Understanding (MOU)

Because of the complex nature of boundaries, and land ownership issues on and around the Refuge, close cooperation with other agencies and jurisdictions is essential. White Sands Missile Range (WSMR) currently has jurisdiction over parcels of land (in-holdings) within the Refuge. Cooperative agreements could be used to allow these in-holdings to eventually fall under the jurisdiction of the Refuge in the event that the WSMR ceased operations or relinquished jurisdiction.

NMGFD considers recovery of a viable healthy population of desert bighorn sheep on the San Andres NWR is considered a necessity for the recovery of the desert bighorn sheep in New Mexico. Strengthening cooperative relationships with NMGFD, WSMR, and other cooperating agencies for the recovery of the desert bighorn sheep is essential.

Issue 4. Cultural Resources Preservation;

Because the Refuge is closed to the public, the protection and preservation of cultural resources is simplified. However, information on the nature and location of the cultural resources for monitoring purposes is limited and needs to be updated and improved. Consideration should be given to constructing protective shelters for some historical sites that are threatened by the elements.

Issue 5. Staffing / Facilities/ and Funding;

Current staffing is inadequate to accomplish the goals of the Refuge. There are only two permanent staff, and the demands on staff time and resources means that some goals and tasks can not be accomplished. The office facilities at the Refuge headquarters are barely adequate for the current staff. Additional staffing would necessitate the expansion of office facilities to accommodate additional personnel.

2.5 The Need for Action

The Service's Refuge Manual states that the purpose of comprehensive conservation planning is to "provide long range guidance for the management of national wildlife refuges." [4 RM 1.1, Planning] Planning provides a road map to facilitate the kind of coordination that is necessary to enhance the efficiency of implementing management actions designed to benefit the San Andres NWR, and the San Andres Mountains Ecosystem. The Service's approach will be to offer management goals, objectives, strategies/management actions that are consistent with ecologically desirable outcomes for the entire San Andres Mountains Ecosystem.

2.6 Expected Planning Outcomes

The following objectives were designed to be consistent with the Service Manual's comprehensive conservation planning objectives. The planning effort should bring about the following outcomes:

- Ensure that legal mandates and national direction are incorporated in the management of the San Andres NWR;
- Ascertain the capability of the Refuge to further Service and Refuge System goals, objectives, and long-range plans and to provide a means of evaluating accomplishments;
- Provide a systematic process for making and documenting Refuge decisions;

- Establishment of broad management strategies that are to the degree possible, consistent with the ecosystem perspective for the area, and should guide the refuge management programs and activities consistent with an ecosystem perspective;
- Provide continuity in the management of the Refuge;
- Provide a practical basis for budgeting requests to implement management programs leading to the achievement of Refuge objectives; and
- Provide an optimum level of public acceptance and/or support for the management strategies adopted through effective involvement in the planning process.

2.7 Public Involvement

In an ongoing effort to involve the local community and officials in the CCP process, the Service and Research Management Consultants Inc.(RMCI) have prepared and distributed a fact sheet in August 1997. The fact sheet describes the CCP process and defined the comment period. The fact sheet was mailed on August 25, 1997 and the Public comment period ended October 8, 1997. Two information repositories have been established and are maintained with information relevant to the Refuge for public review. The repositories are located at the Thomas Branigan Library in Las Cruces New Mexico and the Alamogordo Public Library in Alamogordo, New Mexico. RMCI also continually updates the mailing list based on responses from interested parties. Public meetings will be provided based on public response to the CCP process.

A draft CCP and Environmental Assessment (EA) were released July 1, 1998. The Service published a formal notice in the Federal Register requesting comments and advice from the public.³ Comments were received, considered, and to the degree possible, they have been incorporated into this document.

³ Federal Register, Vol 63, No. 126, p 35939, Notice of Intent to Issue 2 Draft Comprehensive Conservation Plans and Associated Environmental Assessments for 2 National Wildlife Refuges in the Southwest Region. This notice pertained to the release of the San Andres NWR and Bitter Lake NWR CCP/EA draft documents.

3.0 AREA OF ECOLOGICAL CONCERN AND REFUGE RESOURCE DESCRIPTION

The San Andres NWR is located approximately 30 miles northeast of Las Cruces, New Mexico, in Dona Ana County and encompasses 57,215 acres of the southern portion of the San Andres Mountains. The San Andres Area of Ecological Concern is approximately 80 miles long and runs north-south. The mountain range forms an arc six to 12 miles wide that concaves to the east. The western slopes of the mountain range are steep but are relatively gentle compared to the precipitous cliffs and benches that form the eastern side.

Elevation on the Refuge ranges from 4,200 to 8,239 feet above median sea level (MSL). Major east-west canyons delineate five mountain sub-units within the Refuge, which are known (from south to north) as: Bennett, Black Brushy, San Andres, Oñate, and Block mountains.

3.1 Biological Resources

3.1.1 Vegetation

Five general plant communities are found on the San Andres NWR. These include desert shrub, desert riparian, grass-shrub, mountain shrub, and piñon juniper. Merriam's Life Zones represented on the Refuge include both the upper (above 7,000 feet) and lower (below 6,500 feet) Sonoran of the Chihuahuan Desert. Exposed areas are characterized by grass shrub communities dominated by such plants as needle and thread grass (*Stipa comata*), gramma grass (*Botueloua* spp.), mountain mahogany (*Cercocarpus montanus*), prickly pear cactus (*Opuntia* Spp.), agave (*Agave* spp.), yucca (*Yucca* spp.), and ocotillo (*Fouquieria splendens*). Higher elevation slopes are dominated by stands of piñon pine (*Pinus edulis*) and juniper (*Juniperus monosperma*). Riparian vegetation occurs around springs and in major drainages, and includes apache plume (*Fallugia paradoxa*) and desert willow (*Chilopsis linearis*).

3.1.2 Wildlife

Although San Andres NWR was established primarily for the preservation and protection of the desert bighorn sheep (Ovis canadensis mexicana), the Refuge provides habitat for a wide variety of other wildlife. Thirty eight species of mammals have been documented on the Refuge, including desert bighorn sheep (Ovis canadensis mexicana), desert mule deer (Odocoileus hemionus crooki), mountain lion (Felis concolor), bobcat (Lynx rufus), coyote (Canis latrans), gray fox (Urocyon cinereoargenteus), desert cottontail (Sylvilagus audubonii), and a wide variety of rodents that are typical of western mountains and deserts. Recent bird surveys have indicated that 142 different bird species occur on the Refuge. Of those species 142 species, 60 are known to nest on the Refuge. Over 45 species of reptiles occur on the Refuge.

Desert bighorn sheep -- The restoration of the desert bighorn sheep (Ovis canadensis mexicana) population in the San Andres Mountains (SAM) is considered paramount to the recovery and delisting of desert bighorn sheep in New Mexico. It is hypothesized that this mountain range has

the potential to maintain the largest single herd of desert bighorn sheep in the state (NMDGF 1995). In 1976 the SAM desert bighorn population was the largest in New Mexico and numbered greater than 180. However, a large-scale die off, attributed primarily to the direct and/or indirect effects of a virulent scabies mite (*Psoroptes ovis*) infestation, reduced the population substantially. The effects of this infestation and efforts to treat bighorn have been reported in numerous publications (Lange et al. 1980, Sandoval 1980, Kinzer et al. 1983.).

Since 1980, the minimum population estimate has remained below 40 individuals. The population increased gradually during the early 1990's however, in 1995 the minimum population estimate declined to 25 and in 1996 the minimum population estimate declined sharply to 3 individuals. In 1997, the minimum population declined further to a single radio-collared ewe (SAE-067, 1989 cohort). Nine of 10 radio-collared bighorn sheep (90%) died during a 15-month period in 1996-97. Factors associated with this high mortality rate were predation by mountain lions, accidents, and continued scabies infestation. It is probable that a similar mortality rate also occurred on the uncollared portion of the population because no un-collared bighorn were seen in the 1996 or 1997 helicopter surveys. Other contributors to the overall population decline have been poor reproduction and an aging population. Furthermore, there was no recruitment into the sheep population during 1995 - 1997.

The desire to eradicate the scabies infestation in SAM desert bighorn has resulted in several capture and treatment operations since 1978. However, attempts to simultaneously treat all desert bighorn sheep on the SAM for scabies have been unsuccessful (Sandoval 1980). Although a substantial portion of the population has been treated during each capture attempt, the inability to kill all mite eggs with a single treatment and/or reinfestation due to contact with untreated bighorn has resulted in a continuously reinfected population.

Because of the multi-agency cooperation required to manage this herd, numerous unpublished reports have been produced by New Mexico Department of Game and Fish, San Andres National Wildlife Refuge (U. S. Fish and Wildlife Service), and White Sands Missile Range (U. S. Army). A review of the San Andres bighorn sheep issue was produced by the Wildlife Management Institute (WMI) with all members of the review team independent of the three principal agencies (Wildlife Management Institute 1992).

NMGFD receives funding annually from USFWS Division of Federal Aid for the purpose of implementing endangered species and other wildlife conservation programs. Over the past two decades Federal Aid resources have been used extensively toward desert bighorn sheep recovery. Also, the WSMR has taken on additional initiatives for habitat conservation and species management including recovery of the desert bighorn sheep.

3.1.3 Baseline inventories

The Refuge has continued extensive efforts to improve baseline data of biological resources. The Refuge has worked on its own transects and arrays using protocols prescribed in its Wildlife

Inventory Plan (December 1992; Appendix G), and Baseline Herpetofauna Survey Report (1997, Appendix H). Transects consist of line intercept and belt transect arrays. Density of cover analyses are also used. With limited staff, the refuge has been able to share information and play a role in WSMR's Land Conditions Trend Analysis project and the Tularosa Basin Ecosystems Paleoenvironmental Database efforts. While the former is a continuing biological resources monitoring program to compare before and after scenarios, the latter attempts an understanding of archeological, paleological and cultural resources of the entire Tularosa Basin.

3.2 Climate

The climate of the San Andres NWR and surrounding region is semi-arid. Annual precipitation averages 14.03 inches on the Refuge to approximately 11 inches in the Las Cruces area. The fall and spring are relatively dry with winter and late summer being the wet seasons. Although winter precipitation includes snowfall, snowpack rarely develops. Most of the precipitation occurs in July, August and September in the form of brief but intense thunderstorms. Temperatures range from subfreezing in the winter to well over 100 degrees Fahrenheit in the summer.

Table 1. 1995-1997 Precipitation on the San Andres NWR

Location	1995	1996	1997	Historical
	Total	Total	Total	Average
Goat	10.56 "	13.38 "	18.72 "	14.5748"
Mountain	(26.82 cm)	(33.99 cm)	(47.55 cm)	(37.0200 cm)
Little San Nicolas Camp	9.95 " (25.27 cm)	14.10 " (35.81 cm)	19.31 " (49.05 cm)	14.7977" (37.5862 cm)
Ash Canyon	12.50 "	12.98 "	18.50 "	13.7066"
	(31.75 cm)	(32.97 cm)	(46.99 cm)	(37.0225 cm)
Ropes	10.33 "	12.20 "	19.53 "	13.0530"
Springs	(26.24 cm)	(30.81 cm)	(49.60 cm)	(34.8148 cm)

3.3 Geology

The geologic structure of the San Andres Mountains is a tilted fault block, uplifted vertically 1-2 miles along the east bounding fault zone, with tilted sedimentary rock bed dipping 10-20 degrees westward into the Jornada del Muerto syncline. Mockingbird Gap, at the north end of the range is a broad pass in a down faulted anticlinal axis. San Augustine Peak, at the south, is in a coarse-grained less resistant phase of the Organ Mountains' mozonite batholith. The typical cross section profile of the San Andres Mountains north of the little Saint Nicholas Canyon reveals a

monocline characterized by a relatively gentle slope and a precipitous east facing escarpment overlooking the Tularosa basin. The east escarpment consists of a series of vertical limestone cliffs descending in a "stair-step" arrangement to the alluvial fans that are broken by a network of arroyos and outcrops of Precambrian granite and schist.

3.4 Soils

The soils in the San Andres Mountains are classed as the Rockland-Rough Broken Land soil association. This association is a complex of very shallow soils and exposures of bedrock. The rock formations include limestone, sandstone, basalt, and shale. The outcrops of limestone commonly occur as vertical or nearly vertical exposures and ledges, giving a "stair-step" appearance to the landscape of the of the east escarpment. A thin mantle of stoney, loamy soil occurs between the outcrops of bedrock on very steep slopes, below rock ledges, and in small, narrow valleys.

3.5 Water Management

Water sources within the San Andres NWR consist of either naturally occurring springs and seeps or man-made water catchment units. Forty three natural springs and seeps are located within or adjacent to the Refuge. Over 90 percent of these sources are located on the east facing Tularosa Basin drainage, the remainder are located on the western piedmont. In the past, 18 seeps or springs have been improved by homesteaders, Agricultural Research Service, or the Service. Bisecting the mountains are several east-west drainages or canyons, four of which have permanent water. These canyons with permanent springs (from south to north) are: Little San Nicholas, Ash, San Andres, and Mayberry.

3.6 Cultural and Historic Resources

The history of the San Andres Mountains is rich with legends of lost gold mines and outlaws. The area was occupied as early as 900 A.D. by ancestors of the North American Indians. Remnants of rock houses and mines throughout the range are evidence of heavy mining activity in the area during the late 1800's and early 1900's. The San Andres Mountains are reported to have been frequented by Black Jack Ketchem and Apache Chief Geronimo. Apache Chief Victorio also frequented the San Andres and fought several skirmishes with the U.S. Cavalry.

3.7 Socio-economic Features

The San Andres NWR is located in the southern portion of Dona Ana County approximately 20 miles northeast of Las Cruces (population 72,000). The presence and operation of the Refuge has very limited socio-economic impact on the surrounding communities, particularly with regard to recreational activities. This is due largely to the fact that San Andres NWR is located within the boundaries of the White Sands Missile Range and is therefore restricted to all forms of public use. The primary socioeconomic influence on Las Cruces is the recycling of refuge budget money due

to Refuge personnel living in the area, purchasing of all equipment and supplies, and in contracting local labor to accomplish Refuge projects.

3.8 Land Status

The Refuge lies within the boundaries of the White Sands Missile Range and is therefore closed to all public access. The U.S. Army overlaid Refuge lands when Public Land Order 833 permanently established White Sands Missile Range (known then as the White Sands Proving Grounds) after World War II. The Refuge serves primarily as a buffer for the WSMR, as no actual missile impacts occur within Refuge boundaries. During special training missions, low-level military aircraft flights do occur over the Refuge, but there is no documentation of negative impacts to wildlife resources. The western half of the Refuge, overlays the Jornada Experimental Range (JER) Station, which was established in 1912. The JER retains certain research rights over almost half of the Refuge. This land was transferred from the JER to the Service for establishment of the Refuge. The Lyndon B. Johnson Jet Propulsion Lab, a part of the National Aeronautics and Space Administration (NASA) borders the Refuge in the southwest corner. Refuge staff must pass through NASA lands to enter the Refuge's main access point.

3.9 Refuge Staffing and Facilities

Current staffing at San Andres NWR consists of the following positions:

- Refuge Manager GS-12 PFT
- Wildlife Biologist GS-11 PFT

Resource management issues require that the Refuge Manager and Biologist attend coordination meetings with Department of the Army environmental scientists, New Mexico Game and Fish wildlife managers, and Cooperative Research Unit professionals at New Mexico State University. Biological challenges on the Refuge also require many hours on the Refuge including travel to remote areas which cause the office to be left unattended. Maintenance of facilities, vehicles, and equipment is performed by the Refuge Manager further taking time away from resource management. Current staffing is not adequate to perform the proposed tasks and duties for the San Andres NWR.

The Refuge's headquarters and administrative offices are located between the Village of Organ, New Mexico and the City of Las Cruces along U.S. Highway 70. The headquarters compound consists of an office building that was constructed in 1993, and a 3 bay maintenance garage facility. Above ground fuel storage tanks are also located in the 2.5 acre fenced compound. The distance between the main headquarters/office gate and the Refuge boundary is 10 miles. Other on-Refuge facilities include two cabins and two precipitation collectors.

4.0 LEGAL, POLICY, AND ADMINISTRATIVE GUIDELINES, AND OTHER SPECIAL CONSIDERATIONS

This Section outlines current legal, administrative, and policy guidelines for the management of national wildlife refuges. It begins with the more general considerations such as laws and executive orders for the Service, and moves toward guidelines that apply specifically to the San Andres NWR.

This unit also includes sections dealing with specially designated sites such as historical landmarks and archaeological sites, all of which are regulated/protected by specific law and/or policy. In addition, consideration is given to guidance prompted by other formal and informal natural resource planning and research efforts.

All the legal, administrative, policy, and planning guidelines provide the framework within which management activities are proposed and developed. This guidance also provides the framework for the enhancement of cooperation between the San Andres NWR and other contiguous jurisdictions in the ecosystem, including White Sands Missile Range.

4.1 Legal Mandates

Administration of the refuges takes into account a myriad of bills passed by the United States Congress and signed into law by the President of the United States. These statutes are considered to be the law of the land as are executive orders promulgated by the President. The following is a list of most of the pertinent statutes establishing legal parameters and policy direction to the National Wildlife Refuge System. Included are those statutes and mandates pertaining to the management of the San Andres NWR.

For those laws that provide special guidance and have strong implications relevant to the Service or San Andres NWR, legal summaries are offered below. Many of the summaries have been taken from *The Evolution of National Wildlife Law* by Michael J. Bean.⁴ For the bulk of applicable laws and other mandates, legal summaries are available upon request.

Summary of Congressional Acts, Treaties, and other Legal Acts that Relate to Administration of the National Wildlife Refuge System:

- 1. Lacey Act of 1900, as amended (16 U.S.C. 701).
- 2. Antiquities Act of 1906 (16 U.S.C. 431).
- 3. Migratory Bird Treaty Act of 1918 (16 U.S.C. 703-711) and 1978 (40 Stat. 755).
- 4. Migratory Bird Conservation Act, (1929) as amended. (16 U.S.C. 715-715s).

⁴ Bean, Michael J., 1983. The Evolution of National Wildlife Law, Praeger Publishers, New York.

- 5. Migratory Bird Hunting Stamp Act of 1934, (U.S.C 718-718h).
- 6. Fish and Wildlife Coordination Act, (1934) as amended (16 U.S.C. 661-666).

The Act is "the first major federal wildlife statute to employ the strategy of compelling consideration of wildlife impacts. The act authorized 'investigations to determine the effects of domestic sewage, trade wastes, and other polluting substances on wildlife, encouraged the development of a program for the maintenance of an adequate supply of wildlife on the public domain' and other federally owned lands, and called for state and federal cooperation in developing a nationwide program of wildlife conservation and rehabilitation."

7. Historic Sites Act of 1935 (16 U.S.C. 461).

The Act declared it a national policy to preserve historic sites and objects of national significance, including those located on refuges. It provided procedures for designation, acquisition, administration, and protection of such sites. National Historic and Natural Landmarks are designated under authority of this Act. As of January 1989, 31 national wildlife refuges contained such sites.

- 8. Convention Between the United States of America and the Mexican States for the Protection of Migratory Birds and Game Mammals, (1936) (50 Sta. 1311).
- 9. Convention of Nature Protection and Wildlife Preservation in the Western Hemisphere, 1940 (56 Stat. 1354).
- 10. Fish and Wildlife Act of 1956, as amended (16 U.S.C. 742-742j).
- 11. Refuge Recreation Act, as amended, (Public Law 87-714.76 Sta. 653; 16 U.S.C. 460k-4) September 28, 1962.

This Act authorizes the Secretary of the Interior "to administer areas of the System 'for public recreation when in his/her judgement public recreation can be an appropriate incidental or secondary use; provided, that such public recreation use shall be permitted only to the extent that it is practicable and not inconsistent with the primary objectives for which each particular area is established.' Recreational uses 'not directly related to the primary purposes and functions of the individual areas' of the System may also be permitted, but only upon an determination by the Secretary that they 'will not interfere with the primary purposes' of the refuges and that funds are available for their development, operation, and maintenance."

12. Refuge Revenue Sharing Act of 1964, (16 U.S.C. 715s) as amended (P.L. 95-469, approved 10-17-78).

⁵ Ibid., pp. 181.

⁶ Ibid., pp. 125-126.

The Act provides "that the net receipt from the 'sale or other disposition of animals, timber, hay, grass, or other products of the soil, minerals, shells, sand, or gravel, from other privileges, or from leases for public accommodations or facilities in connection with the operation and management of areas of the National Wildlife Refuge System shall be paid into a special fund. The monies from the fund are then to be used to make payments for public schools and roads to the counties in which refuges having such revenue producing activities are located."

- 13. Land and Water Conservation Fund Act of 1965, as amended (16 U.S.C. 460L-4 to 460L-11), and as amended through 1987.
- 14. National Wildlife Refuge System Administration Act of 1966 (16 U.S.C. 668dd-668ee).

This Act, derived from sections 4 and 5 of Public Law 89-669, "consolidated 'game ranges,' 'wildlife ranges,' 'wildlife management areas,' 'waterfowl production areas,' and 'wildlife refuges,' into a single 'National Wildlife Refuge System.' It (1) placed restrictions on the transfer, exchange, or other disposal of lands within the system; (2) clarified the Secretary's authority to accept donations of money to be used for land acquisition; and (3) most importantly, authorized the Secretary, under regulations, to 'permit the use of any area within the System for any purpose, including but not limited to hunting, fishing, public recreation and accommodations, and access whenever he determines that such uses are compatible with the major purposes for which such areas were established."

15. National Historic Preservation Act of 1966 (16 U.S.C. 470).

Public Law 89-665 as repeatedly amended, provided for preservation of significant historical features (buildings, objects, and sites) through a grant in aid program to the States. It established a National Register of Historic Places and a program of matching grants under the existing National Trust for Historic Preservation. As of January 1989, 91 historic sites on national wildlife refuges have been placed on the National Register.

- 16. National Environmental Policy Act of 1969, as amended (42 U.S.C. 4321-4347).
- 17. Protection and Enhancement of Environmental Quality Executive Order of 1970 (Executive Order 11514, dated March 5, 1970).
- 18. Environmental Education Act of 1975 (20 U.S.C. 1531-1536).
- 19. Use of Off-Road Vehicles on the Public Lands Executive Order of 1972, as amended (Executive Order 11644, dated February 8, 1972, as amended by Executive Order 11989, dated May 24, 1977).

⁷ Ibid., pp. 126.

⁸ Ibid., pp. 125.

20. Endangered Species Act of 1973 (16 U.S.C. 1531-1543 87 Stat. 884) P.L. 93-205). The Endangered Species Act as amended by Public Law 97-304, The Endangered Species Act Amendments of 1982, dated February 1983.

According to Bean, the 1973 Act "builds its program of protection on three fundamental units. These include two classifications of species--those that are 'endangered' and those that are 'threatened' -and a third classification of geographic areas denominated 'critical habitats."

The Act: (1) Authorizes the determination and listing of species as endangered and threatened, and the ranges in which such conditions exist; (2) Prohibits unauthorized taking, possession, sale, and transport of endangered species; (3) Provides authority to acquire land for the conservation of listed species, using land and water conservation funds; (4) Authorizes establishment of cooperative agreements and grants-in-aid to States that establish and maintain active and adequate programs for endangered and threatened wildlife; and, (5) Authorizes the assessment of civil and criminal penalties for violating the Act or regulations.

Section 7 of the Endangered Species Act requires Federal agencies to insure that any action authorized, funded, or carried out by them does not jeopardize the continued existence of listed species or modify their critical habitat.

21. Floodplain Management Executive Order of 1977 (Executive Order 11988, dated May 24, 1977). Wetlands Preservation Executive Order of 1977 (Executive Order 11988, dated May 24, 1977).

These executive orders require both the protection and the enhancement of wetlands and floodplain. Both were signed in May, 1977. When Federally owned wetlands or floodplain are proposed for lease or conveyance to non Federal public or private parties, both executive orders require that the agency: "(a) reference in the conveyance those uses that are restricted under Federal, State or local... regulations; and (b) attach other appropriate restrictions to the uses of such properties by the ... purchaser and any successor, ... or © withhold such properties from..." lease or disposal (E.O. 11990, 4, E.O. 11988, 3(d). In addition, each agency is required to "avoid undertaking or providing assistance" for activities located in wetlands unless (1) ... "there is no practicable alternative...", and (2)... "the proposed action includes all practicable measures to minimize harm...which may result from such use" (E.O. 11990, 2). The term "agency" is defined in both of these executive orders as having the same meaning as the term "Executive agency" which means an Executive department, a Government corporation, and an independent establishment.

22. The Archaeological Resource Protection Act of 1979 (P.L. 96-95, 93 Sta. 721, dated October 1979). (16 U.S.C. 470aa - 47011).

This Act largely supplanted the resource protection provisions of the Antiquities Act for archaeological items. It established detailed requirements for issuance of permits for any

⁹ Ibid., pp. 331.

excavation or removal of archaeological resources from Federal or Indian Lands. It also established civil and criminal penalties for the unauthorized excavation, removal, or damage of any such resources; for any trafficking in such resources removed from Federal or Indian land in violation of any provision of Federal law; and for interstate and foreign commerce in such resources acquired, transported, or received in violation of any State or local law. Public Law 100-588, approved November 3, 1988, (102 Stat. 2983) lowered the threshold value of artifacts triggering the felony provision of the Act from \$5,000 to \$500, made attempting to commit an action prohibited by the Act a violation, and required the land managing agencies to establish public awareness programs regarding the value of archaeological resources to the Nation.

23. Fish and Wildlife Conservation Act of 1980 (P.L. 96-366, dated September 29, 1980). ("Nongame Act") (16 U.S.C. 2901-2911; 94 Stat. 1322).

Approved September of 1980, this Act authorized grants for development and implementation of comprehensive State nongame fish and wildlife plans and for administration of the Act. It also required the Service to study potential mechanisms for funding these activities and report to Congress by March, 1984. According to Bean, the Act "strives to encourage comprehensive conservation planning, encompassing both nongame and other wildlife...The impetus for the enactment of this legislation was the perception that animals not ordinarily valued for sport hunting or commercial purposes receive insufficient attention and funds from state wildlife management programs." 10

Public Law 100-653 (102 Stat. 3825), approved November 14, 1988, amended the Act to require the Service to monitor and assess nongame migratory birds, identify those likely to be candidates for endangered species listing, identify appropriate actions, and report to Congress one year from enactment. It also requires the Service to report at five year intervals on actions taken.

- 24. Administrative Procedures Act (5 U.S.C. 551-559, 701-706, 1305, 3105, 3344, 4301, 5362, 7521; 60 Stat. 237), as amended (P.L. 79-404, as amended).
- 25. Bald Eagle Protection Act of 1940 (16 U.S.C. 668-668d; 54 Stat.), as amended.
- 26. Canadian United States Migratory Bird Treaty (Convention Between the United States and Great Britain (for Canada for the Protection of Migratory Birds. (39 Stat. 1702; TS 628), as amended.
- 27. Clean Air Act (42 U.S.C. 1857-1857f; 69 Stat. 322), as amended.
- 28. Convention on Wetlands of International Importance Especially as Waterfowl Habitats (I.L.M. 11:963-976, September 1972).

This Convention, commonly referred to as the Ramsar Convention, was adopted in Ramsar, Iran, February 3, 1971, and opened for signature at UNESCO headquarters, July 12, 1972.

¹⁰ Ibid., pp. 227.

On December 21, 1975, the Convention entered into force after the required signatures of seven countries were obtained. The United Senate consented to ratification of the Convention on October 9, 1986, and the President signed instruments of ratification on November 10, 1986. The Convention maintains a list of wetlands of international importance and works to encourage the wise use of all wetlands in order to preserve the ecological characteristics from which wetland values derive. The Convention is self implementing with the U.S. Fish and Wildlife Service providing U.S. secretariat responsibilities and lead for Convention implementation.

- 29. Cooperative Research and Training Units Act (16 U.S.C. 753a-753b, 74 Stat. 733), as amended. P.L. 86-686).
- 30. Federal Aid in Fish Restoration Act (16 U.S.C. 777-777k, 64 Stat. 430).
- 31. Federal Aid in Wildlife Restoration Act (16 U.S.C. 669-669i; 50 Stat. 917), as amended.
- 32. Federal Environmental Pesticide Control Act of 1972 (7 U.S.C. 136-136y; 86 Stat. 975), as amended.
- 33. Federal Land Policy Management Act of 1976 (43 U.S.C. 1701-1771, and other U.S.C. sections; 90 Stat. 2743). Public Law 94-579, October 1976.
- 34. Federal Property and Administrative Services Act of 1949 (40 U.S.C. 471-535, and other U.S.C. sections; 63 Stat. 378), as amended.
- 35. Federal Water Pollution Control Act Amendments of 1972 (33 U.S.C. 1251-1265, 1281-1292, 1311-1328, 1341-1345, 1361-1376, and other U.S.C. titles; 86 Stat. 816), as amended.
- 36. Fish and Wildlife Improvement Act of 1978 (16 U.S.C. 7421; 92 Stat. 3110) P.L. 95-616, November 1978.
- 37. Flood Control Act of 1944 (16 U.S.C. 460d, 825s and various sections of title 33 and 43 U.S.C.; 58 Stat. 887), as amended and supplemented.
- 38. Freedom of Information Act (5 U.S.C. 552; 88 Stat. 1561).
- 39. Refuge Trespass Act (18 U.S.C. 41; Stat 686).
- 40. Transfer of Certain Real Property for Wildlife Conservation Purposes Act of May 1948, (16 U.S.C. 667b-667d; 62 Stat. 240), as amended.
- 41. Water Resources Planning Act (42 U.S.C., 1962-1962a-3; 79 Stat. 244), as amended.
- 42. Waterfowl Depredations Prevention Act (7 U.S.C. 442-445; 70Stat. 492), as amended.

43. Clean Water Act of 1972, Section 404.

Under this Act, permits are required to be obtained for discharges of dredged and fill materials into all waters, including wetlands. Implementation of the 404 program involves three other federal agencies in addition to limited state involvement. The Environmental Protection Agency (EPA), the National Marine Fisheries Service, and the Service review permit applications and provide comments and recommendations on whether permits should be issued by the Corps. EPA has veto authority over permits involving disposal sites if impacts are considered unacceptable. EPA also develops criteria for discharges and state assumption of the 404 program. Section 404 regulations were changed in 1984 due to a national lawsuit, and 404 jurisdictions now apply to tributaries of navigable waters and isolated wetlands and waters if interstate commerce is involved. With the new regulations, all washes, drainages, and tributaries of navigable waters, including ephemeral and perennial streams, are included under the 404 program in Texas.

- 44. The Food Security Act of 1985 (Farm Bill).
- 45. National Wildlife Refuge System Improvement Act of 1997 (H.R. 1420, 105th Congress).

This law is the first "organic" act for the National Wildlife Refuge System. The Act amends portions of the National Wildlife Refuge System Administration Act and the Refuge Recreation Act, and reiterates into law Executive Order 12996.

4.2 Agency-Wide Policy Directions

Fish and Wildlife Service Agency Mission — Since the early 1900s, the Service mission and purpose has evolved, while holding on to a fundamental national commitment to threatened wildlife ranging from the endangered bison to migratory birds of all types. The earliest national wildlife refuges and preserves are examples of this. Pelican Island, the first refuge, was established in 1903 for the protection of colonial nesting birds such as the snowy egret and the endangered brown pelican. The National Bison Range was instituted for the endangered bison in 1906. Malheur National Wildlife Refuge was established in Oregon in 1908 to benefit all migratory birds with emphasis on colonial nesting species on Malheur Lake. It was not until the 1930s that the focus of refuge programs began to shift toward protection of migratory waterfowl (i.e., ducks and geese). As a result of drought conditions in the 1930s, waterfowl populations became severely depleted. The special emphasis of the Service (then called the Bureau of Wildlife and Sport Fisheries) during the next several decades was on the restoration of critically depleted migratory waterfowl populations.

The passage of the Endangered Species Act of 1973 refocused the activities of the Service as well as other governmental agencies. This Act mandated the conservation of threatened and endangered species of fish, wildlife, and plants both through Federal action and by encouraging the establishment of State programs. In the late 1970s, the Bureau of Wildlife and Sport Fisheries was renamed the U.S. Fish and Wildlife Service to broaden its scope of wildlife conservation responsibilities to include endangered species, as well as game and nongame species. A myriad of other conservation-

oriented laws followed, including the Fish and Wildlife Conservation Act of 1980, which emphasized the conservation of nongame species.

The Service has no "organic" act to focus upon for the purposes of generating an agency mission. The agency mission has always been derived in consideration of the various laws (as listed in Section 2 of this Unit) and treaties that collectively outlined public policy concerning wildlife conservation. The Department of the Interior Manual states:

"The U.S. Fish and Wildlife Service is responsible for conserving, enhancing, and protecting fish and wildlife and their habitats for the continuing benefit of people through Federal programs relating to wild birds, endangered species, certain marine mammals, inland sport fisheries, and specific fishery and wildlife research activities."

4.2.1 National Wildlife Refuge System: Mission and Goals

The National Wildlife Refuge System is the only existing system of federally owned lands managed chiefly for the conservation of wildlife. The system mission is a derivative of the Service mission. This mission was most recently revised in October 1997, by passage of the National Wildlife Refuge System Improvement Act (P.L. 105-57). This Act followed up on Executive Order 12996 (April 1996) Management of Public Uses on National Wildlife Refuges to reflect the importance of conserving natural resources for the benefit of present and future generations of people.

This Act amends the National Wildlife Refuge System Administration Act of 1966 in a manner that provides an "Organic Act" for the Refuge System. It will ensure that the Refuge System is effectively managed as a national system of lands, waters and interests for the protection and conservation of our nation's wildlife resources.

The Act gives guidance to the Secretary of the Interior in the overall management of the Refuge System. The Act's main components include a strong and singular conservation mission for the Refuge System, a requirement that the Secretary of the Interior maintain the biological integrity, diversity and environmental health of the Refuge System, a new process for determining compatible uses of refuges, and a requirement for preparing comprehensive conservation plans. The Act states first and foremost that the mission of the National Wildlife Refuge System be focused singularly on wildlife conservation.

The Refuge Improvement Act is an overarching Act with both general and specific elements that provide long term management direction for the Refuge System. It became law the day it was signed; however, pending development and approval of final rules and regulations, the Service has issued the following as interim policy guidance with respect to the Act's Sections:

Sec. 1 Purpose

Departmental Manual 142 DM 1.1.

This Order provides guidance for implementing specific provisions of the National Wildlife Refuge System Improvement Act of 1997, pending development of new policies and regulations responsive to the Act.

Sec. 2 Scope

This policy applies to management of the National Wildlife Refuge System.

Sec. 3 Existing policy

Existing policy and directives for management of the National Wildlife Refuge System remain in force except for those which are in conflict with provisions in the Act, in which case the Act prevails.

Sec. 4 Mission of the National Wildlife Refuge System

The mission of the National Wildlife Refuge System is:

"To administer a national network of lands and waters for the conservation, management, and where appropriate, restoration of the fish, wildlife, and plant resources and their habitats within the United States for the benefit of present and future generations of Americans."

Sec. 5 Administration of the National Wildlife Refuge System

- a. The term "refuge" means a designated area of land, water, or an interest in land or water within the Refuge System, but does not include Coordination Areas.
- b. Each refuge shall be managed to fulfill the mission of the Refuge System, as well as the specific purposes for which that refuge was established.
- c. Each refuge shall be managed in a manner that maintains the biological integrity, diversity and environmental health of the Refuge System.
- d. The status and trends of wildlife resources on each refuge shall be monitored.
- e. The purposes of each refuge are the purposes specified in, or derived from, the law, proclamation, executive order, agreement, public land order, donation document, or administrative memorandum establishing, authorizing, or expanding a refuge, refuge unit, or refuge sub-unit.
- f. Each refuge shall ensure effective coordination, interaction, and cooperation with neighboring landowners and appropriate state fish and wildlife agencies.

g. Each refuge shall cooperate and collaborate with other Federal agencies and appropriate state fish and wildlife agencies in refuge acquisition and management.

Sec. 6 Public Uses

- a. When determined to be compatible, the following six wildlife-dependent recreational uses are the priority general public uses of the Refuge System: hunting, fishing, wildlife observation and photography, and environmental education and interpretation.
- b. Compatible priority public uses shall receive enhanced consideration over other public uses in refuge planning and management.
- c. Priority public uses are appropriate and legitimate uses of the Refuge System. Refuges are strongly encouraged to seek opportunities to permit these activities when ways can be found to ensure their compatibility. Reasonable efforts should be made to ensure that lack of funding is not an obstacle to permitting these uses through development of partnerships with the States, local communities and private and nonprofit groups.
- d. The following general hierarchy between refuge activities and public uses will apply: Priority 1 activities necessary to fulfill the refuge purposes and the Refuge System mission; Priority 2 provide opportunities for wildlife-dependent recreational uses, when determined to be compatible. All other public uses will be a lower priority.
- e. In providing priority public uses, refuges shall emphasize opportunities for families to experience compatible wildlife-dependent recreation, particularly opportunities for parents and their children to safely engage in traditional outdoor activities, such as fishing and hunting.

Sec. 7 Compatibility

a. Compatibility determinations prepared during the period between enactment of the National Wildlife Refuge System Improvement Act of 1997 (October 9, 1997) and issuance of a new compatibility policy will be made under the existing compatibility standards and process.

Sec. 8 Comprehensive Conservation Planning

The Act provides that Comprehensive Conservation Plans shall be completed for all refuge units within 15 years from the date of enactment.

4.3 Refuge Purpose Statements 12

Formal establishment of a unit of the National Wildlife Refuge System is usually based upon a specific statute or executive order specifically enumerating the purpose of the particular unit. However, refuges can also be established by the Service under the authorization offered in such laws as the Endangered Species Act of 1973 or the Fish and Wildlife Act of 1956. In these cases, lands are identified by the Service that have the right elements to contribute to the recovery of a species or the maintenance of habitat types. Oftentimes, the Service works in cooperation with private nonprofit organizations in efforts to acquire suitable lands.

4.4. San Andres NWR Purpose Statement

The Refuge was established in 1941 by Executive Order 8646 for:

"...the conservation and development of natural wildlife resources."

The primary emphasis of Refuge management activities over the past few years has been the restoration of the remnant population of the state listed desert bighorn sheep. While Refuge focus has broadened recently, the emphasis on desert bighorn sheep has not diminished.

Refuge purpose statements are primary to the management of each refuge within the refuge system. The purpose statement is the basis upon which primary management activities are determined. Additionally, these statements are the foundation from which "allowed" uses of refuge are determined through a defined "compatibility process."

5.0 SAN ANDRES NWR MANAGEMENT PROGRAM

The following goals, objectives, and strategies are, unless otherwise noted in the text, expected to be implemented throughout the ten to 15 year term of this plan. Due to the fact that the San Andres NWR CCP is a working document, modifications to the following objectives and strategies are anticipated.

5.1 Biological Diversity, Wildlife, and Habitat Enhancement

- GOAL I: To protect and enhance wildlife, plant and habitat resources within the San Andres Mountains Ecosystem including strategies that benefit native flora and fauna, the status of desert bighorn sheep, neotropical migratory birds and other species of concern.
 - Objective 1. In cooperation with NMGFD and WSMR, to establish and protect an augmentable scabies free remnant desert bighorn population leading to the establishment of a widely distributed, self sustaining population comprising greater than 100 sheep in the San Andres Mountains. Achievement of this objective would assist the NMDGD in possibly down-listing the species to threatened once the statewide population exceeds 500.

- 1: In cooperation with NMGFD determine the existing remnant population size through the transplantation of radio collared sentinel rams and subsequent tracking. Rams would be released in March-May to increase probability of encountering extant sheep during the July to October rut. Monitor and confirm that transplanted sheep have remained scabies free for at least two years. Appropriate steps will be taken to minimize scabies infestation of transplanted sheep and the possible transmission of scabies from mule deer populations (RONS projects # 98001 and # 97001).
- 2: Continue to coordinate with Assistant Regional Director (ARD) for International Affairs regarding funding for sheep management projects based upon anticipated effects of U.S.-Mexico border development on Refuge resources.
- 3: Conduct and promote research on the scabies mite in the San Andres Mountains to determine if other hosts are present and if there are other factors that may initiate a scabies mite epidemic (RONS projects # 98002).

Objective 2: Continue to accomplish baseline data collection for reference data to allow trend analysis.

- 1: Continue herpetofauna surveys to establish baseline data and conduct the surveys for at least five years (RONS project # 97004).
- 2: Continue to mist net and band neotropical migratory birds within the San Andres Mountains Ecosystem (RONS project # 97010).
- 3: Continue to conduct point count surveys of neotropical migratory birds within the San Andres Mountains Ecosystem at a minimum of every two years, in an effort to conduct trend analysis (RONS project # 97005).
- 4: Conduct small mammals surveys to establish baseline data and conduct the surveys for at least five years (RONS project # 97008).
- 5: Conduct annual mule deer and mountain lion surveys to determine population trends and the effect on bighorn sheep populations and habitat (RONS project # 97002 and 97003).
- 6: Continue to work with White Sands Missile Range on data collection and analysis resulting from Land Condition Trend Analysis program transects (RONS project # 97012).
- 7: Continue to monitor air quality through the collection and analysis of data gathered from air quality stations on the Refuge (RONS project # 97017).
- 8: Continue to coordinate with the Assistant Regional Director for International Affairs regarding funding based upon U.S.-Mexico border urban development and its effects on the Refuge and ecosystem environment (RONS project # 97012).

Objective 3: Within 5 years, the Refuge will remove at least 10% of oryx encroaching on Refuge lands and 20% reduction of salt cedar stands. The Refuge will continue working with WSMR to employ the following strategies that will minimize encroachment of non-native flora and fauna on the Refuge.

Strategies

- 1: In cooperation with WSMR and NMGFD determine areas of the Refuge most affected by ungulate encroachment and consider establishment of special depredation hunts and other methods of removal (RONS project # 97011).
- 2: Within 5 years, reduce salt cedar at least 20% through the use of various methods including mechanical removal, and herbicides. The actual method of removal will be determined by the Refuge manager on a case-by-case basis (RONS project # 97006).
- Objective 4: To implement an aggressive, cost effective, fire management program that will protect human life and property both within and adjacent to the Refuge while allowing prescribed fire management that will maintain, mimic and/or restore natural ecosystem processes. As part of its prescribed burning plan the Refuge intends to conduct two burns per year of no more than 1,000 acres for each burn. Notification will be made to appropriate land owners and involved agencies prior to conducting said burns.

- 1: Utilize wildfires to the extent possible, without risking protection of human life or property, to maintain, mimic, and/or restore natural ecosystem processes (RONS project # 97013).
- 2: Reduce hazardous fuel accumulations and the potential for wildland fires in areas surrounding developments, facilities, and resources at risk. Develop a fuel break network utilizing natural and existing physical barriers whenever possible (RONS project # 97013).
- 3: Promote an interagency approach to fire and fire based ecosystem management through the development of cooperative agreements, use of the Incident Command System, and a development of a cooperative fire prevention program with other agencies (RONS project # 97013).

- 4: Within five years use prescribed burning on approximately 5,000 acres in targeted areas such as the east face and top of Bennett Mountain, the east face of Black Brushy Mountain and the east face of San Andres Mountain. Prescribed burning strategy would allow two burns per year of no more than 1,000 acres for each burn. Continue to develop prescribed burning strategies for other target areas on a case by case basis with caution for riparian areas (RONS project # 97009).
- 5: To the degree practical, utilize prescribed management fire to maintain, mimic, and/or restore natural ecosystem processes and native plant and animal communities. More specifically to create favorable habitat conditions required by native wildlife especially migratory and nesting birds and bighorn sheep (RONS project # 97013).
- 6: Monitor and evaluate the effects fire has on Refuge ecosystems. Promote and facilitate scientific investigation and research in order to refine burning prescriptions (RONS project # 97013).
- 7: Utilize public outreach and educational resources to foster understanding of Refuge fire management policies and strategies.

5.2 Cultural Resources

GOAL II: To protect archeological resources and historical sites.

Objective 1: Continue to monitor known archeological and historical sites for disturbance and/or looting as well as natural degradation.

- 1: Conduct Global Positioning System (GPS) survey of all known archeological and historic sites as well as all roads within the Refuge within three years.
- 2: Construct shelters for historical sites that may be in jeopardy due to natural degradation e.g. Four Brothers Ranch on Goat Mountain.

5.3 Public Use, Wildlife Interpretation and Education

- GOAL III: To increase public understanding and awareness of the San Andres National Wildlife Refuge and the San Andres Mountains Ecosystem through effective wildlife education and interpretation initiatives.
 - Objective 1: Continue to provide programs/presentations to local schools, civic clubs, and other organizations, in an effort to educate the public about the Service, Refuge, and the local ecosystems.

- 1: Develop a general information brochure about the Refuge for distribution to the general public.
- 2: Develop a brochure about the plants and wildlife on the Refuge for distribution to children.
- 3: In a cooperative effort with state and federal agencies, and the New Mexico Visitor's Bureau establish an off site visitor center that would emphasize the Refuge and ecosystems in the Las Cruces region as well as other local activities, sites and interests (RONS project # 970018).
- 4: In a cooperative effort with other agencies construct an information kiosk at the San Augustine Pass parking area. Construct agency specific exhibits and displays for the exterior of the kiosk (RONS project # 970014).

5.4 Interagency Coordination and Relationships

GOAL IV: To strengthen interagency and jurisdictional relationships in order to coordinate efforts with respect to Refuge and surrounding area issues, resulting in decisions benefitting plant, wildlife, and habitat resources on the Refuge and the San Andres Mountains Ecosystem.

Objective 1: In coordination with other agencies and stakeholders pursue agreements and policies that will resolve Refuge boundary and land status.

Strategies

- 1: Pursue an agreement with WSMR that would allow WSMR to relinquish control of the current property in-holdings within SANWR to SANWR in the event of the cessation of WSMR or curtailment of WSMR jurisdiction over the in-holdings.
- 2: The Service in cooperation with the JER, develop policies that will protect and preserve the habitat on the Refuge.
- Objective 2. Secure written agreements with Refuge partners, and other governmental agencies for the benefit of threatened and endangered wildlife on the Refuge and the San Andres Mountains Ecosystem. This entails effective agreement on courses of action with NMGF and WSMR.

Strategies

1: Establish MOUs with NMGFD, WSMR and other involved agencies for the recovery and management of the desert bighorn sheep. An MOU should define short and long term roles and responsibilities relative to the recovery and management of the San Andres population of the bighorn sheep. The MOU should enable all parties to engage in any appropriate sharing of data, expertise, funding, equipment and/or manpower to achieve CCP objectives and the goals of the overall species recovery plan.

5.5 Improvement of Staffing and Funding

GOAL V: To have effective staffing and funding that will result in longlasting research, protection, maintenance, and enhancement to wildlife, and habitat resources on the Refuge. Effective staffing and funding levels should lead to the achievement of the Refuge Purposes and the Mission of the National Wildlife Refuge System. Objective 1: Utilize the Refuge Operating Needs System (RONS) and other internal Service mechanisms to achieve effective staffing levels.

Strategies

- 1: Secure staffing at the following level;¹³
- Refuge Manager GS-12 PFT
- Refuge Operation Specialist/International Affairs GS-11 PFT
- Administrative Assistant GS-4 PFT
- Wildlife Biologist/GIS/GS-11 PFT
- Maintenance Worker WG-7 PFT
- 2: Secure funding for expansion of office facilities to house additional staff and visiting biologists (RONS project # 97003).
- 3: Continue to coordinate and work with ARD for International Affairs regarding acquisition of borderlands/ NAFTA funds.
- 4: Within 2 years, acquire GIS mapping and digitization station to include compatible hardware and software components

^{13 (}Appendix G, bolding denotes positions not currently authorized)

6.0 REFERENCES

United States Fish and Wildlife Service. 1994. San Andres National Wildlife Refuge Annual Narrative Report Calender Year 1994. San Andres National Wildlife Refuge. 14

United States Fish and Wildlife Service. 1995. <u>San Andres National Wildlife Refuge Annual Narrative Report Calender Year 1995.</u> San Andres National Wildlife Refuge.¹⁴

DeGraaf, R.M. and Rappole, J. H. 1995. <u>Neotropical Migratory Birds</u>. (Natural History, <u>Distribution</u>, and <u>Population Change</u>) Comstock Publishing Associates, a Division of Cornell University Press, Ithaca and London.

Ehrlich, Paul R., D.S. Dobkin and D.Wheye. 1988. <u>The Birders Handbook: a Field Guide to the Natural History of North American Birds</u>. Simon and Schuster.

Field Guide to the Birds of North America, National Geographic Society.1987.

Peterson, R.T. 1961. A Field Guide to Western Birds. Houghton Mifflin Co. Boston.

Udvardy, M.D.F. 1977. The Audubon Society Field Guide to North American Birds (Western Region). Alfred A. Knopf, Inc. New York.

Burt, W.H. and R.P.Grossenheider, 1976. <u>A Field Guide to the Mammals</u>. Houghten Mifflin Co. Boston.

Arnberger, L.P. 1982. Flowers of the Southwest Mountains. Southwest Parks and Monuments Association.

Brockman, C.F. 1986. Trees of North America. Golden Press. New York.

Elmore, F.H. 1976. Shrubs and Trees of the Southwest Uplands. Southwest Parks and Monuments Association.

Hitchcock, A.H. 1971. Manual of Grasses of the United States. Volume One. Dover Publications, Inc. New York.

Whitney, S. 1985. Western Forests. The Audubon Society Nature Guides. Alfred A. Knopf, Inc. New York.

¹⁴ An internal administrative document.

Rickett, H.W. 1966. Wild Flowers of the United States. Vol 4. Part 1. McGraw-Hill Book Co. New York.

Whitson, T.D., L.C. Burrill, S.A. Dewey, D. Cudney, B.E. Nelson, R.D. Lee, R.Parker. 1991 Weeds of the West. Western Society of Weed Science. Pioneer of Jackson Hole, Publ.

MacMahon, James A., 1992. <u>The Audubon Society Nature Guides. Deserts</u>. Alfred A. Knopf, Inc. New York.

Stebbins, Robert C. 1985. <u>A Field Guide to Western Reptiles and Amphibians</u>. Houghton Mifflin Co. Boston.

7.0 LIST OF PREPARERS

Research Management Consultants, Inc. (RMCI)

Louis J. Bridges-Project Scientist/Biologist

B.S. Biology /Natural History; M. A. Science Education Five years of experience at RMCI as an Environmental Scientist/Biologist. 15 years of related experience ranging from research with the Colorado Division of Wildlife to Environmental Science Instructor at the University of Northern Colorado.

J. Paul Wharry- Environmental Scientist III

B.A. Biology

Five years of experience at RMCI as an Environmental Scientist. 15 years of related experience ranging from High School Science Instructor to Director of the Frontiers of Science Institute at the University of Northern Colorado.

Contributors

Thomas P. Baca, Senior Natural Resources Planner, Division of Refuges

M. A. Public Administration

Six years experience in developing Comprehensive Conservation Plans for National Wildlife Refuges in Region 2. Three years experience as Region 2 Wilderness Coordinator. Four years experience, U. S. Senate Staff, Natural Resource and Transportation Issues.

Gary Montoya, Refuge Manager, San Andres NWR, Las Cruces, NM

B. S. Agriculture - Wildlife Science

Three years as Project Leader, San Andres NWR.

Over Nineteen additional years experience with the U.S. Fish and Wildlife Service at other refuges as Refuge Manager or as assistant Refuge Manager.

Mara Weisenberger, Wildlife Biologist, San Andres NWR, Las Cruces, NM

M. S. Wildlife Ecology Six years as Wildlife Biologist, San Andres NWR.

Additonal work at Cibola and Kofa NWRs in Arizona.

Appendix A
Birds of San Andres NWR

San Andres NWR Preliminary Bird Species List

Snow Goose Turkey Vulture Sharp-shinned Hawk

Coopers Hawk
Red-tailed Hawk
Golden Eagle
American Kestrel
Prairie Falcon
Montezuma Quail
Scaled Quail

Gambel's Quail

Sandhill Crane Killdeer Willet

Spotted Sandpiper

Rock Dove

White-winged Dove Mourning Dove Greater Roadrunner Flammulated Owl

Great-horned Owl Lesser Nighthawk Common Nighthawk Common Poorwill

White-throated Swift

Magnificent Hummingbird Black-chinned Hummingbird

Costa's Hummingbird Broad-tailed Hummingbird Rufous Hummingbird Red-naped Sapsucker Williamson's Sapsucker Ladder-backed Woodpecker

Northern Flicker Olive-sided Flycatcher Western Wood-pewee

Least Flycatcher

Hammond's Flycatcher

Dusky Flycatcher

Cordilleran Flycatcher

Black Phoebe Say's Phoebe Vermilion Flycatcher Ash-throated Flycatcher

Cassin's Kingbird Western Kingbird Violet-green Swallow

Barn Swallow Scrub Jay Pinyon Jay

Clark's Nutcracker Chihuahuan Raven Common Raven Mountain Chickadee Plain Titmouse

Verdin Bushtit

Red-breasted Nuthatch

Brown Creeper
Cactus Wren
Rock Wren
Canyon Wren
Bewick's Wren
House Wren
Winter Wren
American Dipper
Ruby-crowned Ki

Ruby-crowned Kinglet Blue-gray Gnatcatcher Black-tailed Gnatcatcher

Eastern Bluebird Western Bluebird Mountain Bluebird Townsend's Solitaire

Hermit Thrush American Robin Northern Mockingbird

Sage Thrasher

Curve-billed Thrasher

Crissal Thrasher
American Pipit
Cedar Waxwing
Phainopepla

Loggerhead Shrike

Bell's Vireo

Gray Vireo Solitary Vireo Warbling Vireo

Orange-crowned Warbler

Virginia's Warbler Yellow Warbler

Yellow-rumped Warbler

Black-throated Gray Warbler

Townsend's Warbler American Redstart

Northern Waterthrush

MacGillivray's Warbler

Hooded Warbler

Wilson's Warbler

Yellow-breasted Chat

Hepatic Tanager

Summer Tanager

Western Tanager

Pyrrhuloxia

Rose-breasted Grosbeak

Black-headed Grosbeak

Blue Grosbeak

Lazuli Bunting

Indigo Bunting

Varied Bunting

Green-tailed Towhee

Rufous-sided Towhee

Canyon Towhee

Rufous-crowned Sparrow

Chipping Sparrow

Black-chinned Sparrow

Lark Sparrow

Black-throated Sparrow

Lark Bunting

Song Sparrow

Lincoln's Sparrow

White-throated Sparrow

Golden-crowned Sparrow

White-crowned Sparrow

Dark-eyed Junco

Western Meadowlark

Yellow-headed Blackbird

Brewer's Blackbird

Brown-headed Cowbird

Hooded Oriole

Northern Oriole Scott's Oriole House Finch Pine Siskin Lesser Goldfinch American Goldfinch

revised 07/29/97 M. Weisenberger Wildlife Biologist Appendix B
Mammals of San Andres NWR

SAN ANDRES NWR PRELIMINARY MAMMAL LIST

✓ = documented INSECTIVORA

SCIENTIFIC NAME	COMMON NAME		
Notiosorex crawfordi✔	Desert Shrew		

CHIROPTERA

SCIENTIFIC NAME	COMMON NAME
Myotis auriculus	Southwestern Myotis
M. californicus	California Myotis
M. ciliolabrum✔	Western Small-footed Myotis
M. evotis	Long-eared Myotis
M. lucifugus	Little Brown Bat
M. volans✔	Long-legged Myotis
M. thysanodes	Fringed Myotis
M. velifer	Cave Myotis
M. yumanensis	Yuma Myotis
Lasionycteris noctivagans✔	Silver-haired Bat
Lasiurus borealis	Eastern Red Bat
L. cinereus	Hoary Bat
Pipistrellus hesperus	Western Pipistrel
Eptesicus fuscus	Big Brown Bat
Euderma maculatum	Spotted Bat
Plecotus townsendii✓	Townsend's Big-eared Bat
Idionycteris phyllotis	Allen's Big-eared Bat
Antrozous pallidus	Pallid Bat
Tadarida brasiliensis	Mexican Free-tailed Bat
Nyctinomops macrotis	Big Free-tailed Bat

LAGOMORPHA

SCIENTIFIC NAME	COMMON NAME
Sylvilagus audubonii✔	Desert Cottontail
S. floridanus	Eastern Cottontail
Lepus californicus	Black-tailed jackrabbit

RODENTIA

SCIENTIFIC NAME	COMMON NAME
E. quadrivittatus	Organ Mountain Chipmunk
Ammospermophilus interpres✔	Texas Antelope Squirrel
Spermophilus spilosoma	Spotted Ground Squirrel
S. variegatus	Rock Squirrel
Thomomys bottae✔	Botta's Pocket Gopher
Geomys arenarius	Desert Pocket Gopher
Chaetodipus intermedius	Rock Pocket Mouse
Dipodomys merriami	Merriam's Kangaroo Rat
D. ordii✔	Ord's Kangaroo Rat
D. spectabilis	Banner-tailed Kangaroo Rat
Reithrodontomys megalotis✔	Western Harvest Mouse
Peromyscus boylii	Brush Mouse
P. eremicus	Cactus Mouse
P. maniculatus	Deer Mouse
Onychomys leucogaster	Northern Grasshopper Mouse
O. torridus•	Southern Grasshopper Mouse
Sigmodon hispidus	Hispid Cotton Rat
Neotoma albigula	White-throated Woodrat
N. micropus	Southern Plains Woodrat

Erethizon dorsatum	Porcupine	
	CARNIVORA	

SCIENTIFIC NAME **COMMON NAME** Coyote Canis latrans Gray Wolf C. lupus Red Fox Vulpes vulpes✔ **Swift Fox** V. velox✓ **Gray Fox** Urocyon cinereoargenteus Black Bear Ursus americanus Ringtail Bassariscus astutus Racoon Procyon lotor✓ Badger Taxidea taxus✓ Spotted Skunk Spilogale gracilis Striped Skunk Mephitis mephitis Hognose Skunk Conepatus mesoleucus Mountain Lion Felis concolor **Bobcat** Lynx rufus✔

ARTIODACTYLA

SCIENTIFIC NAME	COMMON NAME
Odocoileus hemionus crooki	Desert Mule Deer
Antilocapra americana	Pronghorn
Ovis canadensis mexicana	Desert Bighorn Sheep
Oryx gazella✔	Gemsbok
Tayassu tajacu sonoriensis	Collared Peccary, Javalina

, updated 08/12/97 M. Weisenberger Appendix C Listed Flora of San Andres NWR

Table 1. Known or Suspected Federally Listed Threatened and Endangered Flora Species within the San Andres Planning Unit, 1998.

FAMILY	KNOWN or EXPECTED	GENUS	SPECIES	COMMON	FEDERAL STATUS	NEW MEXICO STATUS	GENERAL LOCATION
AGAVACEAE	К	Agave	neomexicana	New Mexico Agave	NONE	NONE	frequent on upper bajadas (WSMR species of concern)
AGAVACEAE	К	Yucca	torreyi	Тоггеу Үисса	NONE	NONE	confined to few populations in San Andrecito and Lead Camp Canyons (WSMR species of concern)
AMARANTHACEAE	Е	Tidestromia	suffruticosa	Shrubby Honeysweet	NONE	NONE	verified only near San Nicholas Spring (WSMR species of concern)
АРІАСЕАЕ	К	Aletes	filifolius	Thread-leaf Indian Parsley	NONE	Plant taxa considered, but not included List 4	infrequent in shade of cliffs, northern exposures
ACERACEAE	K	Acer	grandidentatum	Big-tooth Mountain Maple	NONE	Plant taxa considered, but not included List 4	in tributary to Little San Nicholas Canyon
ASTERACEAE	E	Hymenoxys	vaseyi	Vasey's Bitterweed	NONE	Rare & Sensitive List 2	high slopes below pinyon- juniper treeline
ASTERACEAE	K	Perityle	staurophylla	San Andres Cross Rock Daisy	NONE	NONE	growing on north facing cliff faces (WSMR species of concern)
CACTACEAE	E	Cereus	greggii	Night-blooming Cereus	Species of Concern	Endangered List 1	expected on Refuge at lower elevations in creosote scrubland
CACTACEAE	E	Coryphantha	scheeri var. valida	Scheer's Pincushion Cactus	NONE	Plant taxa considered, but not included List 4	lower elevations in montane shrublands

CACTACEAE	K	Echinocereus	pectinatus var. dasyacanthus	Yellow-flowered Rainbow Cactus	NONE	Plant taxa considered, but not included List 4	rocky upper bajadas
CACTACEAE	K	Echinocereus	rigidissimus	Rainbow Hedgehog Cactus	NONE	NONE	frequent on rocky mid bajadas (WSMR species of concern)
CACTACEAE	K	Epithelantha	micromeris	Button Cactus	NONE	Plant taxa considered, but not included List 4	cracks in limestone boulders above 6000'elevation
CACTACEAE	K	Escobaria	sandbergii	Sandberg's Pincushion Cactus	NONE	Plant taxa considered, but not included List 4	all over limestone hills
CACTACEAE	K	Ferocactus	wislizenii	Southwestern Barrel Cactus	NONE	Plant taxa considered, but not included List 4	rocky bajadas
CACTACEAE	K	Sclerocactus	uncinatus var. wrightii	Cat-claw Cactus	NONE	NONE	frequent on western exposures - upper bajadas (WSMR species of concern)
CACTACEAE	Е	Mammillaria	wrightii var. wrightii	Wright's Pincushion Cactus	NONE	Plant taxa considered, but not included List 4	limestone substrate at middle to lower elevations
CACTACEAE	K	Neolloydia	intertexta var. dasyacantha	Pineapple Cactus	NONE	Plant taxa considered, but not included List 4	lower elevations (i.e., east Little San Nicholas Cyn.)
CACTACEAE	E	Sclerocactus	papyracanthus	Grama Grass Cactus	NONE	Plant taxa considered, but not included List 4	in alkali sacaton, burrograss, and grama grasslands lower elevations
CARYOPHYLLACEAE	E	Silene	plankii	Plank's Catchfly	NONE	Rare & Sensitive List 2	on limestone substrate near Ropes Spring and Upper Ash Canyon
FABACEAE	K	Astragalus	castetteri	Castetter's Milkvetch	NONE	Rare & Sensitive List 2	scattered throughout Refuge

LAMIACEAE	K	Hedeoma	pulcherrima	Mescalero Pennyroyal	NONE	Rare & Sensitive List 2	in riparian areas
LAMIACEAE	Е	Hedeoma	todsenii	Todsen's Pennyroyal	Endangered	Endangered List 1	expected on Refuge on steep north facing slopes in pinyon-juniper
LOASACEAE	Е	Mentzelia	perennis	Gypsum Blazing-star	NONE	Plant taxa considered, but not included List 4	open pinyon-juniper stands
POLYGALACEAE	E	Polygala	rimulicola var. mescalerorum	Mescalero Milkwort	Species of Concern	Endangered List 1	expected on Refuge; found on north facing slopes in Bear Canyon
PORTULACACEAE	K	Talinum	longipes	Long-stemmed Flame Flower	NONE	Rare & Sensitive List 2	expected on Refuge; found growing on limestone
SCROPHULARIACEAE	E	Penstemon	alamosensis	Alamo Beardtongue	Species of Concern	Rare & Sensitive List 2	expected on Refuge; found on north facing slopes in Bear Canyon
STERCULIACEAE	Е	Ayenia	microphylla	Little-leaf Ayenia	NONE	Plant taxa considered, but not included List 4	verified only in Lost Man Canyon

Appendix D Listed Fauna of San Andres NWR

Endangered Species of San Andres NWR

Federal and state listed fauna

Common Name	Scientific Name	Federal Status	New Mexico Status	
Desert Bighorn Sheep	Ovis canadensis ssp. mexicana	None	Endangered	
Fringed Myotis	Myotis thysanodes ssp. thysanodes	Species of concern	None	
Long-legged myotis Myotis volans ssp. interior		Species of concern	None	
Small-footed myotis Myotis ciliolabrus ssp.melanorhinus		Species of concern	None	
Western Townsend's Big-eared Bat	Plecotus townsendii ssp. pallescens	Species of concern	None	
Loggerhead Shrike	Lanius ludovicianus	Species of concern	None	
Costa's Hummingbird	Calypte costae	None	Threatened	
Gray Vireo	Vireo vicinior	None	Threatened	
Bell's Vireo	Vireo bellii	None	Threatened	
Texas Horned Lizard Phyrnosoma cornutum		Species of concern	None	

Appendix E Maps

New Mexico Natural Heritage Program Vegetation Map SAN ANDRES NWR Vegetation Classification Acacia Shrubland Creosotebush Shrubland Foothill-Montane Temperate Grasslands Fourwing Saltbush Shrubland Interior Chaparral Juniper Woodland Lowland Basin Grasslands Mesquite Shrubland Mimosa Shrubland Mixed Foothill-Piedmont Desert Grasslands Mixed Lowland Desert Scrub Montane Scrub Montane Valley Dune Woodland Piedmont Desert Grasslands Piedmont Temperate Grasslands Pinyon Pine Woodland Ponderosa Pine Forest Road Disturbance Tarbush Shrubland WSMR Locator SANWR Date: 8-05-98 ArcView GIS 3.0a **ITAM NRES-E STEWS** White Sands Missile Range **MAP #1** Kilometers

Desert Bighorn Sheep Habitat

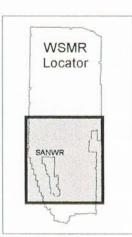


MAP #2

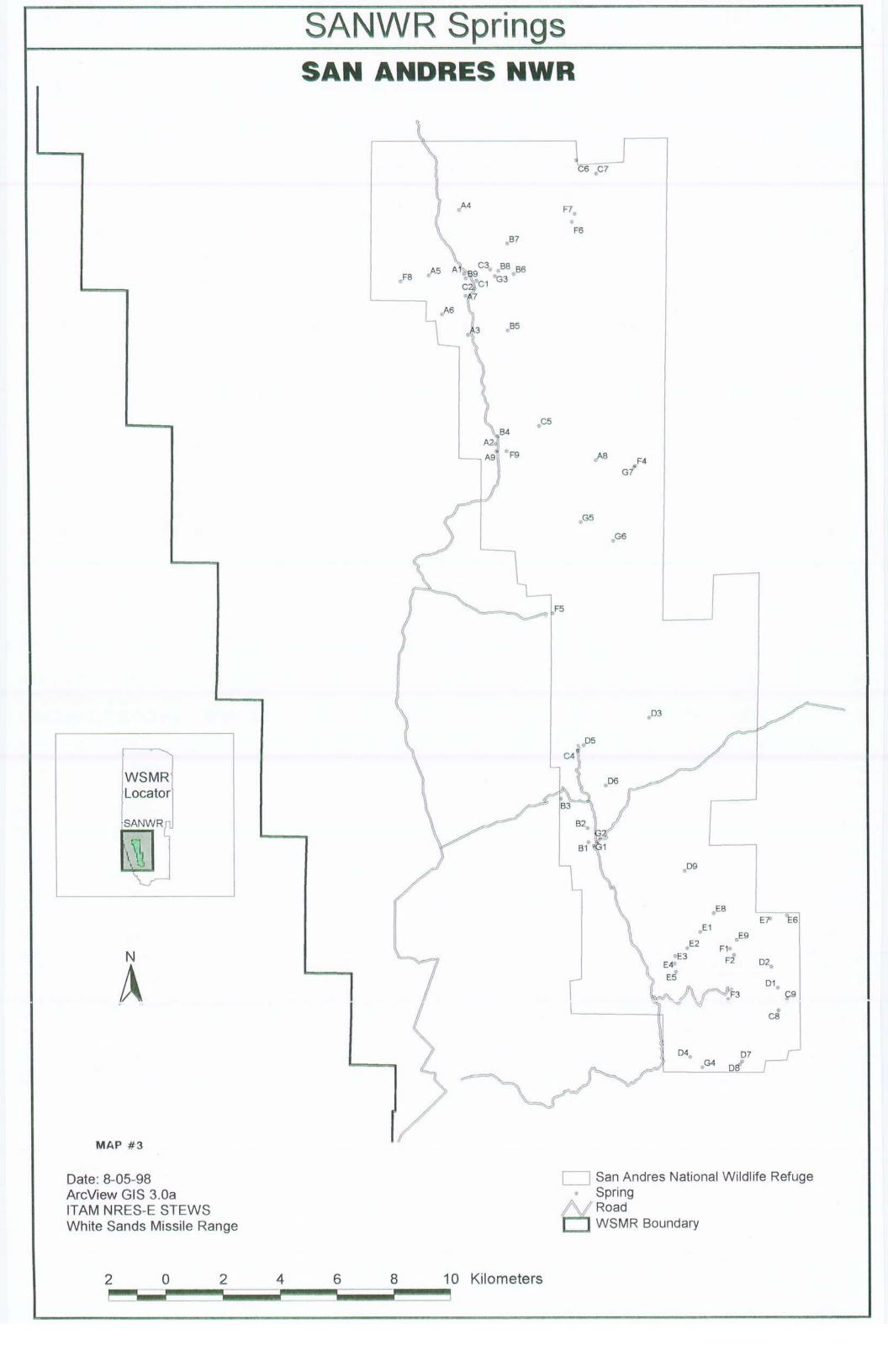
SAN ANDRES NWR

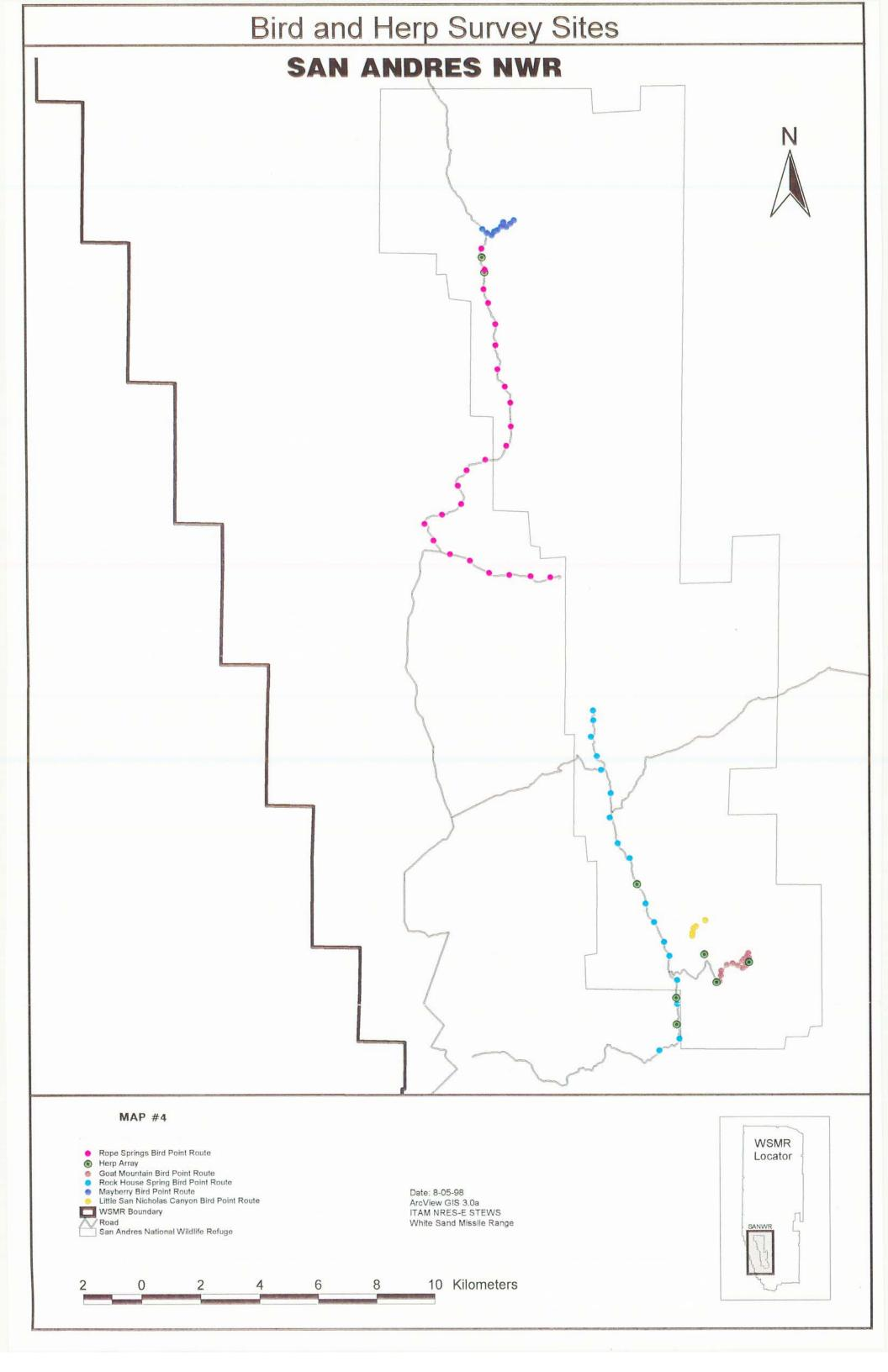


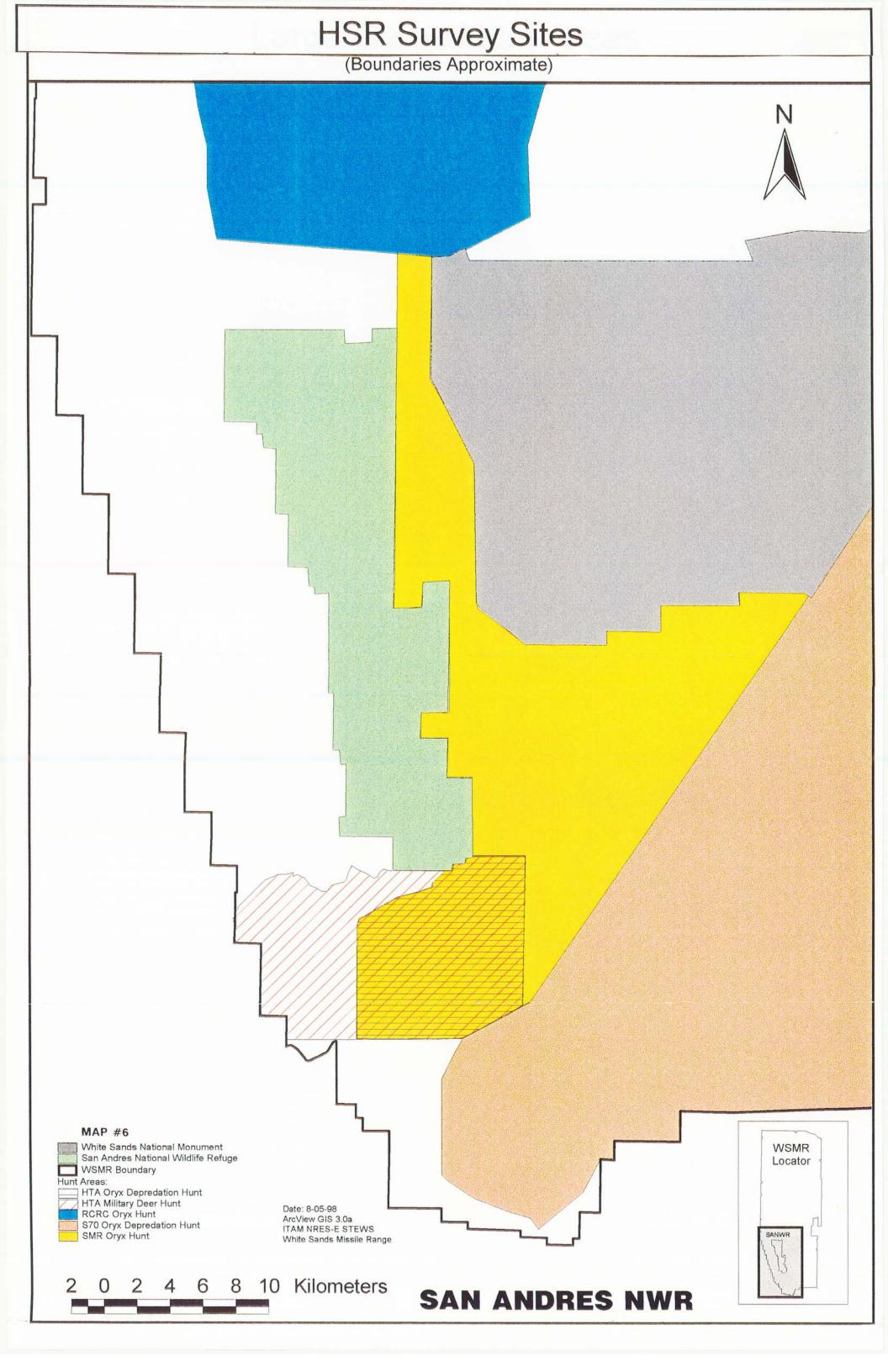
Date: 8-05-98 ArcView GIS 3.0a ITAM NRES-E STEWS White Sands Missile Range



2 0 2 4 6 8 10 Kilometers



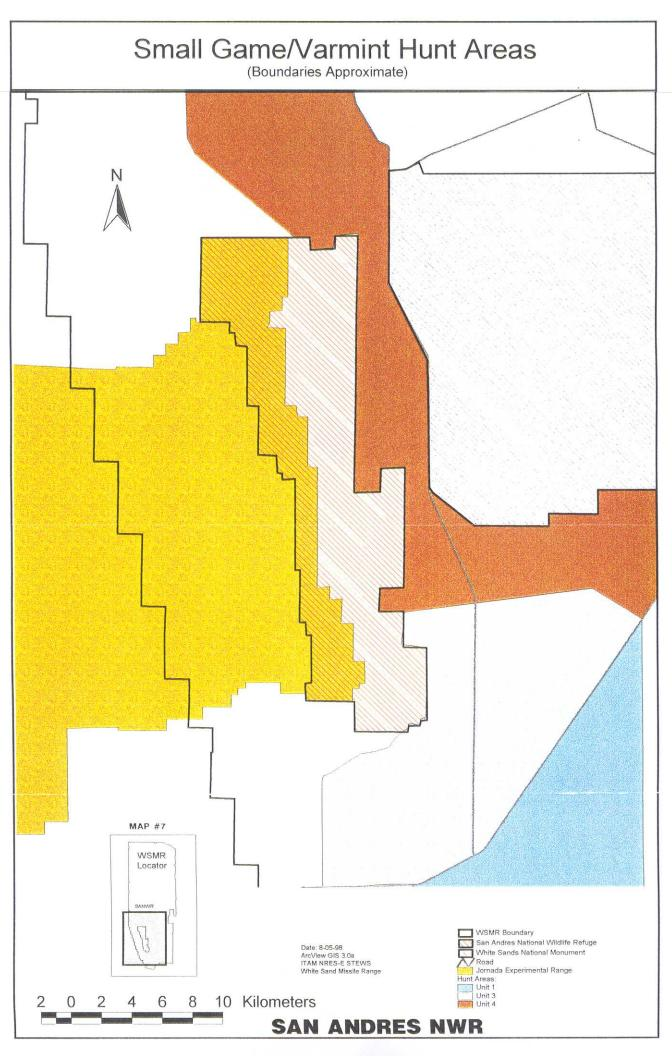


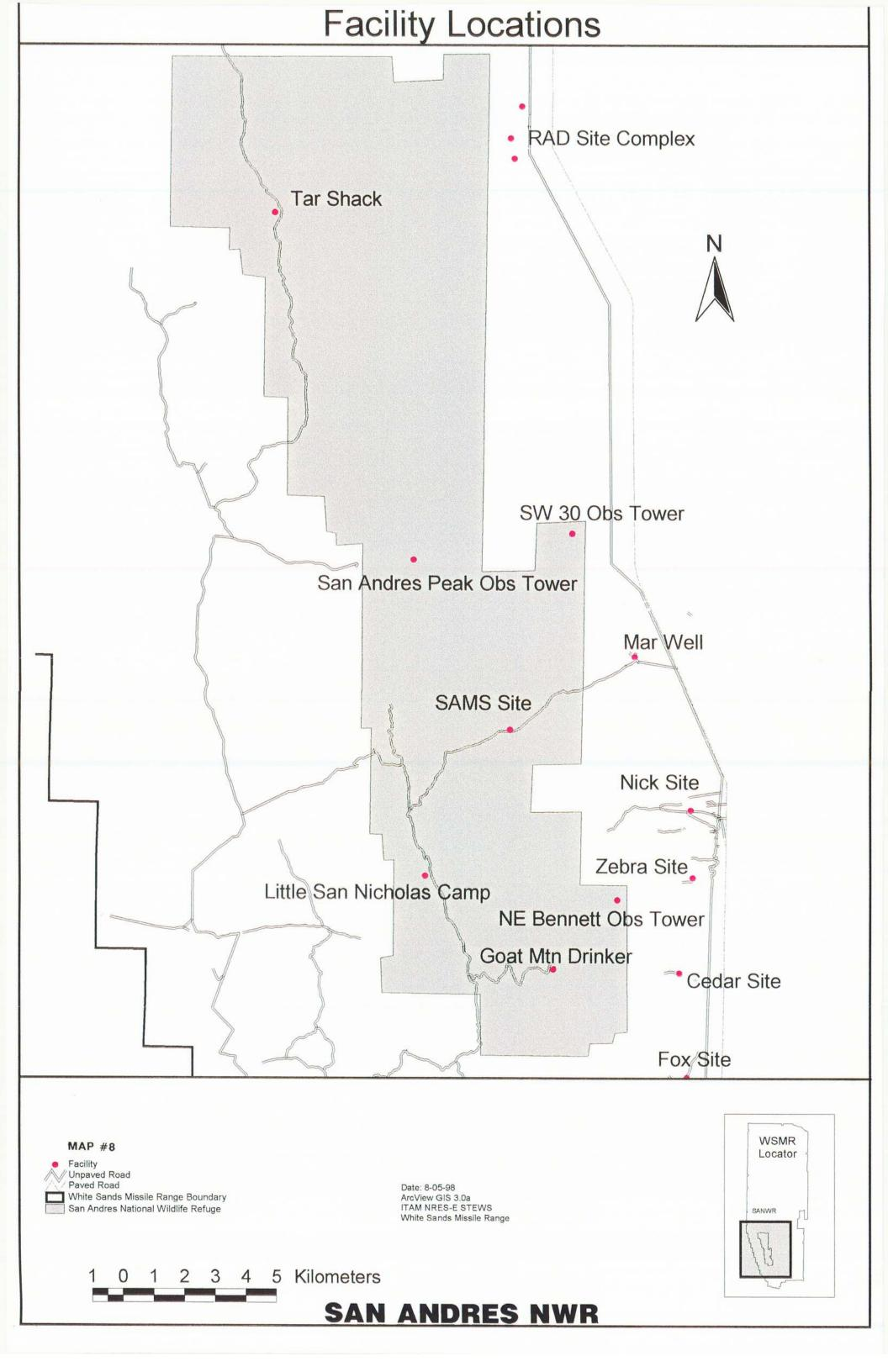


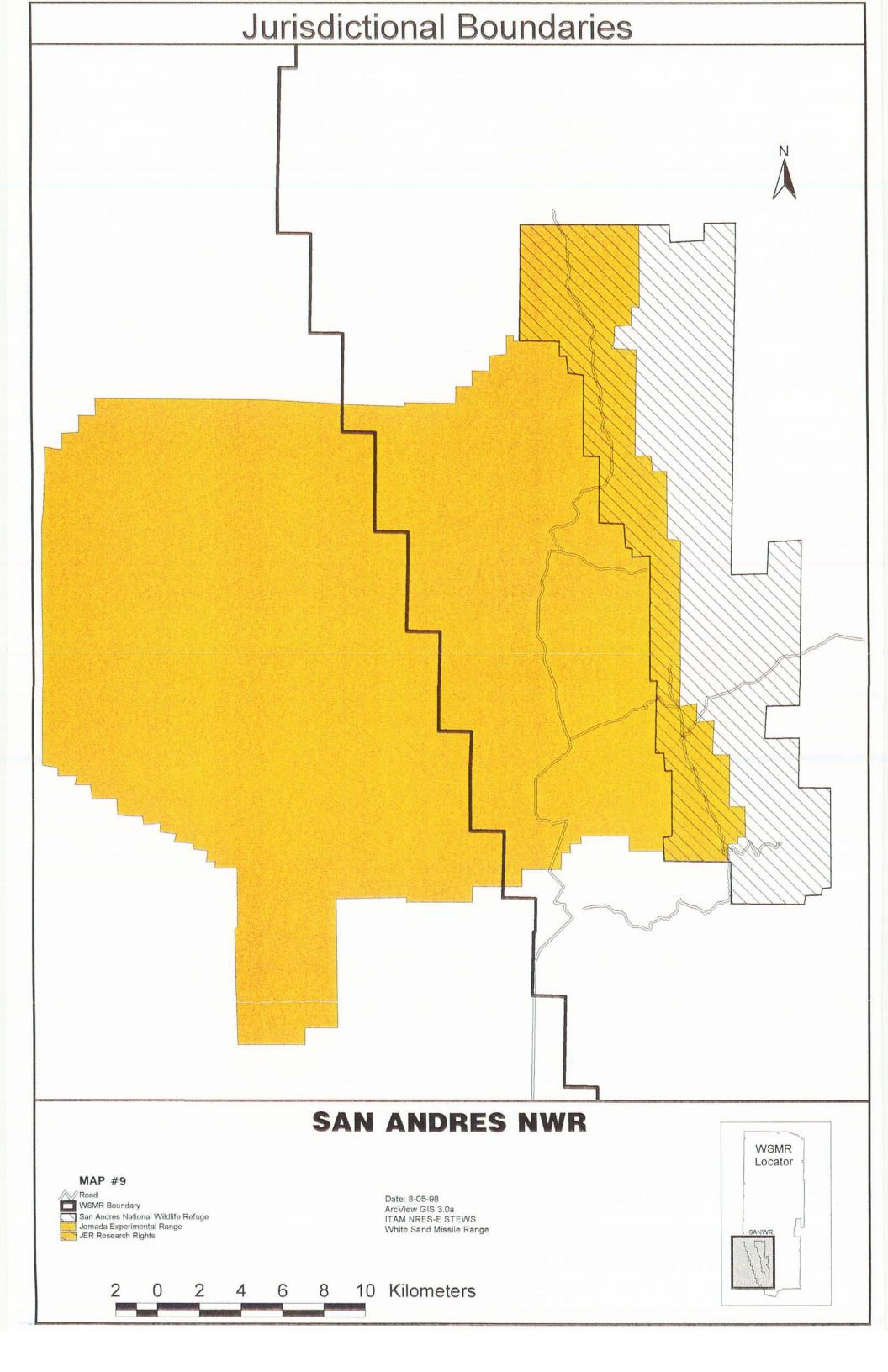
San Andres National Wildlife Refuge Springs Location Map Table.

				
Id Key	Study Name	Elevation	Easting	Northing
Al	J-4	5100	351088	3658468
A2	Lead Camp	5120	352147	3622415
A3	J-5;Deer Spring	5320	351214	3626294
A4	J-1	5420	350940	3630740
A5	Und	5260	349850	3628416
A6 .	J6	5320	350304	3627021
A 7	Und	0	351134	3627686
A8	KL 18	5140	355668	3621833
A9	Horse	5110	352174	3622159
Bl	Salt Canyon	5490	355336	3608270
B2	Salinas	<i>\$</i> 530	355311	3608774
В3	Витто	5530	354382	3609815
B4	Und	5085	352233	2622688
B5	Und - SA -1	5040	352610	3626450
В6	Crawford	4900	352839	3628463
B7	Unnamed	5240	352620	3629540
В8	Unnamed	4980	352299	3628578
В9	J3 .	5050	351150	3628309
Cl	San Andrecito	5040	351523	3628219
C2	Mayberry	5080	351461	3627950
C3	Unnamed	5140	352008	3628619
C4	Undoc	5600	355000	3611510
C5	San Andres	4960	353629	3623057
C6	KL14	5280	355072	3632495
C7	KL 17/Lizard Head/Bairds seep	5180	355763	3632027
C8	Bennett 1	6520	362000	3602295
С9	Bennett 2	6570	362300	3602700
DI	SA 2	6630	361984	3603097
D2	Ewe Skull	6570	361750	3603840
D3	Coyote 2	5320	357489	3612685
D4	Prosser	5270	358884	3600643
D5	Ash - Upper	5620	355191	3611710
D6	Ash - South	5280	355955	3610285

Id Key	Study Name	Elevation	Easting	Northing
D7	Faust	5720	360705	3600481
D8	Fossil	5280	360635	3600380
D9	Coyote #1	5600	358712	3607255
El	Unnamed	5200	359252	3605074
E2	Joe Taylor	5360	358796	3604505
E3	San Nicholas	5440	358374	3604220
E4	KL 20	5480	358530	3603958
E5	KL 19	5540	358400	3603670
E6	Unknown	6080	362300	365650
E7	Columbine	5360	361716	3605549
E8	Little San Nicholas	5070	359733	3605742
E9	Lower Goat	5690	360532	3604785
FI	Goat	5810	360296	3604483
F2	Upper Goat	6170	360441	3604253
F3	Red	6350	360235	3602690
F4	Dugout 1	5005	357053	3621640
F5	Ropes	5650	354114	3616387
F6	KL 16	5550	354906	3630310
F7	KL15	5440	355003	3630603
F8	J 2	0	348860	362820
F9	. 37	0	352540	3622160
G1	Unnamed Cottonwood	0	355530	3608140
G2	Unnamed Cottonwood	0	355760	3608400
G3	Unnamed Crawford	4970	352170	3628385
G4	. Mines by Prosser	0	359310	3600280
G5	White Rock 1	7000	355120	3619630
G6	White Rock 2	5760	356260	3618960
G7	Dugout 2	0	357010	3621590







Appendix F Refuge Operating Needs (RONS)

22521 San Andres NWR		им
Proj #: 97001 Type:	: NWR District: New	Mexico
ACTIVITY: 1) MONITORING	& STUDIES	
Surveys & Cens	suses	
MEASURES:1 new survey(s) will be conducted		
<u>50</u> % c	of effort will be off-refug	e
DESCRIPTION: A complete survey of the San Andres Mountains needs to be done on an annual basis for desert bighorn sheep. The survey needs to be conducted by helicopter and would require about 6 days to accomplish. The desert bighorn sheep is State-listed as endangered. This is the only indigenous population in the state. This species is an indicator of some significant changes within the San Andres Mountains ecosystem. At minimum, we need to know how many and where they are on an annual basis. This would also include doing ground surveys for verification of numbers.		
FUNDS & STAFF NEEDED:	Construction Operations Cost(\$000) Cost(\$000)	FTES
	Cost(\$000) Cost(\$000)	Needed
First Year:	<u>\$0</u> <u>\$30</u>	0.5
First Year: Subsequent N	<u>\$0</u> <u>\$30</u>	
Subsequent N	<u>\$0</u> <u>\$30</u>	0.5
Subsequent S OUTCOMES: ES WF OF OTTO THE STATE OF THE ST	\$0 \$30 Years: \$20 MB HEC IAF SDA RFW 0 25 0 0 0 CMP □ Record Second S	PED PRC TOT 0 0 100 very Plan ystem Goal/Plan
Subsequent S OUTCOMES: ES WF OF	\$0 \$30 Years: \$20 DMB HEC IAF SDA RFW 0 25 0 0 0 CMP	PED PRC TOT 0 0 100 very Plan ystem Goal/Plan
Subsequent S OUTCOMES: ES WF OF THE STATE OF THE SAN ANDRES NWR WAS E January 22, 1941 "for the wildlife resources." The was for management empha	SO \$30 Years: \$20 OMB HEC IAF SDA RFW 0 25 0 0 0 CMP	PED PRC TOT 0 0 100 very Plan ystem Goal/Plan l Mandate her 8646 dated ment of natural lishing the refuge p and their habitat.
Subsequent S OUTCOMES: ES WF OF THE STATE O	Years: \$20 Years: \$20 OMB HEC IAF SDA RFW O 25 0 0 0 0 CMP Record Goal/Objective Ecosy Step-down Mgmt Plan Legal established by Executive Ord ne conservation and development of the primary reason for established by executive ord ne primary reason for established on desert bighorn sheep as in grant state-listed endangered	O.5 O.3 PED PRC TOT O O 100 Very Plan ystem Goal/Plan I Mandate der 8646 dated ment of natural lishing the refuge o and their habitat. d, are a primary
Subsequent S OUTCOMES: ES WF OF THE STATE O	SO \$30 Years: \$20 OMB HEC IAF SDA RFW 0 25 0 0 0 CMP	O.5 O.3 PED PRC TOT O O 100 Very Plan ystem Goal/Plan I Mandate der 8646 dated ment of natural lishing the refuge o and their habitat. d, are a primary

22521 San Andres NWR	NM	
Proj #: 97002 Type: NWR	District:New Mexico	
	<u> </u>	
ACTIVITY: 1) MONITORING & STUDIES		
Surveys & Censuses		
MEASURES:1 new survey(s) will be conducted50 % of effort will be off-refuge		
DESCRIPTION:	_	
Since the desert mule deer is a pr	imary prey source for mountain lions	
8	to determine numbers, productivity	
the mule deer population in the Sa	and distribution. The "health" of	
significant effect on whether or n		
population may be more at risk fro	8.3	
	unting, there are other hunts held	
the San Andres Mtns. that could be	Q i	
species on the refuge.		
- 5		
	ion Operations FTEs	
PINING E GTARR NEFTED.	ion Operations FTEs O) Cost(\$000) Needed	
FUNDS & STAFF NEEDED: Cost (\$00	0) Cost(\$000) Needed \$0	
FUNDS & STAFF NEEDED: Cost (\$00	0) Cost(\$000) Needed	
FUNDS & STAFF NEEDED: Cost(\$00	0) Cost(\$000) Needed \$0	
FUNDS & STAFF NEEDED: Cost(\$00 First Year: Subsequent Years: OUTCOMES: ES WF OMB HEC 0 0 0 25	0) Cost(\$000) Needed \$0	
FUNDS & STAFF NEEDED: Cost(\$00 First Year: Subsequent Years: OUTCOMES: ES WF OMB HEC	0) Cost(\$000) Needed \$0	
FUNDS & STAFF NEEDED: Cost (\$000) First Year: Subsequent Years: OUTCOMES: ES WF OMB HEC 0 0 0 0 25 PLANNING LINK: Station CMP Station Goal/Object	0) Cost(\$000) Needed \$0	
FUNDS & STAFF NEEDED: Cost (\$00) First Year: Subsequent Years: OUTCOMES: ES WF OMB HEC 0 0 0 25 PLANNING LINK: Station CMP Station Goal/Object Station Step-down The refuge was established "for the	O) Cost(\$000) Needed \$0 \$20	
FUNDS & STAFF NEEDED: First Year: Subsequent Years: OUTCOMES: ES WF OMB HEC 0 0 0 0 25 PLANNING LINK: Station CMP Station Goal/Object The refuge was established "for the natural wildlife resources," includes	O) Cost(\$000) Needed S0	
FUNDS & STAFF NEEDED: First Year: Subsequent Years: OUTCOMES: ES WF OMB HEC 0 0 0 0 25 PLANNING LINK: Station CMP Station Goal/Object Station Step-down The refuge was established "for transmural wildlife resources," included the cosystem and its inhabitants. Multiple of the cosystem and its inhabitants.	Needed SO \$20 0.4 \$15 0.3 IAF SDA RFW PED PRC TOT 0 0 100 Recovery Plan tive Ecosystem Goal/Plan Mgmt Plan Legal Mandate The conservation and development of the ding ensuring the "health" of the ce deer are indicators of the health	
FUNDS & STAFF NEEDED: First Year: Subsequent Years: OUTCOMES: O O O O O O O O O O O O O	O) Cost(\$000) Needed S0	
FUNDS & STAFF NEEDED: First Year: Subsequent Years: OUTCOMES: ES WF OMB HEC 0 0 0 0 25 PLANNING LINK: Station CMP Station Goal/Object Station Step-down The refuge was established "for transmural wildlife resources," included the cosystem and its inhabitants. Multiple of the cosystem and its inhabitants.	O) Cost(\$000) Needed S0	
FUNDS & STAFF NEEDED: First Year: Subsequent Years: OUTCOMES: O O O O O O O O O O O O O	O) Cost(\$000) Needed S0	

22521 San Andres NWR	МИ	
Proj #: 97003 Type: NWR	District:New Mexico	
ACTIVITY: 1) MONITORING & STUDIES		
Surveys & Censuses	will be conducted	
MEASURES:1 new survey(s) will be conducted50 % of effort will be off-refuge		
DESCRIPTION:	_	
Since the mountain lion plays a sign	8	
ecosystem, an annual survey of them	-	
be done on the ground by setting up	ormation gathered during the 10-year	
mountain lion study that was just c		
effort.	J	
	××***	
Construction	on Operations FTEs	
FUNDS & STAFF NEEDED: Cost (\$000) Cost(\$000) Needed	
First Year:\$(and the transfer transfer are t	
Subsequent Years:	\$100_5	
OUTCOMES: ES WF OMB HEC 0 0 0 25	AF SDA RFW PED PRC TOT 0 0 100	
PLANNING LINK:□ Station CMP	Recovery Plan	
Station Goal/Object	ive Ecosystem Goal/Plan	
Station Step-down M	gmt Plan 🗖 Legal Mandate	
The Retuge was established "for the	conservation and development of	
natural wildlife resources", which	includes management efforts for the	
mountain lion. The mountain lion population and dynamics have a direct		
effect on the State-listed desert bighorn sheep. At a minimum, we need		
to know the relative numbers of lio	- 1	
Goal #5 supports the accomplishment	or this project.	
RANK - STATION: 5 DISTRICT: 99	g REGIONAL: 149 NATIONAL: 999	

22521 San Andres NWR	NM	
Proj #: 97004 Type: NWR	District: New Mexico	
	·	
ACTIVITY: 1) MONITORING & STUDIES		
Surveys & Censuses		
MEASURES: 8 new survey(s) will be conducted		
	ill be off-refuge	
DESCRIPTION: The refuge has not done a survey/ce	nsus for herptile species. This	
would be an effort to document all	herptile species on the refuge. A	
survey would be done with the use of		
	ne for 4-5 days at a time with the	
time of year. This project is impor		
	this area. We could then determine	
why the species occur in their resp	*	
contributes to the ecosystem.		
Constructi FUNDS & STAFF NEEDED:	on Operations FTEs	
Cost (\$000) Cost(\$000) Needed	
First Year:\$	••••••••••••••••••••••••••••••••••••••	
Subsequent Years:	<u> </u>	
OUTCOMES: ES WF OMB HEC 0 0 0 50	IAF SDA RFW PED PRC TOT 0 0 50 0 0 100	
PLANNING LINK: Station CMP	☐ Recovery Plan	
	ive Ecosystem Goal/Plan	
Station Step-down M	lgmt Plan □Legal Mandate	
The Reluge was established "for the conservation and development of		
natural wildlife resources". This includes herptile species, which are		
an integral part of the ecosystem. The U/MRG ecosystem Goal #5		
supports the accomplishment of this	project.	
W. Constant	***************************************	
RANK - STATION: 8 DISTRICT: 99	9 REGIONAL: 225 NATIONAL: 999	

22521 San Andres NWR	NM	
Proj #: 97005 Type: NWR	District:New Mexico	
ACTIVITY: 1) MONITORING & STUDIES		
Surveys & Censuses		
MEASURES: 3 new survey(s)		
10 % of effort wil	l be off-refuge	
DESCRIPTION: The refuge recently completed an int	ensive 3-year survey of all birds	
on the refuge. Now that the refuge h	as baseline data, the refuge needs	
to continue to monitor bird populati	ons that use the refuge. This woul	
give an indication as to the health	- X I	
populations. Transects used for the		
continue to be used for the annual s	2	
valuable information would be lost,	8	
birds discovered here that were not	previously known to occur here.	
PINING E CTAPP NEPHEN.	n Operations FTEs Cost(\$000) Needed	
First Year:\$0 Subsequent Years:	<u>\$2</u>	
Subsequent lears.	······································	
OUTCOMES: ES WE OMB HEC IN	AF SDA RFW PED PRC TOT	
PLANNING LINK: Station CMP	☐ Recovery Plan	
	ve KEcosystem Goal/Plan	
- -	mt Plan Legal Mandate	
The reruge was established "for the		
natural wildlife resources" which includes all bird species. The U/MRG		
Ecosystem Goal #2 refers to maintaining migratory bird populations at		
healthy and supportable levels. By doing annual surveys of migratory		
bird populations, we could contribute to the "maintenance" of them and		
their continued existence.		
RANK - STATION: 9 DISTRICT: 999	REGIONAL: 241 NATIONAL: 999	

22521 San Andres NWR	NM	
Proj #: 97006 Type: NWR	District:New Mexico	
ACTIVITY: 3) HABITAT MANAGEMENT		
Control Pest Plants		
MEASURES: 20 acres will be to		
1 species will be	targeted	
DESCRIPTION: Riparian areas of the refuge have been invaded by saltcedar (Tamarix		
pentandra). This exotic species is di	•	
ash, New Mexico olive and other veget	1.3	
effect on the species of wildlife occ	- X 1	
saltcedar will be cut and/or pulled o	X I	
herbicide treatment. All work will be	·	
remote and located in sensitive areas	•	
•	www.	
FUNDS & STAFF NEEDED: Cost(\$000)	-	
First Year: \$0	\$51.5	
Subsequent Years:		
Subsequent Tears.	***************************************	
OUTCOMES: ES WF OMB HEC IAI	F SDA RFW PED PRC TOT 0 25 0 0 100	
PLANNING LINK: Station CMP	Recovery Plan	
Station Goal/Objectiv		
Station Step-down Mgmt Plan Legal Mandate		
The refuge was established "for the c		
natural wildlife resources" which inc	· ·	
species. The U/MRG ecosystem Goal #3	2.	
in quality and quantity of riparian/wetland habitats by restoring, maintaining and enhancing species composition. Treatment and control		
of saltcedar would definitely support		
RANK - STATION: 10 DISTRICT: 999	REGIONAL: 270 NATIONAL: 999	

22521 San Andres NWR	ИМ	
Proj #: 97008 Type: NWR	District:New Mexico	
A CONTROL OF THE CONT		
ACTIVITY: 1) MONITORING & STUDIES		
Surveys & Censuses MEASURES:1 new survey(s) will be conducted		
50 % of effort v	· · · · · · · · · · · · · · · · · · ·	
DESCRIPTION: A small mammal species inventory i	s mooded for baseling data for the	
refuge and surrounding area. Some	š. i	
but is very piece-meal. This would	-	
identifying (to species), and repo	rting all small mammals within the	
2	ld include surveying/censusing bats	
and mapping their roosting sites (potential/known) i.e.caves/old mines	

Construct	ion Operations FTEs	
FINDS & STARR NEEDED.	0) Cost(\$000) Needed	
First Year:	\$0 \$40 1.0	
Subsequent Years:	<u> </u>	
OUTCOMES: ES WF OMB HEC	IAF SDA RFW PED PRC TOT 0 0 100	
	Danier Dien	
PLANNING LINK: ☐ Station CMP	☐ Recovery Plan tive	
	Mgmt Plan Legal Mandate	
The refuge was established "for the conservation and development of		
matural wildlife resources." The U/MRG ecosystem Goal #5 - "Protect,		
maintain, and restore upland terrestial communities at the landscape		
level" would support the accomplis	hment of this project.	
Name	· · · · · · · · · · · · · · · · · · ·	
RANK - STATION: 11 DISTRICT: 9	99 REGIONAL: 288 NATIONAL: 999	

22521 San Andres NWR	MM
Proj #: 97009 Type: NWR District: New	Mexico
ACTIVITY: 3) HABITAT MANAGEMENT	
Prescribed Burning MEASURES: 5000 acres will be burned	
MEASURES: 5000 acres will be burned 1 burn(s) will be conducted	·
DESCRIPTION:	
There is a need to evaluate habitat management on	the refuge,
especially in regards to vegetation changes i.e.	increase in growth of
woody plants. Fires have been strictly controlled	on the White Sands
Missile Range (WSMR) due to fears by the U.S. Arm	* -
wildfires. We think this has significantly changed	2.9
the refuge, as well as the lands of WSMR. An evaluation	8 1
as to the possible changes that have occurred in	- 1
and how that has affected the fauna and flora with	§ 1
has affected them). A prescribed fire program show	uld be instituted, as
Construction Onemations	
FUNDS & STAFF NEEDED: Construction Operations Construction Operations	FTES
FUNDS & STAFF NEEDED: Cost(\$000) Cost(\$000)	
FUNDS & STAFF NEEDED: Cost(\$000) Cost(\$000) First Year: \$0 \$30	
FUNDS & STAFF NEEDED: Cost(\$000) Cost(\$000)	
FUNDS & STAFF NEEDED: Cost(\$000) Cost(\$000) First Year: \$0 \$30	Needed
FUNDS & STAFF NEEDED: Cost(\$000) Cost(\$000) First Year: \$0 \$30 Subsequent Years: \$10 OUTCOMES: ES WF OMB HEC LAF SDA RFW 0 0 25 50 0 0 25	Needed
FUNDS & STAFF NEEDED: Cost(\$000) Cost(\$000) First Year: Subsequent Years: Subsequent Years: Subsequent Years: COST(\$000) Subsequent Years:	Needed PED PRC TOT 0 0 100
FUNDS & STAFF NEEDED: Cost(\$000) Cost(\$000) First Year: Subsequent Years: Subsequent Years: Subsequent Years: COST(\$000) Subsequent Years:	Needed PED PRC TOT 0 0 100 overy Plan system Goal/Plan
FUNDS & STAFF NEEDED: Cost(\$000) Cost(\$000) First Year: \$0 \$30 Subsequent Years: \$10 OUTCOMES: ES WF OMB HEC IAF SDA RFW 0 0 25 50 0 0 0 25 PLANNING LINK: Station CMP Rec	Needed PED PRC TOT 0 0 100 overy Plan system Goal/Plan al Mandate
FUNDS & STAFF NEEDED: Cost(\$000) Cost(\$000) First Year: Subsequent Years: Subsequent Years: Subsequent Years: OUTCOMES: ES WF OMB HEC LAF SDA RFW O 0 25 50 0 0 0 25 PLANNING LINK: Station CMP Station Goal/Objective Station Step-down Mgmt Plan Leg	Needed PED PRC TOT 0 0 100 overy Plan system Goal/Plan al Mandate and development of
FUNDS & STAFF NEEDED: Cost(\$000) Cost(\$000) First Year: Subsequent Years: Subsequent Years: Subsequent Years: OUTCOMES: ES WF OMB HEC LAF SDA RFW OUTCOMES: O 0 0 25 50 0 0 25 PLANNING LINK: Station CMP Rec Station Goal/Objective Station Step-down Mgmt Plan Leg The refuge was established for the conservation	Needed PED PRC TOT 0 0 100 overy Plan system Goal/Plan al Mandate and development of ires has changed the
FUNDS & STAFF NEEDED: Cost(\$000) Cost(\$000) First Year: Subsequent Years: Subsequent Years: Cost(\$000) Cost(\$000) Station Years: Subsequent Years: Subseque	Needed PED PRC TOT 0 0 100 overy Plan system Goal/Plan al Mandate and development of ires has changed the urred and setback the
FUNDS & STAFF NEEDED: First Year:	Needed PED PRC TOT 0 0 100 overy Plan system Goal/Plan al Mandate and development of ires has changed the urred and setback the ably changed the on the refuge. The
FUNDS & STAFF NEEDED: Cost(\$000) First Year: Subsequent Years: OUTCOMES: ES WF OMB HEC IAF SDA RFW OSSTATE PLANNING LINK: Station CMP Station Goal/Objective Station Step-down Mgmt Plan Leg The refuge was established "for the conservation natural wildlife resources." The control of wildfinatural process by which fires have naturally occuprowth of vegetation on the refuge. This has problem	Needed PED PRC TOT 0 0 100 overy Plan system Goal/Plan al Mandate and development of ires has changed the urred and setback the ably changed the on the refuge. The

	NM
22521 San Andres NWR Proj #: 97010 Type: NWR	District: New Mexico

ACTIVITY: 4) FISH & WILDLIFE MANA	CEMENT
Bird Banding	GENENI
MEASURES:0 waterfowl w	ill he handed
500 other birds	
DESCRIPTION:	
The refuge has recently completed	an intensive 3-year bird survey.
	ist-net birds, we are finding some
additional species. The refuge wi	\$
	mine where these birds come from and
- 8 ⁻	fuge/Service a more complete picture
-	the refuge and what time of year they
are using the refuge.	
99999000	
FUNDS & STAFF NEEDED.	tion Operations FTEs
Cost (\$0	00) Cost(\$000) Needed
First Year:	<u>\$0</u>
Subsequent Years:	<u> </u>
ES WE OMB HEC	TAF SDA REW PED PRC TOT
OUTCOMES: ES WF OMB HEC 50 25	IAF SDA RFW PED PRC TOT 0 0 100
	IAF SDA RFW PED PRC TOT 0 0 15 10 0 100
PLANNING LINK: Station CMP	IAF SDA RFW PED PRC TOT 0 0 15 10 0 100 ☐ Recovery Plan
PLANNING LINK:☐Station CMP Station Goal/Obje	ctive Ecosystem Goal/Plan
PLANNING LINK: Station CMP Station Goal/Obje Station Step-down	ctive Ecosystem Goal/Plan Mgmt Plan Legal Mandate
PLANNING LINK: Station CMP Station Goal/Obje Station Step-down The refuge was established "for the state of the state o	ctive Ecosystem Goal/Plan Mgmt Plan Legal Mandate he conservation and development of
PLANNING LINK: Station CMP Station Goal/Obje Station Step-down The refuge was established "for to natural wildlife resources." This	ctive Ecosystem Goal/Plan Mgmt Plan Legal Mandate he conservation and development of project supports the establishing
PLANNING LINK: Station CMP Station Goal/Obje Station Step-down The refuge was established "for to natural wildlife resources." This order of the refuge by providing	ctive Ecosystem Goal/Plan Mgmt Plan Legal Mandate he conservation and development of project supports the establishing necessary information for the
PLANNING LINK: Station CMP Station Goal/Obje Station Step-down The refuge was established "for to natural wildlife resources." This order of the refuge by providing conservation and development of natural of natural wildlife resources.	Mgmt Plan Legal Mandate he conservation and development of project supports the establishing necessary information for the atural wildlife resources. The U/MRG
PLANNING LINK: Station CMP Station Goal/Obje Station Step-down The refuge was established "for to natural wildlife resources." This order of the refuge by providing	Mgmt Plan Legal Mandate he conservation and development of project supports the establishing necessary information for the atural wildlife resources. The U/MRG
PLANNING LINK: Station CMP Station Goal/Obje Station Step-down The refuge was established "for to natural wildlife resources." This order of the refuge by providing conservation and development of natural of natural wildlife resources.	Mgmt Plan Legal Mandate he conservation and development of project supports the establishing necessary information for the atural wildlife resources. The U/MRG

2252	1 San Andres NWR	ИМ
Pro	j #:97011 Type: NWR	District:New Mexico
ACTI	VITY: 4) FISH & WILDLIFE MANAGEN	
	Predator & Exotic Control	
MEAS	URES:1 species will b	· · · · · · · · · · · · · · · · · · ·
חביכר	₽₽₽₽₽₽₽₽₽₽₽₽₽₽₽₽₽₽₽₽₽₽₽₽₽₽₽₽₽₽₽₽₽₽₽₽₽	
The	oryx (<i>Oryx gazella</i>) was introduc	2.2
X	, which borders the refuge. Since	· X 8
•	dary fence, the oryx have now mo	
2 -	ies that could be having some de	is unknown since no studies have
8		effects of the presence of oryx.
*		at include: parasites, interactions
¥	her big game, diseases, etc.	

<u> </u>	Construction	on Operations FTEs
FUND	S & STAFF NEEDED: Cost(\$000)	Cost(\$000) Needed
	First Year:\$0	\$301.0
•	Subsequent Years:	\$301.0.
OUTC	OMES: ES WF OMB HEC I	AF SDA RFW PED PRC TOT 0 0 100
PLAN	NING LINK: Station CMP	☐ Recovery Plan
	Station Goal/Object:	ive Ecosystem Goal/Plan
	-	gmt Plan Legal Mandate
1 3		or the conservation and development
		is apparent that by accomplishing
		iding by its establishing order.
8		d 8 support the accomplishment of
	project.	were
	CMARTON DIGRETOR	PECTONAL 227 NATIONAL 000
KWN	-3 midikici: 99	REGIONAL: 337 NATIONAL: 999

22521 San Andres NWR	NM
Proj #: 97012 Type: NWR Distri	ct:New Mexico
ACTIVITY: 5) COORDINATION ACTIVITIES	
Interagency Coordination	
MEASURES: 16 issue(s) will be coord	linated
(no second measure)	
DESCRIPTION: Since the refuge is the only Fish and Wildl	ife Service office in this
part of the state, it is considered by the	- 01
be the representative of the Service for all	l issues. We have to
coordinate with federal agencies such as the	2 1
of Land Management, U.S.Bureau of Reclamation	ž I
Natural Resources Conservation Service, Anim	
Agricultural Research Service, NASA, National agencies that we deal with include: New Mexiculture and the service of the servi	2
State Univ., State Land Office, etc.	les dame a 115m, new mentes
	DMD
FUNDS & STAFF NEEDED: Construction Opera Construction Opera Cost(\$000) Cost(\$000)	
First Year: \$0	\$2 <u>0.0</u>
Subsequent Years:	\$2 0.0
OUTCOMES: ES WF OMB HEC LAF SDA	RFW PED PRC TOT 20 5 0 100
Distance CMD	☐Recovery Plan
PLANNING LINK: ☐ Station CMP Station Goal/Objective	☑ Ecosystem Goal/Plan
_ Station Step-down Mgmt Plan	
The refuge was established "for the conserv	
natural wildlife resources" which includes	N i
agencies and groups as to projects/operatio	
management. The U/MRG Ecosystem Goals suppo	rt the accomplishment of
this project.	·
RANK - STATION: 15 DISTRICT: 999 REGI	ONAL: 345 NATIONAL: 999

22521 San Andres NWR NM	
Proj #: 97013 Type: NWR District: New Mexico	*****
ACTIVITY: 6) RESOURCE PROTECTION	
Wildfire Preparedness	
MEASURES: 2 fire(s) expected on-refuge 5 fire(s) expected near refuge	
DESCRIPTION: Dependent upon the type of year we have, relative to precipitation,	Έħį́e
refuge has had wildfires in the past that have not received priority	3 1
due to surrounding land fires. Priority for attacking/fighting fires	ž.
on the WSMR lands due to the presence of facilities/equipment. However the refuge also has facilities that need to be protected in the ever	ž.
of a wildfire. Also included in this project would be the maintenance	3
of refuge roads that would serve as fire breaks.	***************************************
Construction Operations FTEs	
FUNDS & STAFF NEEDED: Cost(\$000) Cost(\$000) Needed	
FINDS & STARR NEEDED.	_
FUNDS & STAFF NEEDED: Cost(\$000) Cost(\$000) Needed	_
FUNDS & STAFF NEEDED: Cost(\$000) Cost(\$000) Needed First Year: \$0 \$10 0.0	
FUNDS & STAFF NEEDED: Cost(\$000) Cost(\$000) Needed First Year: \$0 \$10 0.0 Subsequent Years: \$5 0.0	
FUNDS & STAFF NEEDED: Cost(\$000) Cost(\$000) Needed First Year: \$0 \$10 0.0 Subsequent Years: \$5 0.0 OUTCOMES: ES WF OMB HEC IAF SDA RFW PED PRC TOT 0 0 25 50 0 0 25 0 0 100 PLANNING LINK: Station CMP Recovery Plan Station Goal/Objective Ecosystem Goal/Plan	
FUNDS & STAFF NEEDED: Cost(\$000) Cost(\$000) Needed First Year: SUBsequent Years: OUTCOMES: ES WF OMB HEC LAF SDA RFW PED PRC TOT OF ONE O	
FUNDS & STAFF NEEDED: Cost(\$000) Cost(\$000) Needed First Year: \$0 \$10 \$0.0 Subsequent Years: \$5 \$5 \$0.0 COUTCOMES: ES WF OMB HEC IAF SDA RFW PED PRC TOT 0 100 PLANNING LINK: Station CMP Recovery Plan Station Goal/Objective Ecosystem Goal/Plan Station Step-down Mgmt Plan Legal Mandate The refuge was established "for the conservation and development of	***************************************
FUNDS & STAFF NEEDED: Cost(\$000) Cost(\$000) Needed First Year: SUBsequent Years: OUTCOMES: ES WF OMB HEC LAF SDA RFW PED PRC TOT OF ONE O	The state of the s
FUNDS & STAFF NEEDED: Cost(\$000) Cost(\$000) Needed First Year: \$0 \$10 0.0 Subsequent Years: \$5 0.0 OUTCOMES: ES WF OMB HEC IAF SDA RFW PED PRC TOT 0 0 25 50 0 0 0 100 PLANNING LINK: Station CMP Recovery Plan Station Goal/Objective Ecosystem Goal/Plan Station Step-down Mgmt Plan Legal Mandate The refuge was established "for the conservation and development of natural wildlife resources" which includes managing habitat with	
FUNDS & STAFF NEEDED: Cost(\$000) Cost(\$000) Needed First Year: S0 Subsequent Years: S5 O.0 OUTCOMES: ES WF OMB HEC 1AF SDA RFW PED PRC TOT O 100 PLANNING LINK: Station CMP Recovery Plan Station Goal/Objective Ecosystem Goal/Plan Station Step-down Mgmt Plan Legal Mandate The refuge was established "for the conservation and development of natural wildlife resources" which includes managing habitat with prescribed fire, if necessary. The U/MRG Ecosystem Goal #1, 3, and 5	
FUNDS & STAFF NEEDED: Cost(\$000) Cost(\$000) Needed First Year: S0 Subsequent Years: S5 O.0 OUTCOMES: ES WF OMB HEC 1AF SDA RFW PED PRC TOT O 100 PLANNING LINK: Station CMP Recovery Plan Station Goal/Objective Ecosystem Goal/Plan Station Step-down Mgmt Plan Legal Mandate The refuge was established "for the conservation and development of natural wildlife resources" which includes managing habitat with prescribed fire, if necessary. The U/MRG Ecosystem Goal #1, 3, and 5	

22521 San Andres NWR	МИ
Proj #: 97014 Type: NWR	District:New Mexico
ACTIVITY: 8) PUBLIC EDUCATION & RECRE	ATION
Outreach	
MEASURES: 50000 people will be a	· · · · · · · · · · · · · · · · · · ·
2 special event(s) DESCRIPTION:	Will be nosted
Since the refuge is not open to the p	
means of outreach be employed that wo	2 1
and not require an exhorbitant amount	¥ I
maintain. A kiosk is currently planne	-
parking area on State Hwy. 70. The se	
involve the construction of agency spontage (exterior). This would provide an opposite the construction of agency spontage and construction of agency spontage (exterior).	
Service/Refuge to the public. This are	
during missile testing roadblocks and	8
FUNDS & STAFF NEEDED: Cost(\$000)	Operations FTEs Cost(\$000) Needed
First Year: \$10	<u> </u>
Subsequent Years:	\$1 0.0
OUTCOMES: ES WF OMB HEC IAI	SDA RFW PED PRC TOT 0 25 15 0 100
PLANNING LINK:□ Station CMP	Recovery Plan
Station Goal/Objectiv	
Station Step-down Mgm	t Plan Legal Mandate
The refuge was established "for the c	š
natural wildlife resources" which inc	i de la companya de
natural resources for the public. The	U/MRG Ecosystem Goal #6 supports
the accomplishment of this project.	
RANK - STATION: 17 DISTRICT: 999	REGIONAL: 373 NATIONAL: 999

22521 San Andres NWR	NM
Proj #: 97015 Type: NWR	District: New Mexico
ACTIVITY: 9) PLANNING & ADMINISTRATI	ON
Comprehensive Management	Planning
MEASURES: 100 % of a CMP will	_
1 station(s) will	l be included
DESCRIPTION: The refuge has never undergone a com	prehensive management planning
effort. Since the refuge does not ha	
grazing program, and is not accessib	_ *1
planning effort would not require as	3 1
However, we would have to deal with	the Dept. of Defense and the
Agricultural Research Service, due t	o previous and current land
management restrictions, which could	-
comprehensive management plan is nec	3
a course/focus for management of the	refuge.
FUNDS & STAFF NEEDED: Construction	n Operations FTEs
Cost (\$000)	Cost(\$000) Needed
First Year:\$0	<u>\$50</u> <u>1.0</u>
Subsequent Years:	\$11.0.
OUTCOMES: ES WF OMB HEC I	AF SDA RFW PED PRC TOT 0 25 10 0 100
PLANNING LINK: Station CMP	☐ Recovery Plan
	ve ZEcosystem Goal/Plan
_ Station Step-down Mg	mt Plan 🗖 Legal Mandate
The refuge was established "for the	conservation and development of
natural wildlife resources" which in	cludes planning for the management
of natural resources. The U/MRG Ecos	ystem goals support the
accomplishment of this project.	
RANK - STATION: 7 DISTRICT: 999	REGIONAL: 191 NATIONAL: 999

22521 San Andres NWR	ИМ
Proj #: 97016 Type: NWR	District:New Mexico
A CONTROL OF DATABATING C. ADMINISTRATION OF	TON
ACTIVITY: 9) PLANNING & ADMINISTRAT. General Administration	ION .
MEASURES: (no first meas	sure)
(no second mea	isure)
DESCRIPTION: General administration of the refug	e takes a lot of time. money and
effort to accomplish. Especially who	♦
(2) to run a refuge: administrative	8
facilities/equipment maintenance, 1	
(local/region/international), and p	
accomplished. As far as most people Fish and Wildlife Service.	(and agencies), the reluge <u>is the</u>
FISH and WITUITE SELVICE.	
•	
Constructi	on Operations FTEs
FUNDS & STAFF NEEDED: Cost (\$000) Cost(\$000) Needed
First Year: \$	200\$2004.0
Subsequent Years:	<u>\$200</u> <u>4.0</u>
OUTCOMES: ES WF OMB HEC 15 0 25 25	TAF SDA RFW PED PRC TOT 0 0 25 10 0 100
PLANNING LINK: Station CMP	☐ Recovery Plan
Station Goal/Object	ive Ecosystem Goal/Plan
-	gmt PlanLegal Mandate
The refuge was established "for the	χ
natural wildlife resources" which r	Ÿ .
effectively and efficiently. The U/accomplishment of this project.	ING MCOBYSCEM GOOTS SUPPORT CHE
e de la companya de l	en e
RANK - STATION: 3 DISTRICT: 99	9 REGIONAL: 79 NATIONAL: 999

22521 San Andres NWR	NM
Proj #: 97017 Type: NWR District: New Mexi	CO
ACTIVITY: 1) MONITORING & STUDIES	
Studies & Investigations	
MEASURES: 1 new study(ies) will be conducted	
0 % of effort will be off-refuge	,
DESCRIPTION: Air quality is an unknown in the area of the refuge and	is a
contributing factor as the health of the ecosystem. With	X I
growth in the El Paso, TX/Juarez, Mexico/Las Cruces, NM	8
quality is getting worse. We need to get some baseline	2.1
Andres Mtns. to see if changes in the future can be att	3 1
quality. Changes in air quality could affect the growth	
which could affect the occurrence of certain species in Mountains.	tile san Andrea
##Ouncaling.	30007007
Construction Operations F	TEs
PINNIC C CYNER NEFDFD.	eded
First Year: \$30 \$25	1.0
Subsequent Years: \$25	1.0
OUTCOMES: ES WF OMB HEC LAF SDA RFW PEI	PRC TOT
PLANNING LINK:☐ Station CMP ☐ Recovery	Plan
	n Goal/Plan
☐ Station Step-down Mgmt Plan ☐ Legal Mar	ndate
The refuge was established "for the conservation and de	•
matural wildlife resources" which includes determining	
the refuge. The U/MRG Ecosystem goals support the accomp	mprisument or
this project.	

RANK - STATION: 6 DISTRICT: 999 REGIONAL: 165	NATIONAL: 999

22521 San Andres NWR

NM

HQ:

Proj #: 97018

Type: NWR

District: New Mexico

ACTIVITY: PUBLIC EDUCATION & RECREATION

7.a. Provide Visitor Services

BUDGET CATEGORY: People

MEASURES:

500,000 new visitors will be served

O existing visitors will be served

TITLE: Construction of new visitor center with other cooperative

DESCRIPTION:

A visitor center should be built in Las Cruces on Interstate 10. This would provide a major outreach effort for the Fish & Wildlife Service, since there are no USFWS facilities along Interstate 10 in the entire southwestern U.S. and possibly the entire I-10 system. The visitor center could also serve as a link between U.S. and Mexico efforts, serving as an administrative office for personnel from both countries that are working on wildlife/habitat related studies.

FUNDS NEEDED (\$1000s):	One-Time	Recurring Base	First Year Need
Construction Costs	\$500,000	•	\$500,000
O&M: Persennel Costs Equipment/Facility Cost Contracts/Services Miscellaneous Costs TOTAL O&M Costs	<u>\$10</u>		<u>\$51</u>
PERMANENT STAFF NEEDED (FTEs):		Number (1/10s)	
Managers	tion	• • • • • • • • • • • • • • • • • • • •	\$11 \$0 \$0 \$0 \$0 \$0 \$0 \$0

22521 San Andres NWR

HQ:

Proj #: 98001 Type: NWR District: New Mexico

ACTIVITY: MONITORING & STUDIES

1.a.Surveys & Censuses

BUDGET CATEGORY: Wildlife

MEASURES:

1 wildlife surveys will be conducted

1 habitat surveys will be conducted

50 % of survey will be off-refuge

The state of the s

TITLE: Restoration of Desert Bighorn Sheep Population

DESCRIPTION:

The desert bighorn sheep population within the San Andres Mountains and the San Andres National Wildlife Refuge has declined precipitously to near extinction. This was the last indigenous population of desert bighorn sheep within the state. We are now proposing to restore the population of sheep by doing habitat modification and then augmenting the population with sheep from the State's Red Rock facility. This will require constructing a holding pen (< 1 acre) at the San Nicholas Camp site; helicopter time; purchase of radio collars; and hiring of a bio-tech to monitor the sheep while they are penned and to monitor sheep while in the field.

FUNDS NEEDED (\$1000s):	One-Time	Recurring Base	First Year Need
Construction Costs	•	•	
O&M: Personnel Costs Equipment/Facility Cost Contracts/Services	\$20	<u>\$30</u>	
Miscellaneous Costs TOTAL O&M Costs			<u>\$56</u>
PERMANENT STAFF NEEDED (FTEs):		Number (1/10s)	
Managers		• • • • • • • • • • • • • • • • • • • •	<u>\$0</u>
Biologists		1.0	\$30
Resource Specialists		• • • • • • • • • • • • • • • • • • • •	<u>\$0</u>
Education/Recreation Staff			<u>\$0</u>
Law Enforcement		• • • • • • • • • • • • • • • • • • • •	\$0
Clerical/Administrative		• • • • • • • • • • • • • • • • • • • •	<u>\$0</u>
Maintenance/Equipment Oper	ation	• • • • • • • • • • • • • • • • • • • •	<u>\$0</u>
TOTAL FTEs Needed			

22521 San Andres NWR

NM

HQ:

Proj #: 98002

Type: NWR

District: New Mexico

ACTIVITY: MONITORING & STUDIES

1.b. Studies & Investigations

BUDGET CATEGORY: Wildlife

MEASURES:

1 studies will be conducted

25 % of effort will be off-refuge

TITLE: Scabies mite cross transmission re: desert bighorn sheep & deer

DESCRIPTION:

The desert bighorn sheep is State-listed endangered. They have declined precipitously to near extinction within the San Andres Mountains. The initial cause was scabies mite, but other additive factors has included predation, drought, and no production. What is not known: Where did the scabies come from? Why did it become so virulent? Are there other hosts? Is there a transfer of mites between desert mule deer and desert bighorn sheep? What role does the habitat play? At this point in time, it is critical to know whether the mite is transmitted from deer to sheep. This would determine future management options for the desert bighorn sheep.

FUNDS NEEDED (\$1000s):	One-Time	Recurring Base	First Year Need
Construction Costs	\$80		\$80
O&M: Personnel Costs Equipment/Facility Cost		<u> </u>	
Contracts/Services	\$80	\$50	
Miscellaneous Costs TOTAL O&M Costs	\$80	<u> </u>	\$140
PERMANENT STAFF NEEDED (FTEs):		Number (1/10s)	FTE Cost
Managers			\$0
Biologists		0.2	<u>\$11</u>
Resource Specialists			<u>\$0</u>
Education/Recreation Staff.		* * * * * * * *************************	\$0
Law Enforcement			<u>\$0</u>
Clerical/Administrative			<u>\$0</u>
Maintenance/Equipment Opera	tion	0 0 0 0 0 0 ddggggggggggg	<u>\$0</u>
TOTAL FTEs Needed			\$11

22521 San Andres NWR NM

HQ:

Proj #: 98003 Type: NWR District: New Mexico

ACTIVITY: PLANNING & ADMINISTRATION

8.b General Administration

BUDGET CATEGORY: Gen. Admin

MEASURES:

1

TITLE: Construction of New Administrative Office

DESCRIPTION:

The Refuge is currently undergoing a change in complexity and growth in staff. The current office can only accommodate 3 personnel. A new office is needed to be able to effectively and efficiently accomplish the needed work required to manage the Refuge. An office is required that can house 5 personnel with a library/conference room, restrooms, and small visitor reception area.

	FUNDS NEEDED (\$1000s):	One-Time	Recurring Base	First Year Need
	Construction Costs	\$250	•	\$250
	O&M: Personnel Costs Equipment/Facility Cost Contracts/Services Miscellaneous Costs TOTAL O&M Costs	\$20	<u>\$31</u> = \$31	\$51
_	PERMANENT STAFF NEEDED (FTEs):		Number (1/10s)	FTE
	Managers	tion		\$11 \$0 \$0 \$0 \$0 \$0 \$0 \$0

Appendix G
Proposed Staffing Chart

Proposed Staffing

Bolding denotes positions not currently authorized.

- Refuge Manager GS-12 PFT
- Refuge Operation Specialist/international Affairs GS-11 PFT Administrative Assistant GS-4 PFT
- Wildlife Biologist GS-11 PFT
- Maintenance Worker WG-7 PFT

San Andres NWR Proposed Staffing

Bolded Box Denotes Positions Not Currently Authorized

Refuge Manager GS-12

Wildlife Biologist GS-11 Administrative Assistant GS-4

Maintenance Worker WG-7 Refuge Operation Specialist International Affairs GS-11

U.S. FISH AND WILDLIFE SERVICE ENVIRONMENTAL ACTION MEMORANDUM

Within the spirit and intent of the Council on Environmental Quality's regulations for implementing the National Environmental Policy Act (NEPA) and other statutes, orders, and policies that protect fish and wildlife resources, I have established the following administrative record and have determined that the action of approval of the proposals reflected in the San Andres National Wildlife Refuge Comprehensive Conservation Plan and in the proposed management framework alternative in the attached Environmental Assessment:

proposed manage	ement transework anemative in the attached Environmental Assessment.				
	is a categorical exclusion as provided by 516 DM 6 Appendix 1 section B(4). No further documentation will be made.				
X	is found not to have significant environmental effects as determined by the attached Environmental Assessment and Finding of No Significant Impact.				
	is found to have special environmental conditions as described in the attached Environmental Assessment. The attached Finding of No Significant Impact will not be final nor any actions taken pending a 30 day period for public review (40 CFR 1501.4(e)(2)).				
	is found to have significant effects, and therefore a "notice of Intent" will be published in the Federal Register to prepare an Environmental Impact Statement before the project is considered further.				
	is denied because of environmental damage, Service policy, or mandate.				
	is an emergency situation. Only those actions necessary to control the immediate impacts of the emergency will be taken. Other related actions remain subject to NEPA review.				
Other supporting documents: Finding of No Significant Impact, San Andres NWR Comprehensive Conservation Plan and Environmental Assessment					
	affin & askell 9/28/48				
Director Regional Director Date					
(1) /om	/SM 9/24/98				
Initiator	Date '				
(2) /om	accone 9/24/98				
Geographic ARD AZ/ NM Date					
(3) (1 must	Call 9/25/98				
NEPA Coordi	nator/ Region 2 Date /				

Finding of No Significant Impact

Comprehensive Conservation Plan and Environmental Assessment for San Andres National Wildlife Refuge

The U.S. Fish and Wildlife Service has developed a Comprehensive Conservation Plan (CCP) and Environmental Assessment (EA) for the San Andres National Wildlife Refuge. Through a program of consultation and public involvement, the Service has outlined the various problems and opportunities (i.e., issues) confronting the refuge. The CCP and EA outlines these issues and how the Service intends to address them over the next 10 to 20 years.

Approval of this CCP constitutes the definition of appropriate management approaches and establishment of refuge goals, objectives and strategies leading to the achievement of the refuge's purposes and mission of the National Wildlife Refuge System. The CCP formalizes six goals which will result in: (1) Restoration, enhancement, and protection of biological diversity, land, wildlife and habitat; (2) Protection of archeological and cultural resources; (3) Provision of increased wildlife education and interpretation initiatives; (4) Strengthening and maintenance of effective relationships with other governmental agencies and stakeholders; (5) Improvements to refuge staffing and funding. Approval of the CCP establishes a management program inclusive of the following objectives:

- Enhancing refuge baseline biological data collection;
- Establishing and protecting an augmentable scabies free desert bighorn population;
- Reducing and eliminating non-native plant and animal species:
- Implementing cost effective fire management strategies for habitat protection and enhancement;
- Continuing cultural resource inventory and monitoring efforts;
- Continuing effective educational outreach;
- Improving coordination efforts with other agencies and stakeholders; and,
- Improving use of internal budgetary reporting mechanisms to achieve effecting staffing and facilities levels.

In order to achieve the objectives, the CCP establishes the following strategies:

- Continue herpetofauna surveys;
- Continue to mist net and band neotropical migratory birds;
- Conduct point count surveys of neotropical migratory birds;
- Conduct small mammals surveys to improve baseline data;
- Conduct annual mule deer and mountain lion surveys to determine population trends and effects on bighorn sheep habitat;
- Continue cooperative efforts with WSMR regarding Land Condition Trend

Analysis program transects;

- Gather air quality data from air quality stations on the refuge;
- Participate with New Mexico Department of Game and Fish in efforts to transplant and track radio collared sentinel rams;
- Conduct and promote research on scabies mite in the San Andres Mountains;
- Determine effects of ungulate encroachment and consider establishment of special depredation hunts,
- Reduce salt cedar refuge-wide by at least 20% using various methods of extraction;
- Develop prescribe burn proposals for portions of Bennett Mountain, Black Brushy Mountain and San Andres Mountain approximately 5,000 acres);
- Monitor and evaluate effects of burning strategies;
- Engage in public outreach to foster better understandings of refuge fire management efforts;
- Conduct Global Positioning System (GPS) survey of known archeological and historic sites;
- Construct shelters for historical sites in jeopardy from natural degradation;
- Participate in cooperative effort with state and federal agencies to establish an off site visitor center that would emphasize refuge resources and those of other jurisdictions;
- Construct an information kiosk and associated interpretive information at the San Augustine Pass parking area;
- Improve interagency coordinating efforts; and,
- Secure needed staffing, funding, and facilities to assist in the implementation efforts to achieve plan goals and objectives.

Based on a review and evaluation of the information contained in the CCP and EA, I have determined that the approval of the individual or cumulative approaches reflected in the Proposed Alternative and CCP Goals, Objectives and Strategies, is not deemed to constitute a major Federal action which would significantly affect the quality of the human environment within the meaning of Section 102(2) (c) of the National Environmental Policy Act (NEPA). Therefore, an Environmental Impact Statement is not required. However, it is the intent of the Service to revisit questions of potential significant environmental consequences in accordance with NEPA upon consideration of the implementation of site specific proposals called for and discussed in the final plan document.

U.S. Fish and Wildlife Service

eamfonsi.

Environmental Assessment

EA 1.0 Background

San Andres National Wildlife Refuge (SANWR) was established in 1941 by Executive Order 8646 for the "...conservation and development of natural wildlife resources." The Refuge is located approximately 30 miles northeast of Las Cruces, New Mexico, in Dona Ana County, and encompasses 57,215 acres of the southern portion of the San Andres Mountains. The San Andres mountain range is about 80 miles long, forming an arc six to 12 miles wide that concaves to the east. The mountain range is bordered by the Jornada del Muerto plains to the west and the Tularosa Basin to the east.

Primary emphasis since establishment has been the restoration and management of desert bighorn sheep (Ovis canadensis mexicana), currently a state-listed endangered species in New Mexico. The Refuge in 1970 had an estimated population of 200 desert bighorn sheep. Recent population counts indicated that the sheep populations have been nearly decimated due to scabies infestation, predation, drought conditions, and poor reproduction. One of the overriding questions the Refuge must face in the context of this planning effort is determining the Refuge's role as suitable bighorn sheep habitat if supplementation occurs.¹

The Refuge is surrounded by federal lands belonging to the White Sand Missile Range (WSMR), which also overlays the Refuge in entirety; the Agricultural Research Service-Jornada Experimental Range (JER) has research rights on approximately 40% of the western half of the Refuge; and the National Aeronautical and Space Administration-White Sands Test Facility (NASA) borders the southwestern corner of the Refuge.

The Refuge serves primarily as a buffer for the WSMR, as no actual missile impacts occur within Refuge boundaries according to the current Memorandum of Agreement (MOA). During special training missions, such as the annual Roving Sands, low-level military aircraft flights do occur over the Refuge, but this has not been a widespread problem. The Refuge is not open to the public due to security restrictions established for the military defense weapons testing that is conducted on WSMR. This also affects access for Refuge staff, especially on the eastern side of the mountains.

The JER retains certain research rights over almost half of the Refuge. This land was transferred from the JER to the U.S. Fish and Wildlife Service for the establishment of the Refuge. Due to the type of terrain available and the potential for conflicts between desert bighorn sheep and

Reintroduction of desert bighorn sheep into the Refuge would entail a cooperative effort with the New Mexico Department of Game and Fish and WSMR. The remnant bighorn sheep population at San Andres NWR is part of a state wide distribution of approximately 210 free-ranging sheep including populations in the Hatchet, Peloncillo, and Alamo Hueco Mountains. The San Andres herd is considered unique in that it represents the last indigenous herd in the state. Existing genetic analysis and other biological research is being considered as managers map out the future of this species and whether there is a place for them at San Andres. At some point, managers and biologists will have to decide whether there is enough research to move forward with population augmentation, or whether additional study is necessary.

domestic stock, the JER has not conducted any livestock research on the Refuge. The Refuge does not have boundary fences, which is a detriment to conducting grazing research on-Refuge and/or near its boundaries.

The refuge will be faced with a number of challenges and opportunities throughout the next 10 to 20 years including but not limited to the following:

- Acquisition of additional staffing needed to accomplish goals;
- Baseline research for floral and faunal species inventories;
- Protecting and enhancing desert bighorn sheep habitat;
- Reestablishment of viable populations of desert bighorn sheep;
- Effective non-native species control;
- Preservation and protection of cultural resources.
- Increasing public awareness and understanding; and
- Facilities maintenance;
- Develop an off site visitor center in cooperation with other involved agencies;
- Pursue an agreement with WSMR that would allow WSMR to relinquish control
 of the current property in holdings within SANWR to SANWR in the event of the
 cessation of WSMR or curtailment of WSMR jurisdiction over the in holdings;
- The Service in cooperation with the New Mexico Department of Game and Fish (NMGF), develop an effective strategy to control exotic species such as Oryx (Oryx gazella) on the Refuge; and
- The Service in cooperation with the JER, develop policies that will protect and preserve habitat on the Refuge.
- The Refuge, in cooperation with New Mexico Department of Game and Fish (NMGF), develop an effective strategy for the reestablishment and protection of viable populations of State endangered desert bighorn sheep on refuge lands.

To address these issues, the Service has released a final Comprehensive Conservation Plan (CCP) for the San Andres NWR. This final Environmental Assessment (EA) serves as a companion document. Both of these documents were published in draft form July 1, 1998, and submitted to the public for review and comment prior to the issuance of a final CCP.² Based upon input received during the comment period, the Service has made adjustments to its proposed alternative.

EA 2.0 Purpose and Need for the Proposed Action

The Service's Refuge Manual states that the purpose of comprehensive planning is to "provide long range guidance for the management of national wildlife refuges." [4 RM 1.1, Planning]

²Federal Register, Vol 63, No. 126, p 35939, Notice of Intent to Issue 2 Draft Comprehensive Conservation Plans and Associated Environmental Assessments for 2 National Wildlife Refuges in the Southwest Region. This notice pertained to the release of the San Andres NWR and Bitter Lake NWR CCP/ EA draft documents.

Refuge comprehensive plans contain the set of issue-based management goals, objectives, strategies, and actions proposed for the short and long term. These constitute a proposed "management program" that is designed to address refuge issues (problems and opportunities) that will lead to the achievement of the refuge purposes, and ultimately, the mission of the National Wildlife Refuge System. Planning facilitates the kind of coordination that is necessary to enhance the efficiency of implementing management actions designed to benefit the San Andres NWR and the surrounding area of ecological concern.

EA 3.0 Description of the Proposed Action & Alternatives

EA 3.1 Alternative A: (Proposed Action)

The proposed action is to adopt and implement the actions making up the San Andres NWR CCP. The objectives and strategies detailed in the plan will provide for short and long term conservation and enhancement of refuge resources and values in the planning area. The management actions within the proposed alternative reflect a need to achieve objectives of:

- Enhancing refuge baseline biological data collection;
- Establishing and protecting an augmentable scabies free desert bighorn population;
- Reducing and eliminating non-native plant and animal species:
- Implementing cost effective fire management strategies for habitat protection and enhancement;
- Continuing cultural resource inventory and monitoring efforts;
- Continuing effective educational outreach;
- Improving coordination efforts with other agencies and stakeholders; and,
- Improving use of internal budgetary reporting mechanisms to achieve effecting staffing and facilities levels.

Notable proposed strategies in this alternative include:3

- Continue herpetofauna surveys;
- Continue to mist net and band neotropical migratory birds;
- Conduct point count surveys of neotropical migratory birds;
- Conduct small mammals surveys to improve baseline data;
- Conduct annual mule deer and mountain lion surveys to determine population trends and effects on bighorn sheep habitat;
- Continue cooperative efforts with WSMR regarding Land Condition Trend Analysis program transects;

The complete set of goals, objectives and strategies included in the proposed alternative can be referred to in Section 5.0 San Andres NWR Management Program, (pg. 30 through 35), San Andres NWR Comprehensive Conservation Plan, which accompanies this document.

- Gather air quality data from air quality stations on the refuge;
- Participate with New Mexico Department of Game and Fish in efforts to transplant and track radio collared sentinel rams;
- Conduct and promote research on scabies mite in the San Andres Mountains;
- Determine effects of exotic ungulate encroachment and consider establishment of special depredation hunts;
- Reduce salt cedar refuge-wide by at least 20% using various methods of extraction;
- Develop prescribed burn proposals for portions of Bennett Mountain, Black Brushy Mountain and San Andres Mountain approximately 5,000 acres);
- Monitor and evaluate effects of burning strategies;
- Engage in public outreach to foster better understandings of refuge fire management efforts;
- Conduct Global Positioning System (GPS) survey of known archeological and historic sites;
- Construct shelters for historical sites in jeopardy of natural degradation;
- Participate in cooperative effort with state and federal agencies to establish an off site visitor center that would emphasize refuge resources and those of other jurisdictions;
- Construct an information kiosk and associated interpretive information at the San Augustine Pass parking area;
- Improve interagency coordinating efforts, and,
- Secure needed staffing, funding, and facilities to assist in the implementation efforts to achieve plan goals and objectives.

These actions, among others, and achievement of the above objectives would assist in the achievement of the following larger goals:

- Goal 1: To protect and enhance wildlife, plant and habitat resources within the San Andres Mountains Ecosystem including strategies that benefit native flora and fauna, the status of desert bighorn sheep, neotropical migratory birds and other species of concern.
- Goal 2: To protect and preserve archeological resources and historical sites.
- Goal 3: To increase public understanding and awareness of the San Andres National Wildlife Refuge and the San Andres Mountains Ecosystem through effective wildlife education and interpretation initiatives.
- Goal 4: To strengthen interagency and jurisdictional relationships in order to coordinate efforts with respect to Refuge and surrounding area issues, resulting in

decisions benefitting plant, wildlife, and habitat resources on the Refuge and the San Andres Mountains Ecosystem.

Goal 5: To have effective staffing and funding that will result in long-lasting protection, maintenance, and enhancement of wildlife and habitat resources on the Refuge. Effective staffing and funding levels should lead to the achievement of the Refuge Purposes and the Mission of the National Wildlife Refuge System.

EA 3.2 Alternative B: (No Action Alternative)

This alternative would focus on the continuation of management of existing conditions, staffing, and facilities and would involve implementation of only limited fire management strategies, limited non-native species removal efforts, limited data survey, collection and analysis; and limited educational outreach and interpretive efforts. Bighorn sheep would continue to be monitored and tracked, however, in this alternative, the remnant sheep populations would be allowed to die off. No transplantations would be allowed to occur until strategies have been developed to ensure reintroduced populations could be scabies free. The refuge would not engage in cooperative efforts to establish an off-site visitor center or interpretive kiosks and displays.

EA 3.3 Alternative C

This alternative would call for no active management strategies. Refuge management would consist of allowing access for research purposes only. Management would be reduced to custodial status. No efforts to reintroduce bighorn sheep would be considered. All populations would be allowed to thrive under purely natural conditions. There would be no need for staffing or facilities improvements.

EA 4.0 Affected Environment

A description of the affected environment can be found in Section 3.0) of the Final Comprehensive Conservation Plan for San Andres NWR.

EA 5.0 Environmental Consequences

The following brief discussions and informal analyses pertain to key environmental issues and their relationship with each of the Alternatives considered in this document.

EA 5.1 Alternative A (Proposed Action)

EA 5.1.1 Biological Resources

Implementation of this alternative will have no negative consequences to refuge biological resources and will result in several positive long term influences.

Non Native Species Removal. Efforts include the removal of oryx, trespass cattle, and salt cedar. These efforts would positively effect bighorn sheep habitat. Elimination or reduction in trespass cattle and oryx will reduce or eliminate unwanted competition for bighorn sheep and mule deer habitat. The removal of non native plant species is necessary to prevent them from establishing themselves so as to replace native species. The removal of salt cedar would essentially remove unwanted fuel thus protecting natural willow stands in riparian areas from fire. Removal would positively effect habitat for neotropical migratory bird species. Use of mechanical means and/or herbicides would be selective and any impacts would be minor and temporary.

Transplantation of Desert Bighorn Sentinel Rams. This alternative calls for the release of 4 sentinel rams, singly, throughout the entire range of the San Andres Mountains for the purpose of locating any remaining bighorn sheep. Ultimately, this would help determine extant population size and the relative persistence of scabies. This may create problems with respect to possible fertilization of extant ewes by the sentinel rams. The rams would remain on the San Andres Mountains throughout a 2-year monitoring period. It is speculated that the mortality of rams (transplanted from Red Rocks Wildlife Area) could be high especially if released individually on large tracts of habitat. Sterilization of the rams is an option to prevent fertilization of ewes however, the base population of the San Andres Mountains herd would not increase during the sentinel ram study. The rams would ultimately be competitive surplus requiring disposal or euthanization to eliminate the potential of sterile rams dominating the rut at either the source or transplant sites. Another problem is the possible transmittal of scabies mite from the extant population to the sentinel rams from either the extant sheep or cross transmission of mites from infected mule deer. While many limitations and difficulties remain, this strategy attempts to preserve what may be a unique gene pool while (1) proactively determining

the locations and extent of remaining remnant animals, (2) attempting to treat for scabies infestation, and (3) attempting to augment the population. Much can be learned about the desert bighorn species and its limiting factors in the San Andres Mountains environment. By implementing this proposal, the environmental consequences to a wide-range of biological resources are positive on the whole. Nothing in this proposal is likely to negatively effect biological resources.

Improvements to Data Collection and Analysis. Enhancing existing data collection and analysis efforts will result in positive consequences to refuge biological resources. Cooperative efforts between jurisdictions will undoubtedly contribute to better understandings of the refuge's resources.

Fire Management. Nothing proposed in this alternative pertaining to fire management would permanently impact refuge biological resources. Prescribed burning would be designed to enhance habitat while eliminating unwanted fuel, thus preventing unwanted wild fires. Suppression and pre-suppression strategies would be conducted in accordance with Service policy and designed to minimally affect habitat resources (i.e. firebreaks). Pre-suppression strategies would be designed to maximize suppression capabilities in the event of a fire outbreak. Impacts would be moderate and temporary and would be designed to enhance natural biological diversity.

Enhancement of Opportunities for Wildlife Interpretation and Educational Outreach. These proposed enhancements will have little or no effect on biological resources except to improve the public's awareness and understanding of them. Construction of kiosks, signs and interpretive panels would be off refuge and of limited scope and not result in any negative impacts to the refuge biological resources. A proposed interagency visitor center near Las Cruces would also be off-site and not impact refuge resources.

Other management actions. Nothing noted in the management program for the refuge would negatively affect refuge wildlife, plant, and habitat resources.

EA 5.1.2 Air Quality

Expanded uses of fire as a management tool on the refuge would cause slight and temporary impacts to refuge's air quality if Alternative A is adopted. Prescribed fires would be managed and monitored in accordance with Service policy. Lack of a good presuppression and suppression capability would probably result in larger and more intense fires. Road upgrades might cause a very slight but temporary profusion of particulate matter into the air.

EA 5.1.3 Water Quality

Alternative A provides for the general improvement of the refuge's wetland and riparian areas to include better monitoring of water quality standards. Nothing in the alternative is anticipated to negatively impact water quality on Service lands.

EA 5.1.4 Wetland & Riparian Preservation and Enhancement

Alternative A provides for the continuation of and enhancement to activities that improve the Service's wetland and riparian resources. Nothing in the alternative is anticipated to negatively impact wetland resources.

EA 5.1.5 Cultural Resources

The cultural resource component of the San Andres NWR lands is significant and any site specific proposals that might alter or effect the landscape will have to be considered in the context of potential effects to cultural and archeological resources. However, nothing in the proposed alternative is anticipated to negatively effect the refuge's cultural, historical, and archeological resources. Goal 2 of the proposed action calls for the specific protection of all refuge cultural resources.

EA 5.1.6 Socioeconomics

Nothing in the proposed alternative is anticipated to have negative effects to the economic or social context of the refuge lands. It is expected that the alternative's proposal for the construction of an off-refuge joint agency visitor facility will provide a positive economic benefit to the overall economic region. An effective

interpretive component to such a visitor center could be considered an important addition to the overall region's growing ecotourism industry. For ecotourism alone, visitors can spend between \$21 and\$145 dollars during a visit to the local community. All refuges, like other federal lands, are important economic assets to both the national economy and the economies of the communities in which they are located.⁴ A combination of local visitors and those from farther away provide a source of revenue, enhancing the multiplier effect created by the constant flow of money.

EA 5.2 Alternative B (No Action)

EA 5.2.1 Biological Resources

Alternative B offers a basic level of protection for the biological resources on the refuge although without a set of updated goals and strategies. Under this alternative, there would be no short term pro-active efforts to find, treat, and augment desert bighorn sheep on the refuge. Extant sheep could potentially die-off. Any decisions to reintroduce bighorn sheep on the refuge would be delayed to a future date. Unfortunately, this strategy might result in the demise of what could be a unique gene pool. Additionally, much would be lost pertaining to better understanding the relationship between sheep and scabies mite infestation.

Efforts with respect to the removal of non-native species would be limited. Thus, the continuing encroachment of salt cedar, trespass cattle, and oryx would continue to present threats to native species and habitats. Efforts to use prescribed fire would be limited. Failing to remove fuels via prescribed burns could result in destruction of important habitat as a result of large scale wild fire.

Continuing existing strategies and approaches at current levels could have potential long-term negative effects on biological resources. This alternative does not provide an overall strategic context. Management would continue without the benefit of organized objectives and strategies. The lack of such a strategic context of publicly accepted goals and strategies would make it more difficult for land managers to implement resource priorities and to obtain the funding to make needed improvements.

⁴Kerlinger, Paul Phd, Ted Eubanks, R.H. Payne, 1994, The Economic Impact of Birding Ecotourism on communities Surrounding Eight National Wildlife Refuges, New Jersey Audubon Society.

Indirectly, this would slow progress towards improving habitat and wildlife conditions refuge wide.

EA 5.2.2 Air Quality

There are no negative impacts anticipated to air quality by adoption of Alternative B.

EA 5.2.3 Water Quality

No negative effects are anticipated if Alternative B is adopted. Without a strategic context, it is difficult to determine the priority of this issue.

EA 5.2.4 Wetland & Riparian Preservation and Enhancement

Under Alternative B the refuge would continue efforts on a more limited basis to rehabilitate existing wetlands. Nothing proposed in this alternative is anticipated to have negative effects on the human environment.

EA 5.2.5 Cultural Resources

Under this alternative, there would be no effects from the management of the refuge's cultural resources. All cultural resource assessments would have to be conducted in accordance with Service policy and in coordination with the State Historic Preservation Officer.

EA 5.2.6 Socioeconomics

The adoption of Alternative B would not result in the employment of strategies that would negatively affect the human environment including the economy of the Las Cruces area.

EA 5.3 Alternative C

EA 5.3.1 Biological Resources

No direct negative consequences would occur to biological resources if this alternative is implemented. However, as this alternative calls for the refuge to be managed in a purely custodial framework, the Service would no longer engage in active data collection and analysis. Data collection and analysis would be scaled down to include primarily university research efforts. Indirectly, opportunities to better an understanding of the San Andres Mountains area of ecological concern would be lost. This loss of opportunity would include knowledge regarding a variety of plant and animal species.

As there would be no direct intervention with respect to existing and future populations of desert bighorn sheep, it is likely that extant sheep would die-off. This would result in the loss of a potentially unique gene pool.

Much would be lost in the way of understanding scabies mite infestation. No efforts would be made to reduce or remove non-native plant and animal species. Thus, salt cedar could accumulate to levels that threaten native vegetation through competition or by serving as fuel for wildfire. Oryx and trespass cattle would continue to compete with mule deer and bighorn sheep for forage and water. These are all indirect negative consequences that would have to be considered.

EA 5.3.2 Air Quality

There would be no direct effect to air quality as a result of the adoption of Alternative C.

EA 5.3.3 Water Quality

Nothing in the alternative is anticipated to negatively impact water quality on Service lands.

EA 5.3.4 Wetland & Riparian Preservation and Enhancement

Nothing in the alternative is anticipated to negatively impact wetland resources.

EA 5.3.5 Cultural Resources

Nothing in this alternative is anticipated to negatively effect the refuge's cultural, historical, and archeological resources.

EA 5.3.6 Socioeconomics

Adoption of this alternative would have no negative impacts on the local economies.

EA 6.0 Cumulative Impacts, Mitigation and Consultation and Coordination

EA 6.1 Cumulative Impacts

Cumulative impacts include impacts on the environment which result from incremental effects of the proposed action when added to other past, present, and reasonably foreseeable future actions. Cumulative impacts can result from individually minor, but collectively significant actions taking place over a period of time. Implementing Alternative A would reduce any potential for cumulative impacts because of the strategic approach to managing refuge programs. This would be a change from the issue-by-issue, problem-by-problem fragmented approach inherent in the No Action alternative.

Where site development activities are to be proposed during the next 5 to 10 years, each activity would be given any additional appropriate NEPA consideration. At that time, any required mitigation activities if any are necessary, would be designed into the specific project to reduce the level of impacts to the human environment and to protect fish and wildlife and their habitats.

EA 6.2 Mitigation Measures

Mitigation measures are necessary when effects are anticipated to be at the threshold of significance. Nothing proposed in Alternative A would produce environmental impacts that are near any level of significance so as to warrant mitigation measures. However, the activities listed below help reduce the risks that any negative effect will occur. Long-term monitoring will help in determining actual effects and how the Service should respond.

- The refuge would closely regulate any proposed activities to lessen any
 potential impacts such as restricting use to seasons and locations when
 known breeding and nesting activities are at a minimum.
- The refuge would prohibit any activities in areas where endangered species would be negatively affected.

EA 6.3 Consultation and Coordination

In an ongoing effort to involve the local community and officials in the CCP process, the Service and RMCI have prepared and distributed a fact sheet in August 1997. The fact sheet describes the CCP process and defined the comment period. The fact sheet was mailed on August 25, 1997 and the Public comment period ended October 8, 1997. Two information repositories have been established and are maintained with information relevant to the Refuge for public review. The repositories are located at the Thomas Branigan Library in Las Cruces New Mexico and the Alamogordo Public Library in Alamogordo, New Mexico. RMCI also continually updates the mailing list based on responses from interested parties. Public meetings will be provided based on public response to the CCP process. A draft CCP and Environmental Assessment (EA) were released July 1, 1998. The Service published a formal notice in the Federal Register requesting comments and advice from the public. Comments were received, considered, and to the degree possible, they have been incorporated into this document.

EA 7.0 EA Document Preparation

Thomas P. Baca, M.P.A., Senior Natural Resource Planner, Division of Refuges and Realty, Branch of Biological Support and Planning, U.S. Fish and Wildlife Service, Southwest Region, Albuquerque, NM.

⁵Federal Register, Vol 63, No. 126, p 35939, Notice of Intent to Issue 2 Draft Comprehensive Conservation Plans and Associated Environmental Assessments for 2 National Wildlife Refuges in the Southwest Region. This notice pertained to the release of the San Andres NWR and Bitter Lake NWR CCP/EA draft documents.