

Ouray National Wildlife Refuge Base Map

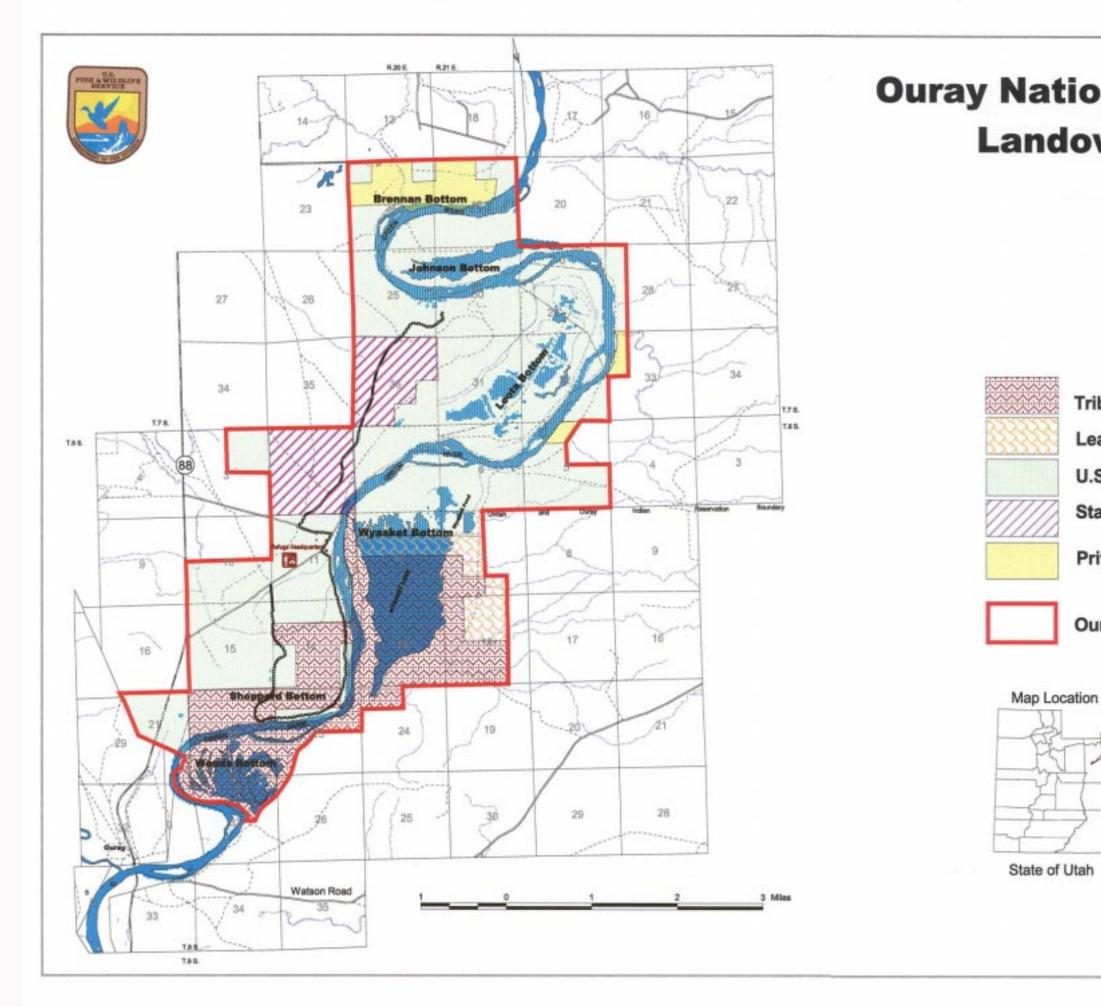
LEGEND



Improved Roads **Unimproved Roads** Auto Tour Route Highway Intermittent Streams Pipeline



Map # 2 Base Map



Ouray National Wildlife Refuge Landownership Map

LEGEND

Tribal Lease to U.S. Fish and Wildlife Service

Leased Tribal Lands

U.S. Fish and Wildlife Service Lands

State Leased Lands

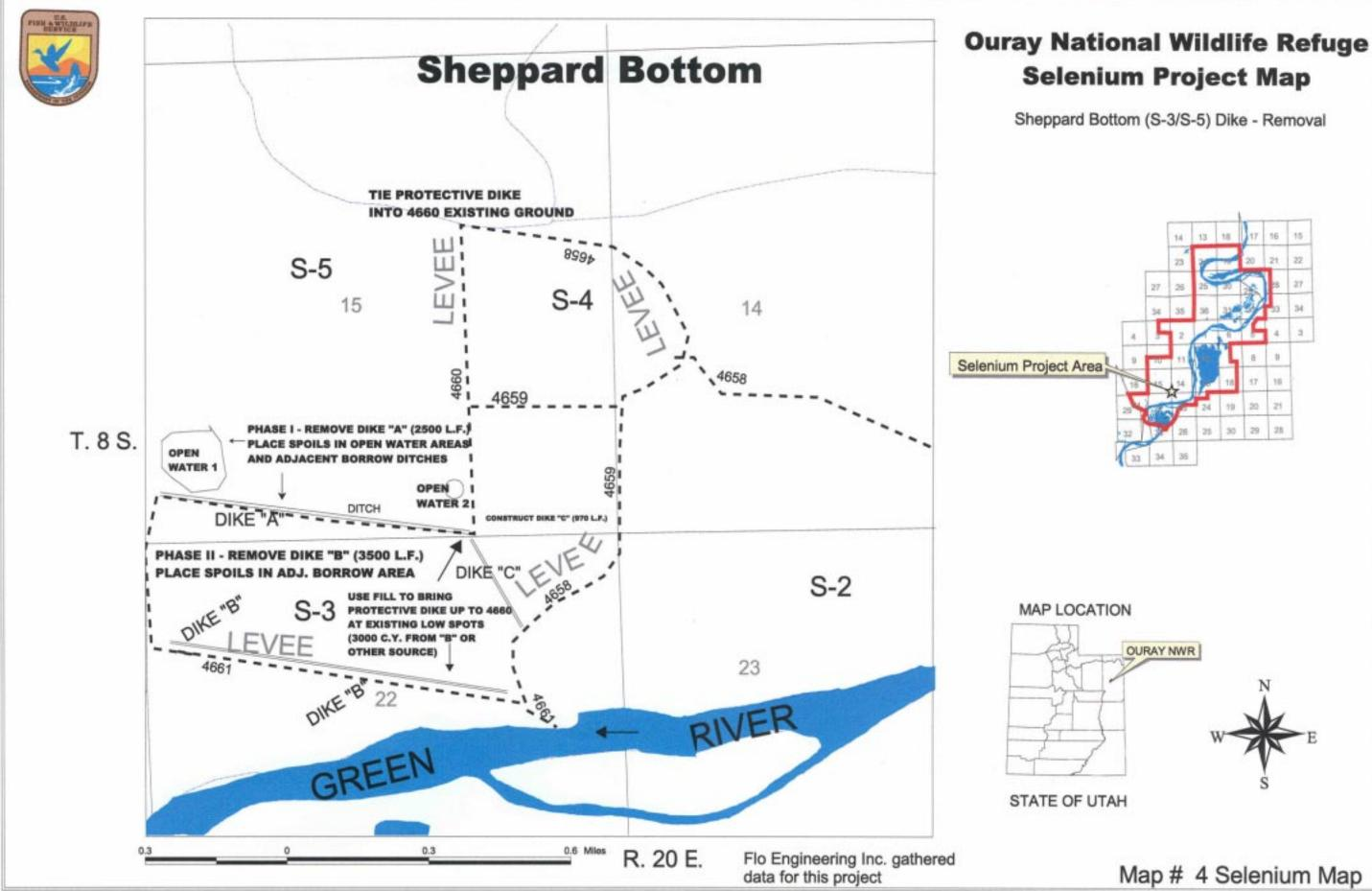
Private Lands

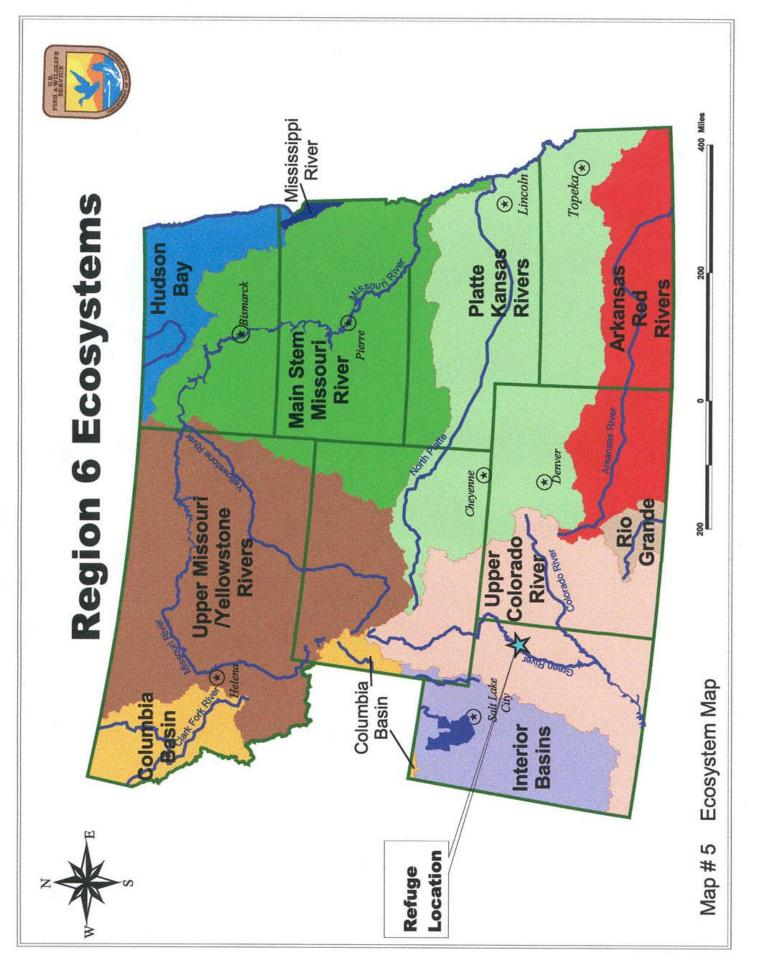
Ouray NWR Boundary

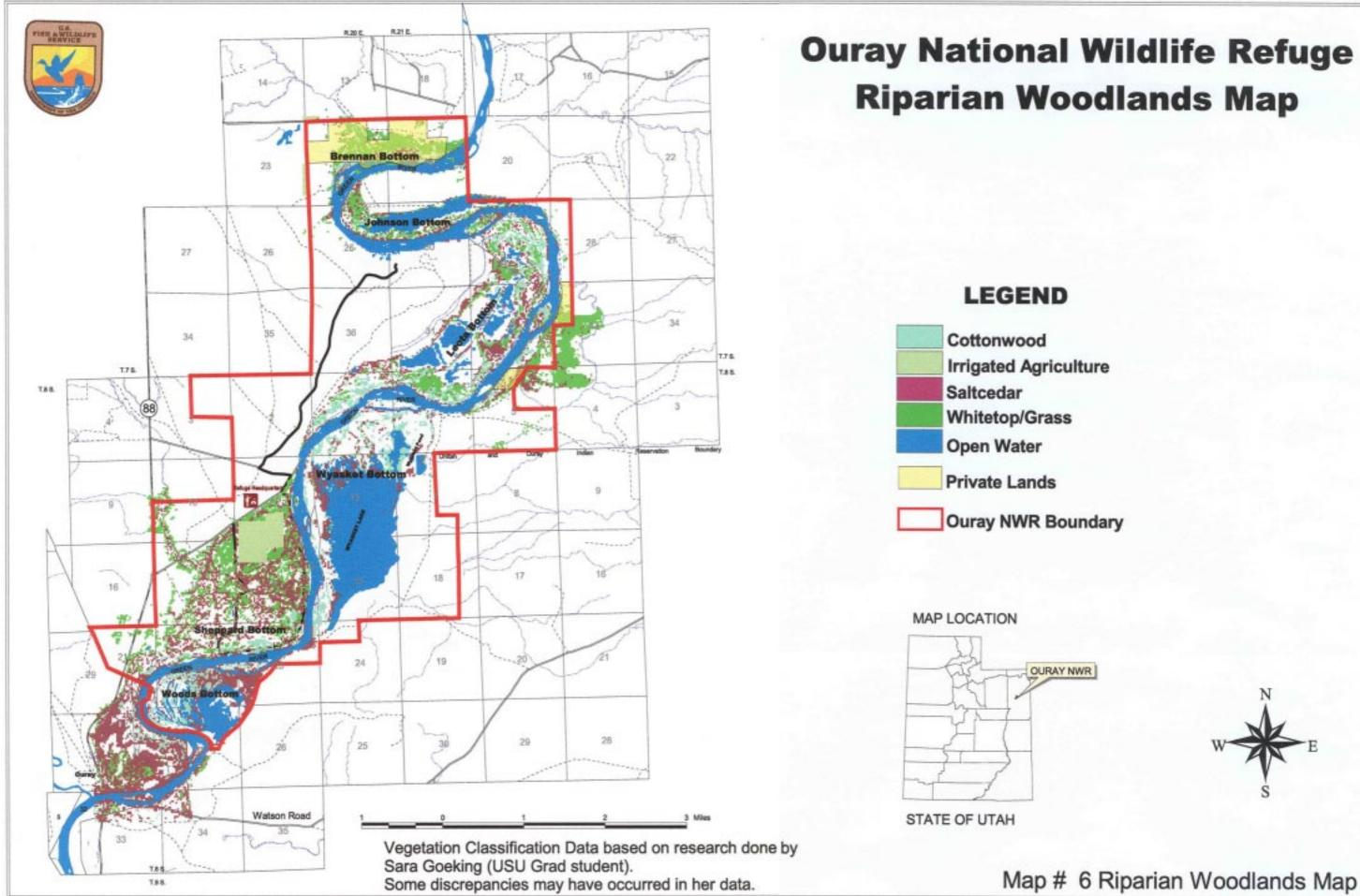
OURAY NWR



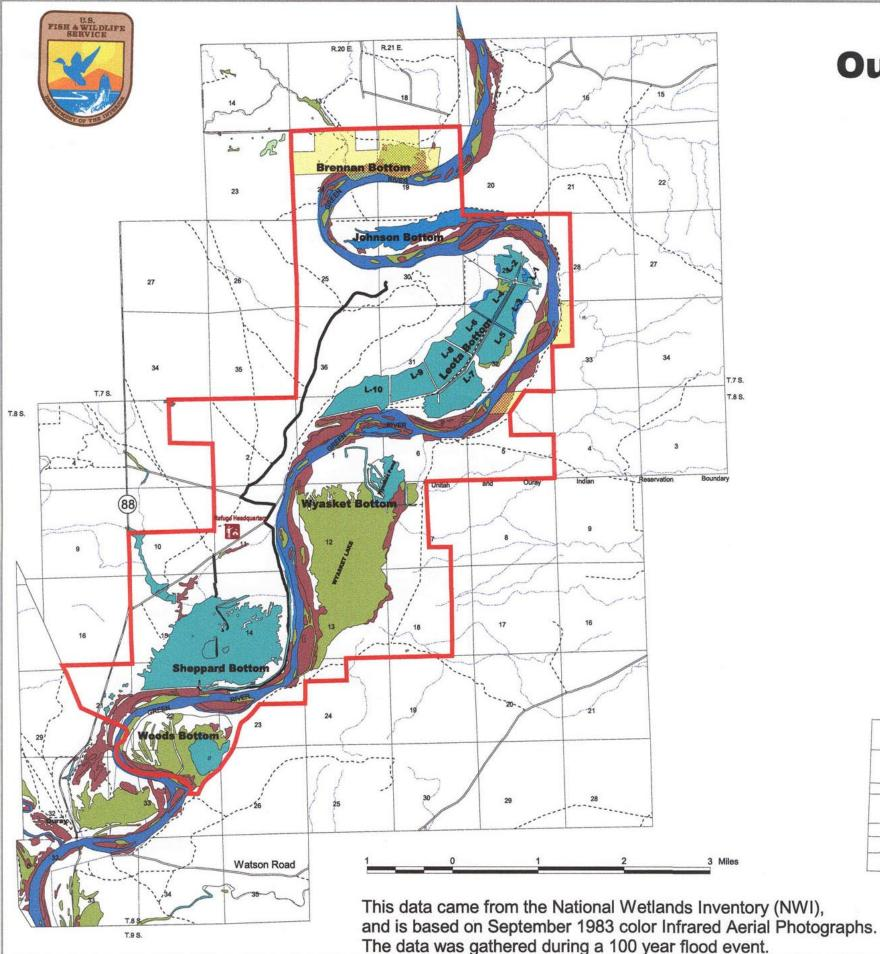
Map # 3 Landownership Map







Map # 6 Riparian Woodlands Map







Regime Type	Acreage
LAKE	182.425
RIVER	1165.848
SATURATED	13.411
SEASONAL	1803.377
SEMIPERMANENT	1868.066
TEMPORARY	1592.220
UPLAND	36265.419



State of Utah

Ouray National Wildlife Refuge Wetlands Map

LEGEND



Ouray NWR Boundary

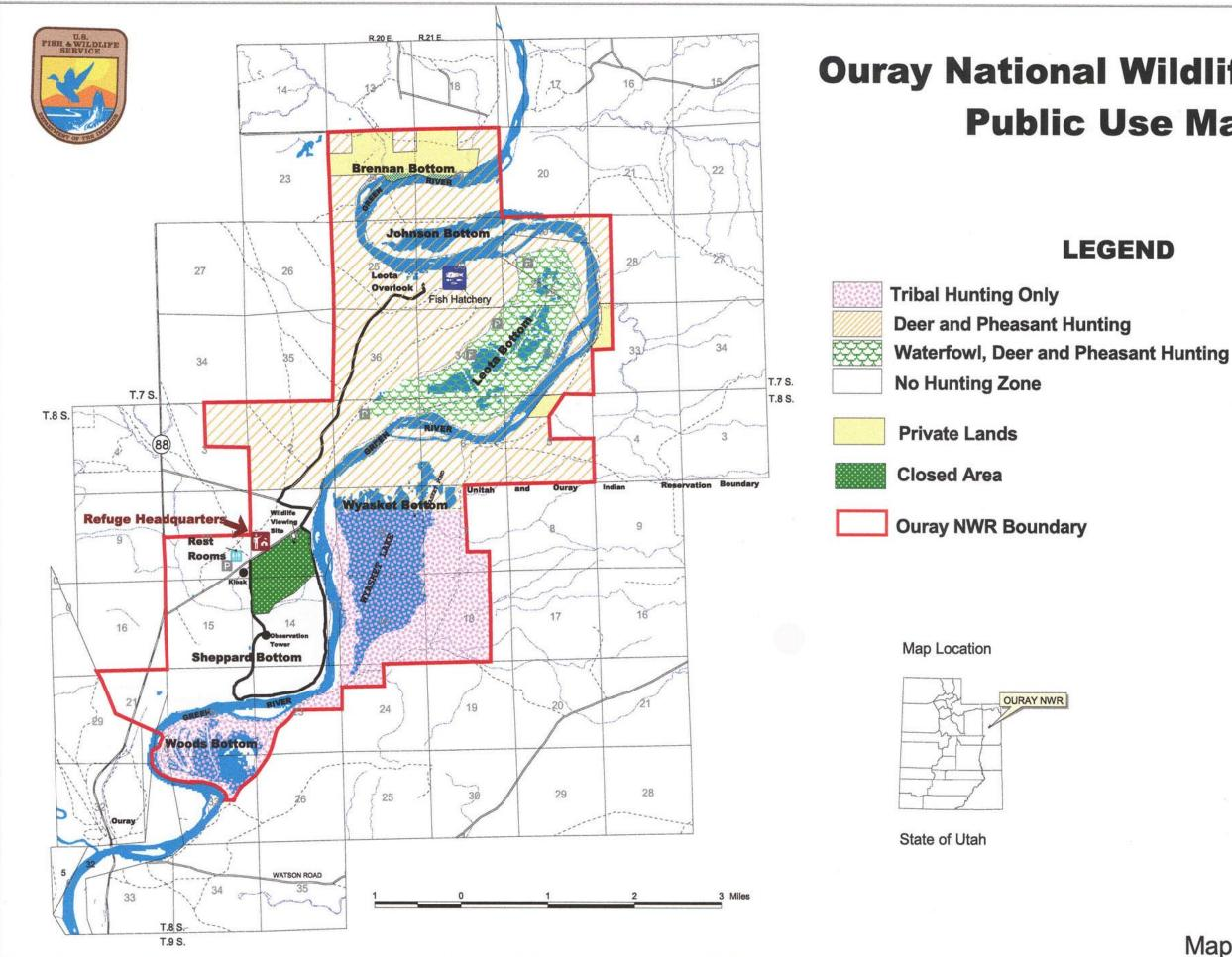
Semipermanently Flooded

Temporarily Flooded

This table depicts the number of acres covered by the above indicated regime type.



Map # 7 Wetlands Map



Ouray National Wildlife Refuge Public Use Map

LEGEND



Auto Tour Route

Parking



Map # 8 Public Use Map