

Waters of the United States

Impact Maps Sheet #1

Via Verde Project (SAJ-2010-02881(IP-EWG))

Source: 2011. Coll Rivera Environmental V'à Verde JD. 1957-82. USGS. Topographic Maps of the Puerto Rico Quadrangles. 1987. USFWS. National Wetland Inventory Maps. 2010. Puerto Rico Planning Board. Aerial Photographs.

Legend

24" Pipe

Wetlands/ Waters No Fill

Workspace

Wetland Impacts

Acres

HDD Crossing

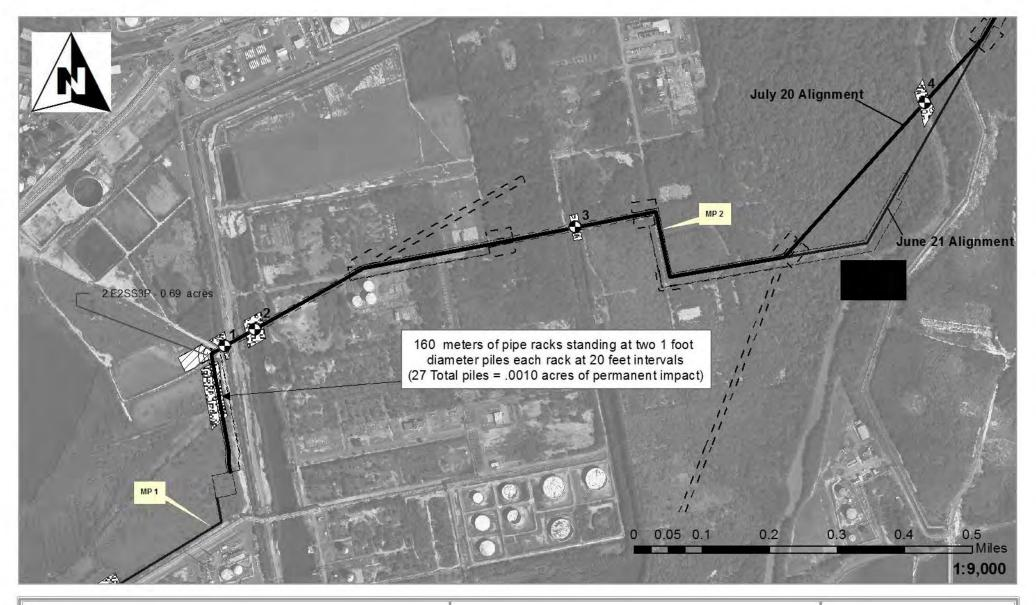
Open Cut Crossing

Temporary Fill 0.00 Permanent Fill .010

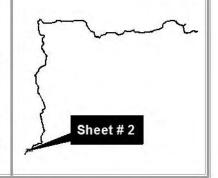
Drill Crossing

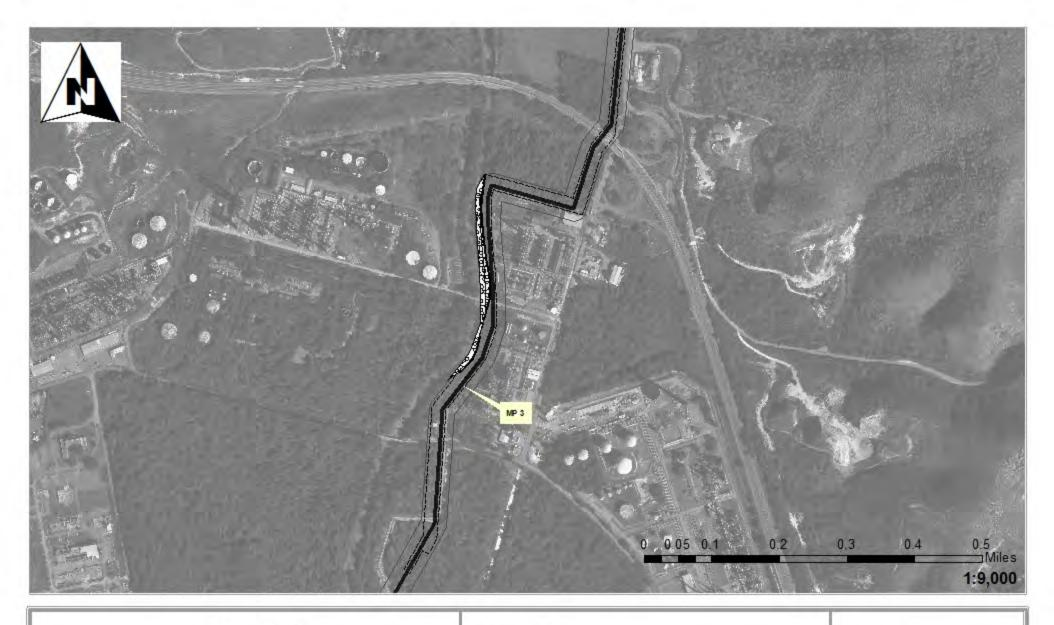
Total

0.00









Waters of the United States

Impact Maps Sheet #3

Vía Verde Project (SAJ-2010-02881(IP-EWG))

Source: 2011. Coll Rivera Environmental Via Verde JD. 1957-82. USGS. Topographic Maps of the Puerto Rico Quadrangles. 1987. USFWS. National Wetland Inventory Maps. 2010. Puerto Rico Planning Board. Aerial Photographs.

Legend

- 24" Pipe

Workspace

Drill Crossing

HDD Crossing

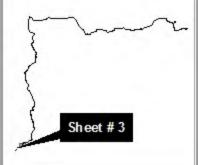
Wetlands/ Waters No Fill Acres

0.00

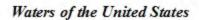
Wetland Impacts

Temporary Fill Open Cut Crossing

Permanent Fill 0.00







Vía Verde Project (SAJ-2010-02881(IP-EWG))

Source: 2011. Coll Rivera Environmental Via Verde JD. 1957-82. USGS. Topo graphic Maps of the Puerto Rico Quadrangles. 1987. USFWS. National Wetland Inventory Maps. 2010. Puerto Rico Planning Board. Aerial Photographs.

Legend

- 24" Pipe

Workspace

HDD Crossing

Open Cut Crossing

Drill Crossing

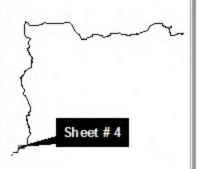
Wetlands/ Waters No Fill

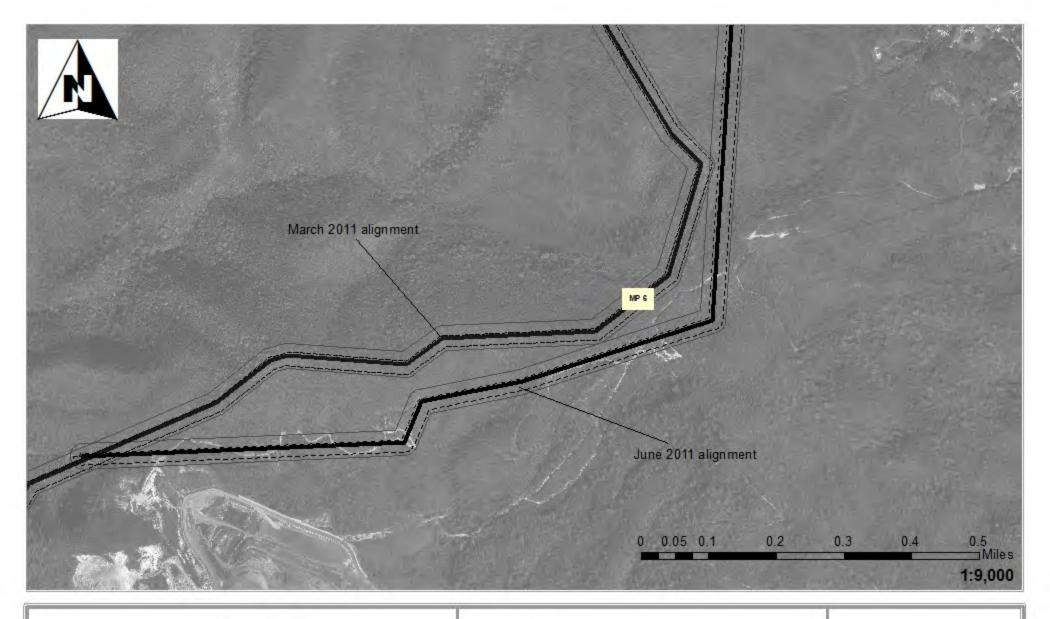
Wetland Impacts Acres

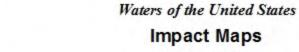
Temporary Fill 1.02

Permanent Fill 0.00

Total 1.02







Sheet #5

Vía Verde Project (SAJ-2010-02881(IP-EWG))

Source: 2011. Coll Rivera Environmental Via Verde JD. 1957-82. USGS. Topo graphic Maps of the Puerto Rico Quadrangles. 1987. USFWS. National Wetland Inventory Maps. 2010. Puerto Rico Planning Board. Aerial Photographs.

Legend

24" Pipe

Workspace

HDD Crossing

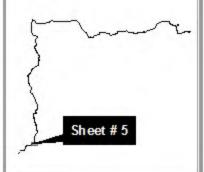
Open Cut Crossing Drill Crossing

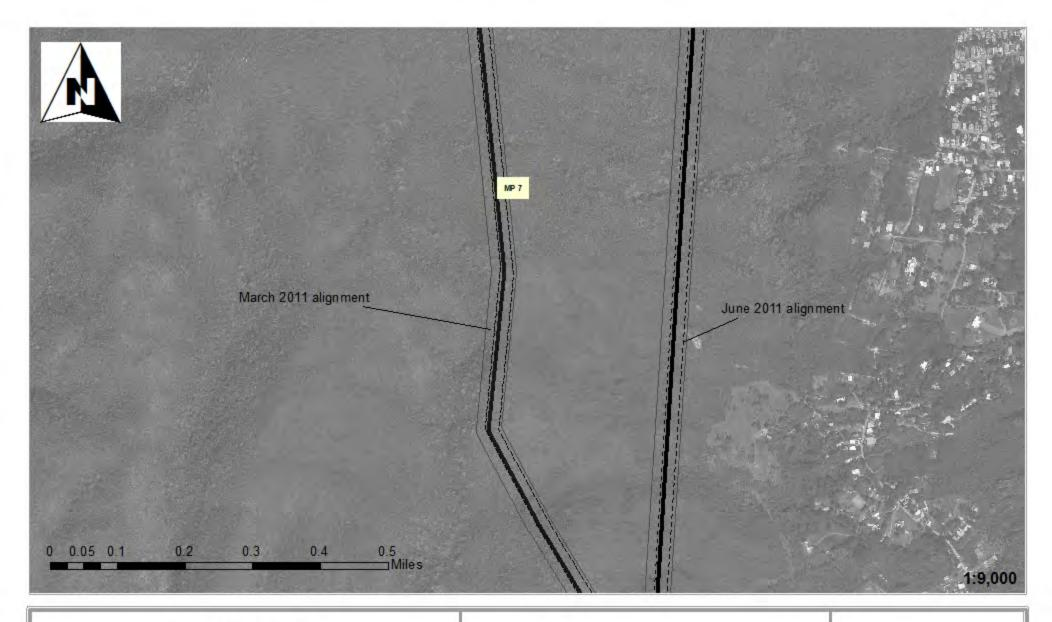
ত্ত্বি Wetlands/ Waters No Fill Wetland Impacts

Temporary Fill 0.00 Permanent Fill 0.00

0.00 Total

Acres





Waters of the United States Impact Maps Sheet # 6

Via Verde Project (SAJ-2010-02881(IP-EWG))

Source: 2011. Coll Rivera Environmental VIa Verde JD. 1957–82. US GS. Topo graphic Maps of the Puerto Rico Quadrangles. 1987. USFWS. National Wetland Inventory Maps. 2010. Puerto Rico Planning Board. Aerial Photographs.

Legend

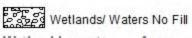
24" Pipe

Workspace

HDD Crossing

Open Cut Crossing

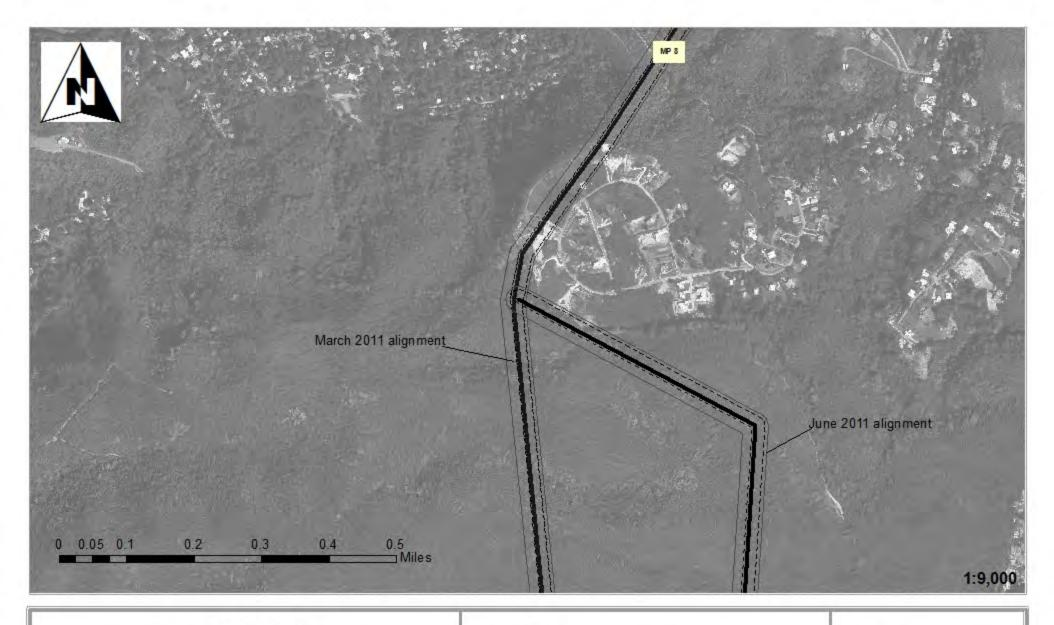
Drill Crossing



Wetland Impacts Acres

Temporary Fill 0.00
Permanent Fill 0.00







Vía Verde Project (SAJ-2010-02881(IP-EWG))

Source: 2011. Coll Rivera Environmental Via Verde JD. 1957-82. USGS. Topo graphic Maps of the Puerto Rico Quadrangles. 1987. USFWS. National Wetland Inventory Mapas. 2010. Puerto Rico Planning Board. Aerial Photographs.

Legend

24" Pipe

Workspace

HDD Crossing

Open Cut Crossing

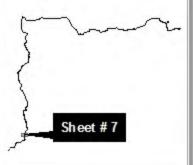
Drill Crossing

Wetlands/ Waters No Fill

Wetland Impacts Acres

Temporary Fill 0.00 Permanent Fill 0.00

0.00 Total





Waters of the United States

Impact Maps Sheet #8

Vía Verde Project (SAJ-2010-02881(IP-EWG))

Source: 2011. Coll Rivera Environmental V/a Verde JD. 1957-82. USGS. Topographic Maps of the Puerto Rico Quadrangles. 1987. USFWS. National Wetland Inventory Maps. 2010. Puerto Rico Planning Board. Aerial Photographs.

Legend

24" Pipe

Workspace

HDD Crossing

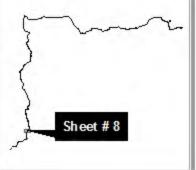
Open Cut Crossing

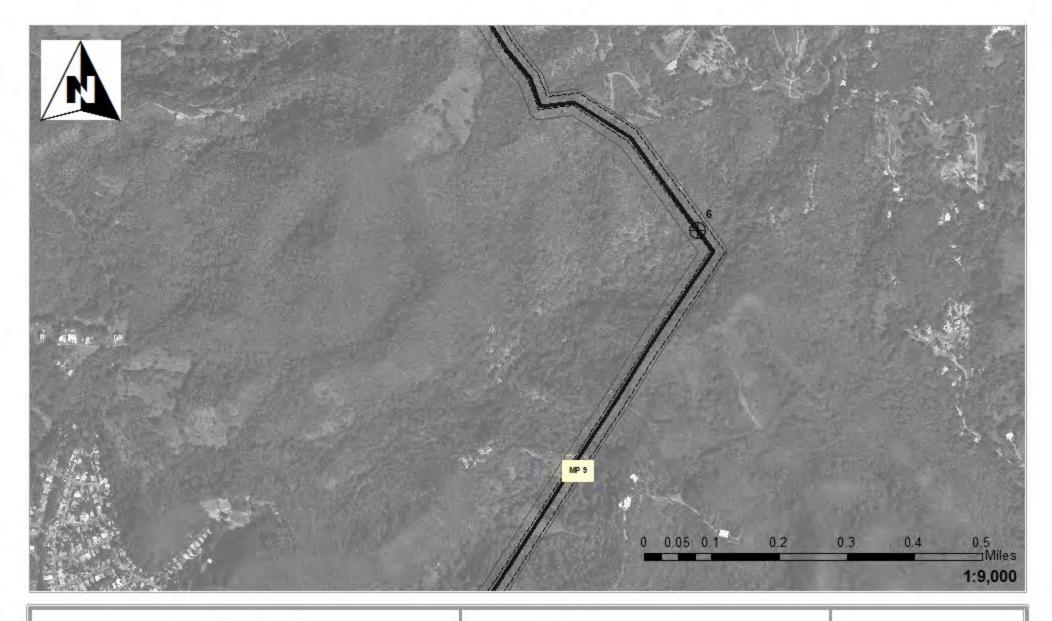
Drill Crossing

Wetlands/ Waters No Fill

Wetland Impacts Acres

Temporary Fill 0.00
Permanent Fill 0.00







Vía Verde Project (SAJ-2010-02881(IP-EWG))

Source: 2011. Coll Rivera Environmental Via Verde JD. 1957-82. USGS. Topo graphic Maps of the Puerto Rico Quadrangles. 1987. USFWS. National Wetland Inventory Mapas. 2010. Puerto Rico Planning Board. Aerial Photographs.

Legend

24" Pipe

Workspace

HDD Crossing

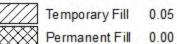
Open Cut Crossing

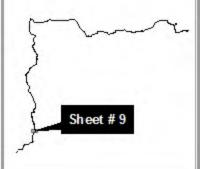
Drill Crossing




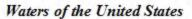
Wetlands/ Waters No Fill

Wetland Impacts Acres









Vía Verde Project (SAJ-2010-02881(IP-EWG))

Source: 2011. Coll Rivera Environmental Via Verde JD. 1957-82. USGS. Topo graphic Maps of the Puerto Rico Quadrangles. 1987. USFWS. National Wetland Inventory Maps. 2010. Puerto Rico Planning Board. Aerial Photographs.

Legend

24" Pipe

Workspace

HDD Crossing

Open Cut Crossing

Drill Crossing

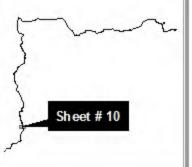



Wetlands/ Waters No Fill

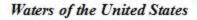
Wetland Impacts Acres

Temporary Fill 0.05

Permanent Fill 0.00 Total 0.05







Vía Verde Project (SAJ-2010-02881(IP-EWG))

Source: 2011. Coll Rivera Environmental Via Verde JD. 1957-82. USGS. Topo graphic Maps of the Puerto Rico Quadrangles. 1987. USFWS. National Wetland Inventory Maps. 2010. Puerto Rico Planning Board. Aerial Photographs.

Legend

- 24" Pipe

Workspace

HDD Crossing

Open Cut Crossing

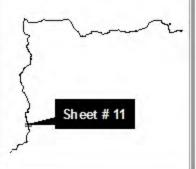
Drill Crossing


Wetlands/ Waters No Fill

Wetland Impacts Acres

Temporary Fill 0.10 Permanent Fill 0.00 Total

0.10







Via Verde Project (SAJ-2010-02881(IP-EWG))

Source: 2011. Coll Rivera Environmental Via Verde JD. 1957-82. USGS. Topographic Maps of the Puerto Rico Quadrangles. 1987. USFWS. Nat bna! Wetland Inventory Maps. 2010. Puerto Rico Planning Board. Aerial Photographs.

Legend

24" Pipe

Workspace

→ HDD Crossing

Open Cut Crossing


Drill Crossing

Wetlands/ Waters No Fill

Wetland Impacts Acres

Temporary Fill 0.00
Permanent Fill 0.00





Waters of the United States

Impact Maps Sheet #13

Vía Verde Project (SAJ-2010-02881(IP-EWG))

Source: 2011. Coll Rivera Environmental Via Verde JD. 1957-82. USGS. Topo graphic Maps of the Puerto Rico Quadrangles. 1987. USFWS. National Wetland Inventory Maps. 2010. Puerto Rico Planning Board. Aerial Photographs.

Legend

24" Pipe

Workspace

HDD Crossing

Open Cut Crossing

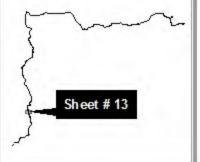
Drill Crossing


Wetlands/ Waters No Fill

Wetland Impacts Acres

Temporary Fill 0.00

Permanent Fill 0.00 Total 0.00







Vía Verde Project (SAJ-2010-02881(IP-EWG))

Source: 2011. Coll Rivera Environmental Via Verde JD. 1957-82. USGS. Topo graphic Maps of the Puerto Rico Quadrangles. 1987. USFWS. National Wetland Inventory Maps. 2010. Puerto Rico Planning Board. Aerial Photographs.

Legend

24" Pipe

Workspace

HDD Crossing

Open Cut Crossing

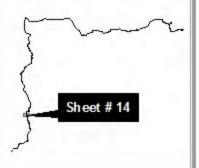
Drill Crossing




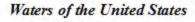
Wetlands/ Waters No Fill

Wetland Impacts Acres

Temporary Fill 0.00 Permanent Fill 0.00







Vía Verde Project (SAJ-2010-02881(IP-EWG))

Source: 2011. Coll Rivera Environmental Via Verde JD. 1957-82. USGS. Topo graphic Maps of the Puerto Rico Quadrangles. 1987. USFWS. National Wetland Inventory Maps. 2010. Puerto Rico Planning Board. Aerial Photographs.

Legend

24" Pipe

Workspace

HDD Crossing

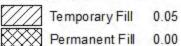
Open Cut Crossing

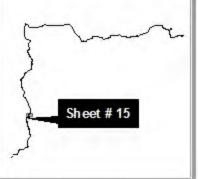
Drill Crossing

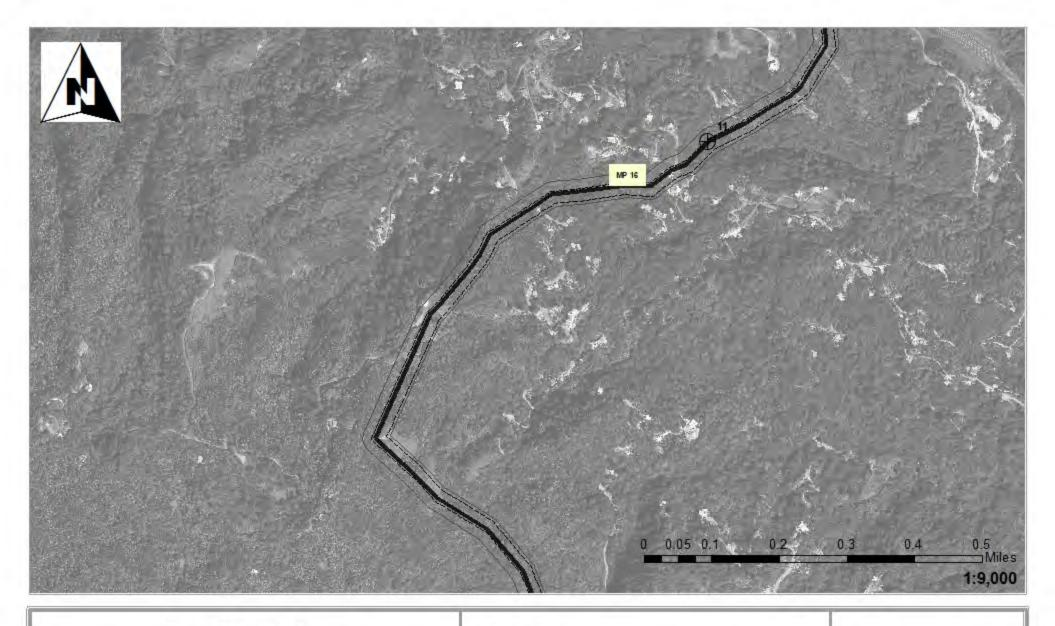


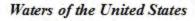
Wetland/ Waters No Fill

Wetland Impacts Acres









Vía Verde Project (SAJ-2010-02881(IP-EWG))

Source: 2011. Coll Rivera Environmental Via Verde JD. 1957-82. USGS. Topo graphic Maps of the Puerto Rico Quadrangles. 1987. USFWS. National Wetland Inventory Maps. 2010. Puerto Rico Planning Board. Aerial Photographs.

Legend

- 24" Pipe

Workspace

HDD Crossing

Open Cut Crossing

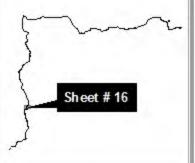
Drill Crossing




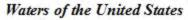
Wetlands/ Waters No Fill

Wetland Impacts Acres

Temporary Fill 0.05 Permanent Fill 0.00 Total 0.05







Vía Verde Project (SAJ-2010-02881(IP-EWG))

Source: 2011. Coll Rivera Environmental Via Verde JD. 1957-82. USGS. Topo graphic Maps of the Puerto Rico Quadrangles. 1987. USFWS. National Wetland Inventory Maps. 2010. Puerto Rico Planning Board. Aerial Photographs.

Legend

- 24" Pipe

Workspace

HDD Crossing

Open Cut Crossing

Drill Crossing




Wetlands/ Waters No Fill

Wetland Impacts Acres

Temporary Fill 0.00 Permanent Fill 0.00





Waters of the United States

Impact Maps Sheet # 18

Vía Verde Project (SAJ-2010-02881(IP-EWG))

Source: 2011. Coll Rivera Environmental VIa Verde JD. 1957-82. US GS. Topo graphic Maps of the Puerto Rico Quadrangles. 1987. USFWS. National Wetland Inventory Maps. 2010. Puerto Rico Planning Board. Aerial Photographs.

Legend

24" Pipe

Workspace

HDD Crossing

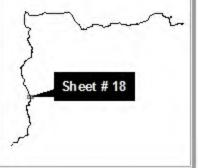
Open Cut Crossing

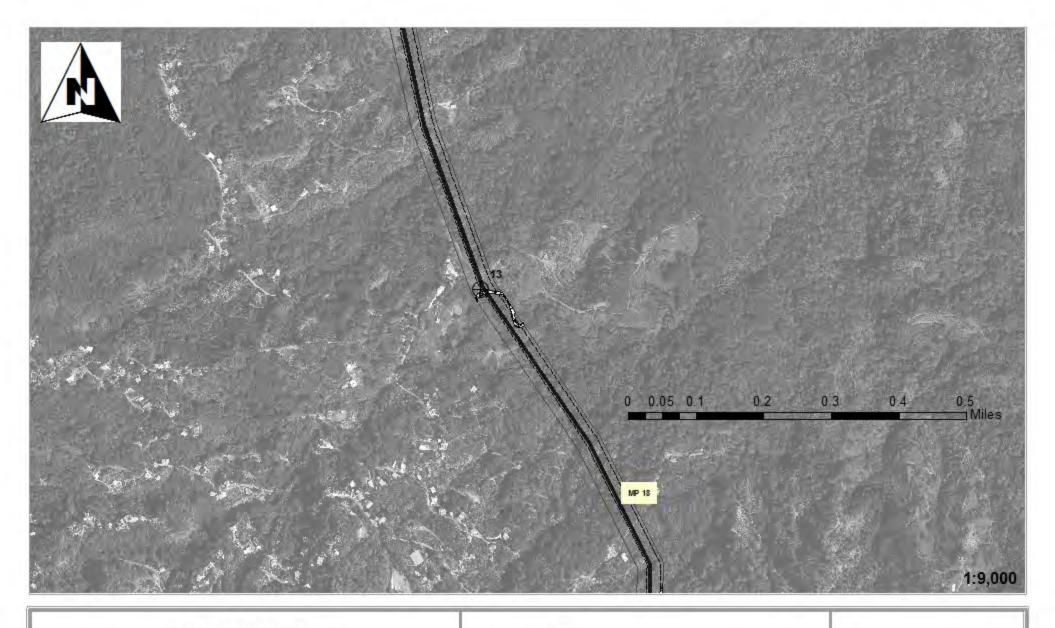
Drill Crossing

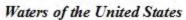
Wetlands/ Waters No Fill

Wetland Impacts Acres

Temporary Fill 0.05
Permanent Fill 0.00







Vía Verde Project (SAJ-2010-02881(IP-EWG))

Source: 2011. Coll Rivera Environmental VIa Verde JD. 1957-82. USGS. Topographic Maps of the Puerto Rico Quadrangles. 1987. USFWS. National Wetland Inventory Maps. 2010. Puerto Rico Planning Board. Aerial Photographs.

Legend

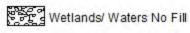
24" Pipe

Workspace

HDD Crossing

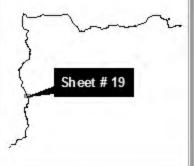
Open Cut Crossing


Drill Crossing



Wetland Impacts Acres

| Temporary Fill 0.05
| Permanent Fill 0.00
| Total 0.05







Source: 2011. Coll Rivera Environmental V/a Verde JD. 1957-82. USGS. Topographic Maps of the Puerto Rico Quadrangles. 1987. USFWS. National Wetland Inventory Maps. 2010. Puerto Rico Planning Board. Aerial Photographs.

Legend

24" Pipe
Workspace

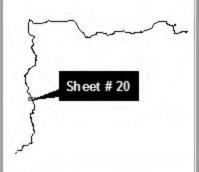
HDD Crossing


Open Cut Crossing

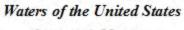
Drill Crossing

Wetlands/ Waters No Fill Wetland Impacts Acres

Temporary Fill 0.05
Permanent Fill 0.00







Vía Verde Project (SAJ-2010-02881(IP-EWG))

Source: 2011. Coll Rivera Environmental Via Verde JD. 1957-82. USGS. Topo graphic Maps of the Puerto Rico Quadrangles. 1987. USFWS. National Wetland Inventory Maps. 2010. Puerto Rico Planning Board. Aerial Photographs.

Legend

- 24" Pipe

Workspace

HDD Crossing

Open Cut Crossing Drill Crossing

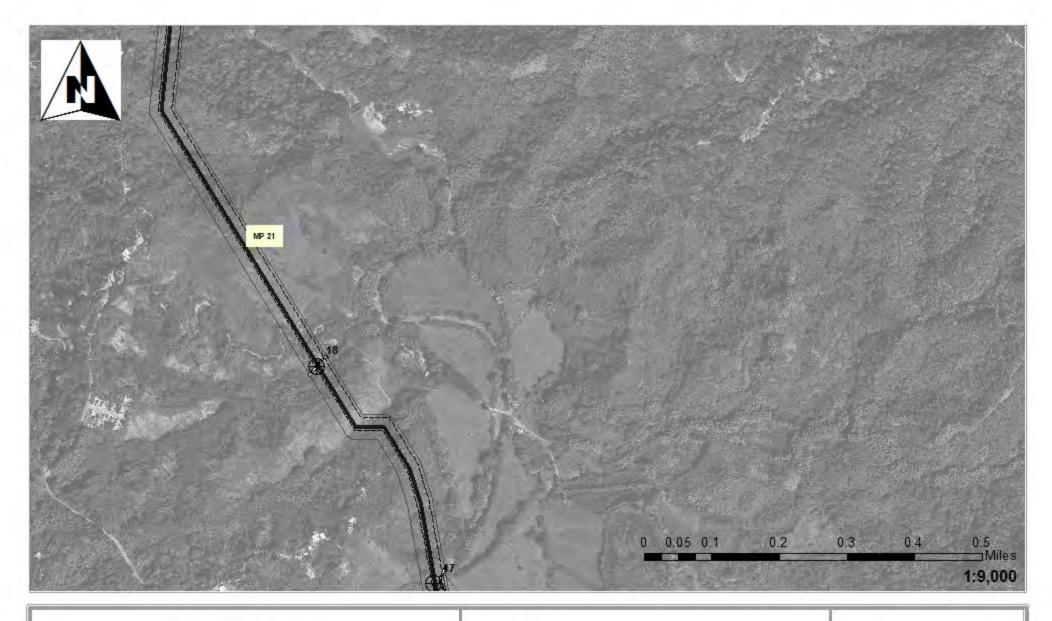
Wetland Impacts

Wetlands/ Waters No Fill Acres

Temporary Fill

0.10 Permanent Fill 0.00







Vía Verde Project (SAJ-2010-02881(IP-EWG))

Source: 2011. Coll Rivera Environmental Via Verde JD. 1957-82. USGS. Topo graphic Maps of the Puerto Rico Quadrangles. 1987. USFWS. National Wetland Inventory Maps. 2010. Puerto Rico Planning Board. Aerial Photographs.

Legend

- 24" Pipe

Workspace

HDD Crossing

Open Cut Crossing

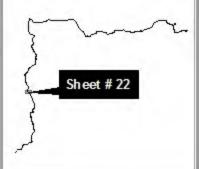
Drill Crossing




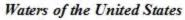
Wetlands/ Waters No Fill

Wetland Impacts Acres

Temporary Fill 0.10 Permanent Fill 0.00







Vía Verde Project (SAJ-2010-02881(IP-EWG))

Source: 2011. Coll Rivera Environmental Via Verde JD. 1957-82. USGS. Topo graphic Maps of the Puerto Rico Quadrangles. 1987. USFWS. National Wetland Inventory Mapas. 2010. Puerto Rico Planning Board. Aerial Photographs.

Legend

24" Pipe

Workspace

HDD Crossing

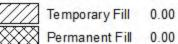
Open Cut Crossing

Drill Crossing




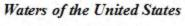
Wetlands/ Waters No Fill

Wetland Impacts Acres









Vía Verde Project (SAJ-2010-02881(IP-EWG))

Source: 2011. Coll Rivera Environmental Via Verde JD. 1957-82. USGS. Topo graphic Maps of the Puerto Rico Quadrangles. 1987. USFWS. National Wetland Inventory Maps. 2010. Puerto Rico Planning Board. Aerial Photographs.

Legend

- 24" Pipe

Workspace

HDD Crossing

Open Cut Crossing

Drill Crossing

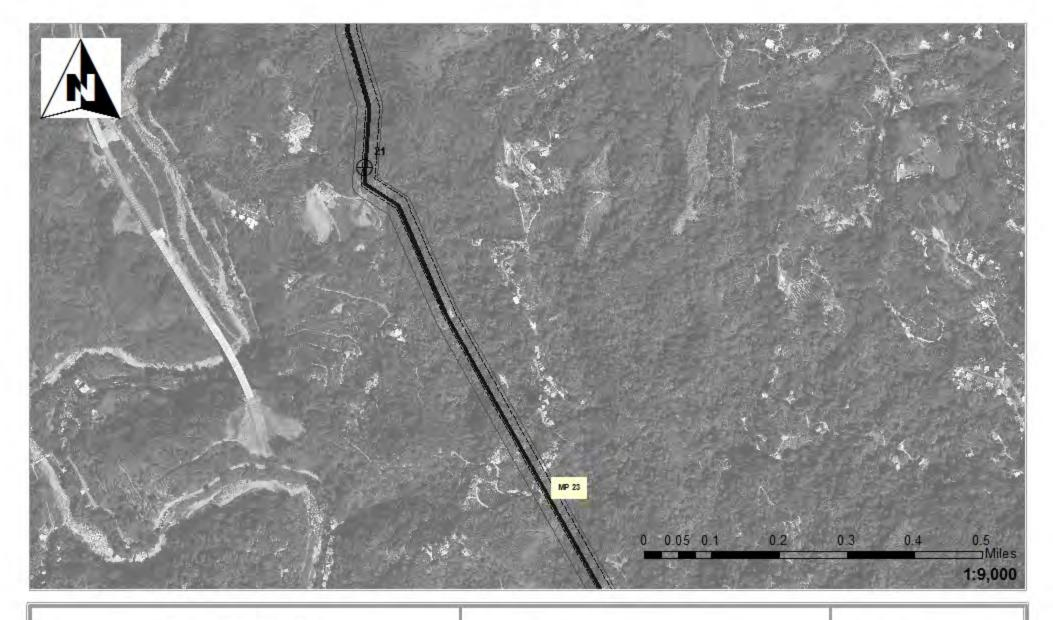


Wetlands/ Waters No Fill

Wetland Impacts Acres

Temporary Fill 0.10 Permanent Fill 0.00 Total 0.10

Sheet # 24





Vía Verde Project (SAJ-2010-02881(IP-EWG))

Source: 2011. Coll Rivera Environmental Via Verde JD. 1957-82. USGS. Topographic Maps of the Puerto Rico Quadrangles. 1967. USFWS. National Wetland Inventory Maps. 2010. Puerto Rico Planning Board. Aerial Photographs.

Legend

- 24" Pipe

Workspace

HDD Crossing

Open Cut Crossing

Drill Crossing




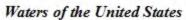
Wetlands/ Waters No Fill

Wetland Impacts Acres

Temporary Fill 0.05 Permanent Fill 0.00







Vía Verde Project (SAJ-2010-02881(IP-EWG))

Source: 2011. Coll Rivera Environmental Via Verde JD. 1957-82. USGS. Topo graphic Maps of the Puerto Rico Quadrangles. 1987. USFWS. National Wetland Inventory Maps. 2010. Puerto Rico Planning Board. Aerial Photographs.

Legend

- 24" Pipe

Workspace

HDD Crossing

Open Cut Crossing

Drill Crossing



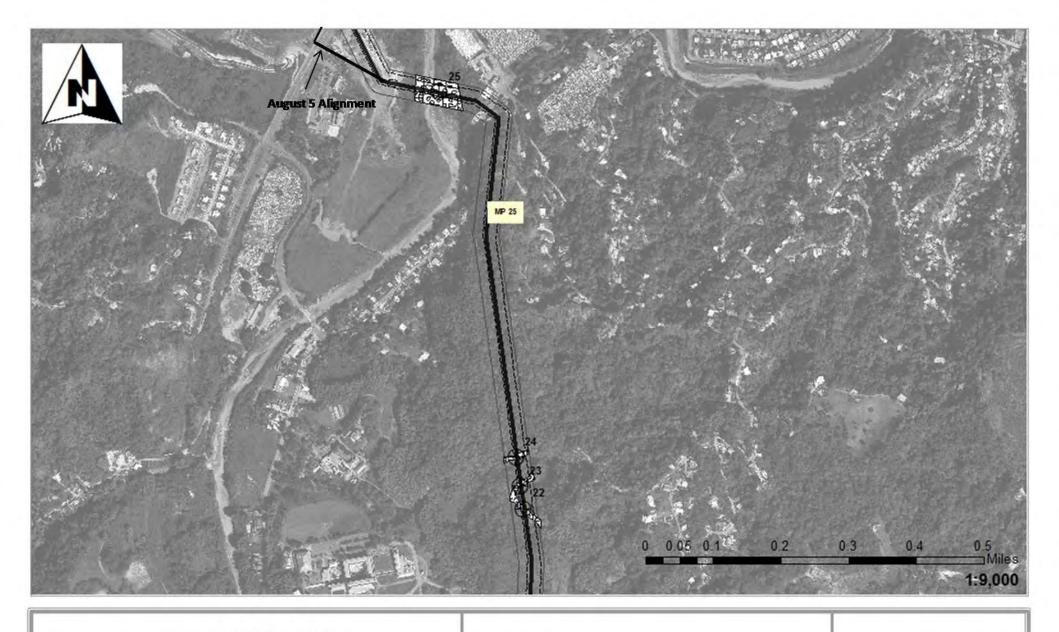
Wetlands/ Waters No Fill

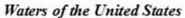
Wetland Impacts Acres

Temporary Fill 0.00 Permanent Fill 0.00

0.00 Total



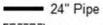




Via Verde Project (SAJ-2010-02881(IP-EWG))

Source: 2011. Coll Rivera Environmental Via Verde JD. 1957-82 USGS Topographic Maps of the Puerto Rico Quadrangles. 1987. USFWS, National Wetland Inventory Maps. 2010. Puerto Rico Planning Board, Aerial Photographs.

Legend



Workspace

HDD Crossing

Open Cut Crossing

Drill Crossing



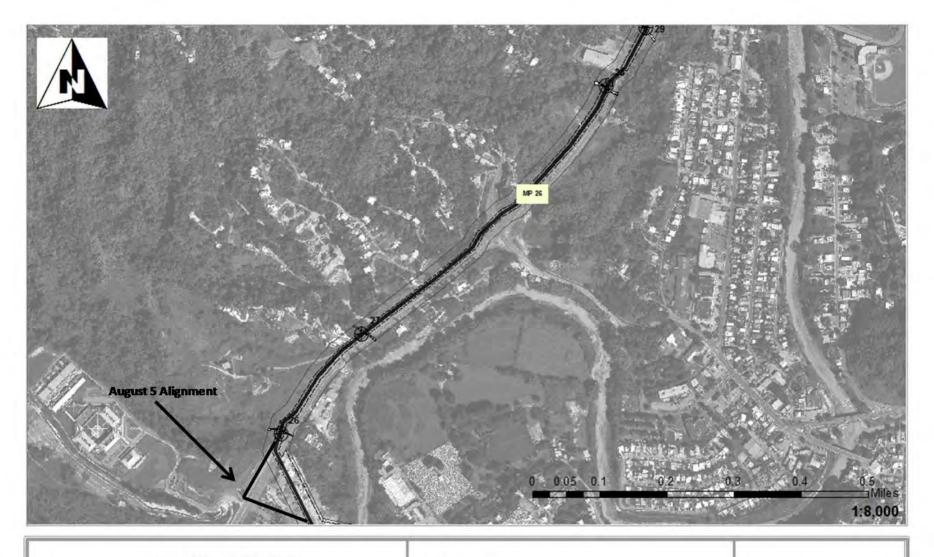
Wetlands/ Waters No Fill

Wetland Impacts Acres

Temporary Fill 0.8

Permanent Fill 0.00 Total 0.8





Waters of the United States

Impact Maps Sheet #28

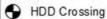
Vía Verde Project (SAJ-2010-02881(IP-EWG))

Source: 2011. Coll Rivera Environmental Via Verde JD. 1957-82 USGS Topographic Maps of the Puero Rico Quadrangles.
1987. USFWS. National Wetland inventory Maps.
2010. Puerto Rico Planning Board, Aerial Photographs.

Legend

24" Pipe





Open Cut Crossing

Drill Crossing

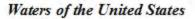


Wetlands/ Waters No Fill

Wetland Impacts Acres Temporary Fill 0.20 Permanent Fill 0.00 Total 0.20







Via Verde Project (SAJ-2010-02881(IP-EWG))

Source: 2011. Coll Rivera Environmental VIa Verde JD. 1957-82. USGS. Topographic Maps of the Puerto Rico Quadrangles. 1987. USFWS. Nat bna! Wetland Inventory Maps. 2010. Puerto Rico Planning Board. Aerial Photographs.

Legend

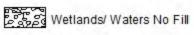
24" Pipe

Workspace

HDD Crossing

Open Cut Crossing


Drill Crossing

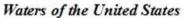


Wetland Impacts Acres

Temporary Fill 0.05
Permanent Fill 0.00







Via Verde Project (SAJ-2010-02881(IP-EWG))

Source: 2011. Coll Rivera Environmental Via Verde JD. 1957-82 USGS. Topographic Maps of the Puerto Rico Quadrangles. 1987. USFWS. National Wetland Inventory Maps. 2010. Puerto Rico Planning Board. Aerial Photographs.

Legend

24" Pipe

Workspace

HDD Crossing

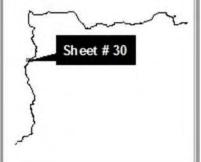
Open Cut Crossing


Drill Crossing

Wetlands/ Waters No Fill Wetland Impacts Acres

Temporary Fil 1.0

Permanent Fill 0.00 1.0 Total







Via Verde Project (SAJ-2010-02881(IP-EWG))

Source: 2011. Coll Rivera Environmental V(a Verde JD. 1957-82. USGS. Topographic Maps of the Puerto Rico Quadrangles. 1987. USFWS. National Wetland Inventory Maps. 2010. Puerto Rico Planning Board. Aerial Photographs.

Legend

24" Pipe

Workspace

HDD Crossing

Open Cut Crossing

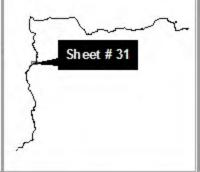
Drill Crossing




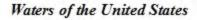
Wetlands/ Waters No Fill

Wetland Impacts Acres

Temporary Fill 0.10
Permanent Fill 0.00







Vía Verde Project (SAJ-2010-02881(IP-EWG))

Source: 2011. Coll Rivera Environmental VIa Verde JD. 1957-82. USGS. Topographic Maps of the Puerto Rico Quadrangles. 1987. USFWS. National Wetland Inventory Maps. 2010. Puerto Rico Planning Board. Aerial Photographs.

Legend



Workspace

HDD Crossing

Open Cut Crossing

Drill Crossing




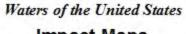
Wetlands/ Waters No Fill

Wetland Impacts Acres

Temporary Fill 0.00
Permanent Fill 0.00







Vía Verde Project (SAJ-2010-02881(IP-EWG))

Source: 2011. Coll Rivera Environmental Via Verde JD. 1957-82. USGS. Topo graphic Maps of the Puerto Rico Quadrangles. 1987. USFWS. National Wetland Inventory Maps. 2010. Puerto Rico Planning Board. Aerial Photographs.

Legend

- 24" Pipe

Workspace

HDD Crossing

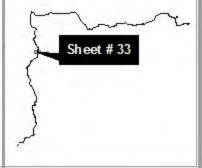
Open Cut Crossing


Drill Crossing

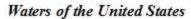
Wetlands/ Waters No Fill

Wetland Impacts Acres

Temporary Fill 0.05 Permanent Fill 0.00







Vía Verde Project (SAJ-2010-02881(IP-EWG))

Source: 2011. Coll Rivera Environmental Via Verde JD. 1957-82. USGS. Topo graphic Maps of the Puerto Rico Quadrangles. 1987. USFWS. National Wetland Inventory Mapas. 2010. Puerto Rico Planning Board. Aerial Photographs.

Legend

24" Pipe

Workspace

HDD Crossing

Open Cut Crossing

Drill Crossing




Wetlands/ Waters No Fill

Wetland Impacts Acres

Temporary Fill 0.00 Permanent Fill 0.00







Via Verde Project (SAJ-2010-02881(IP-EWG))

Source: 2011. Coll Rivera Environmental Via Verde JD. 1957-82. USGS. Topographic Maps of the Puerto Rico Quadrangles. 1987. USFWS. Nat bnal Wetland Inventory Maps. 2010. Puerto Rico Planning Board. Aerial Photographs.

Legend

24" Pipe

Workspace

HDD Crossing

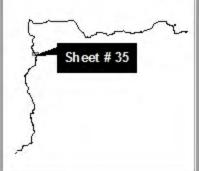
Open Cut Crossing

Drill Crossing

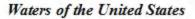
Wetlands/ Waters No Fill

Wetland Impacts Acres

Temporary Fill 0.00
Permanent Fill 0.00







Vía Verde Project (SAJ-2010-02881(IP-EWG))

Source: 2011. Coll Rivera Environmental VIa Verde JD. 1957-82. USGS. Topographic Maps of the Puerto Rico Quadrangles. 1987. USFWS. National Wetland Inventory Maps. 2010. Puerto Rico Planning Board. Aerial Photographs.

Legend

24" Pipe

Workspace

HDD Crossing

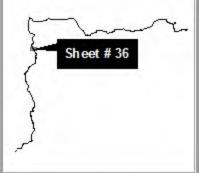
Open Cut Crossing


Drill Crossing

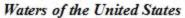
Wetlands/ Waters No Fill

Wetland Impacts Acres

Temporary Fill 0.00
Permanent Fill 0.00







Vía Verde Project (SAJ-2010-02881(IP-EWG))

Source: 2011. Coll Rivera Environmental Via Verde JD. 1957-82. USGS. Topo graphic Maps of the Puerto Rico Quadrangles. 1987. USFWS. National Wetland Inventory Maps. 2010. Puerto Rico Planning Board. Aerial Photographs.

Legend

24" Pipe

Workspace

HDD Crossing

Open Cut Crossing

→ Drill Crossing




Wetlands/ Waters No Fill

Wetland Impacts Acres

Temporary Fill 0.00 Permanent Fill 0.00

> Total 0.00







Vía Verde Project (SAJ-2010-02881(IP-EWG))

Source: 2011. Coll Rivera Environmental Via Verde JD. 1957-82. USGS. Topographic Maps of the Puerto Rico Quadrangles. 1987. USFWS. Nat bnal Wetland Inventory Maps. 2010. Puerto Rico Planning Board. Aerial Photographs.

Legend

24" Pipe

Workspace

HDD Crossing

Open Cut Crossing

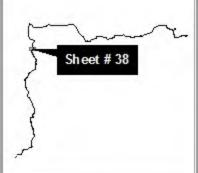
Drill Crossing

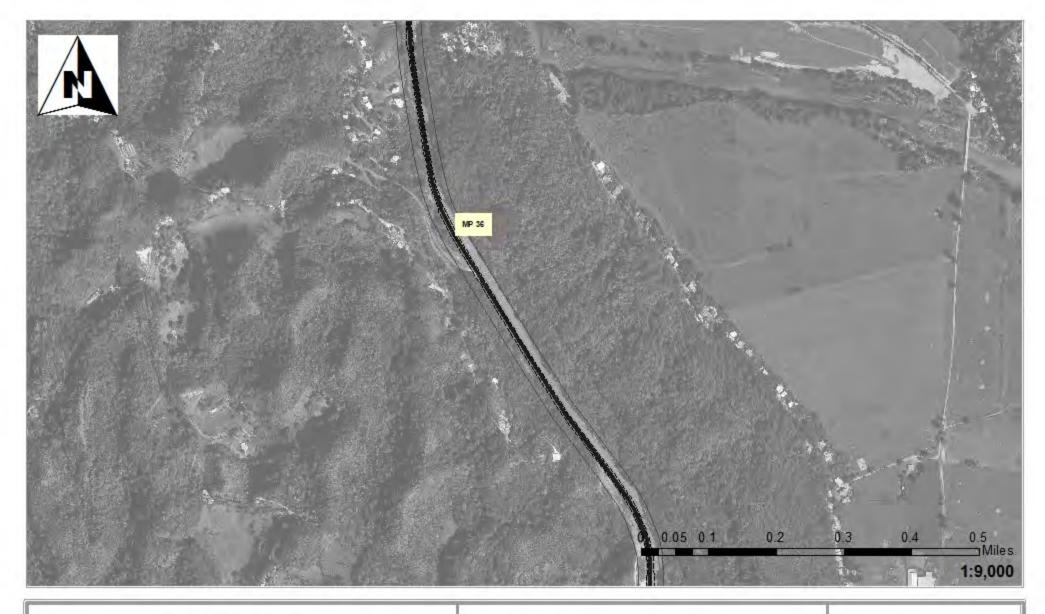
Wetlands/ Waters No Fill

Wetland Impacts Acres

Temporary Fill 0.00
Permanent Fill 0.00

Total 0.00







Via Verde Project (SAJ-2010-02881(IP-EWG))

Source: 2011. Coll Rivera Environmental VIa Verde JD. 1957-82. USGS. Topographic Maps of the Puerto Rico Quadrangles. 1987. USFWS. Nat bna I Wetland Inventory Maps. 2010. Puerto Rico Planning Board. Aerial Photographs.

Legend

24" Pipe

Workspace

HDD Crossing

Open Cut Crossing

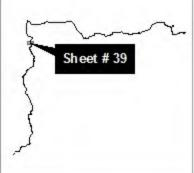
Drill Crossing

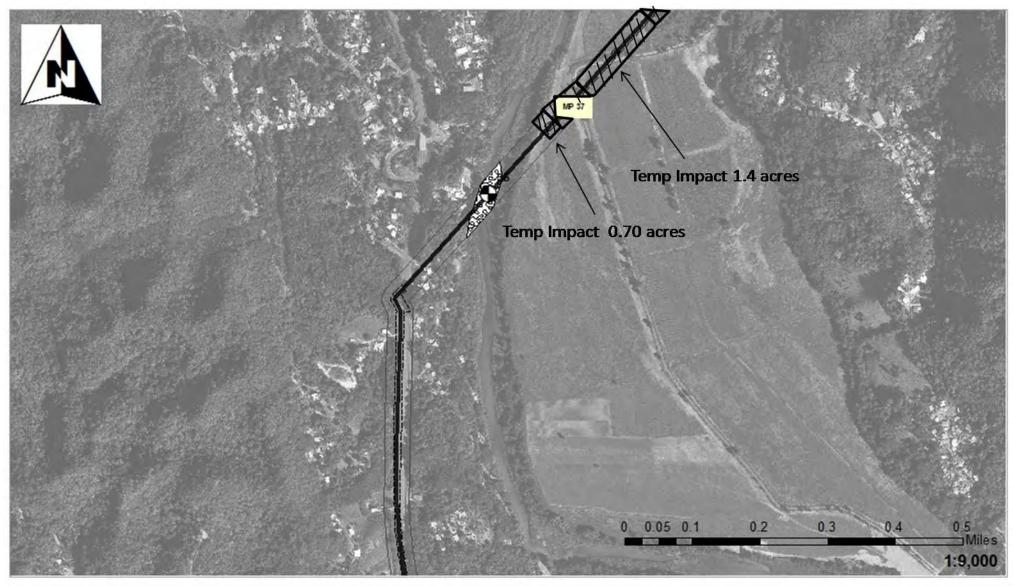
Wetlands/ Waters No Fill

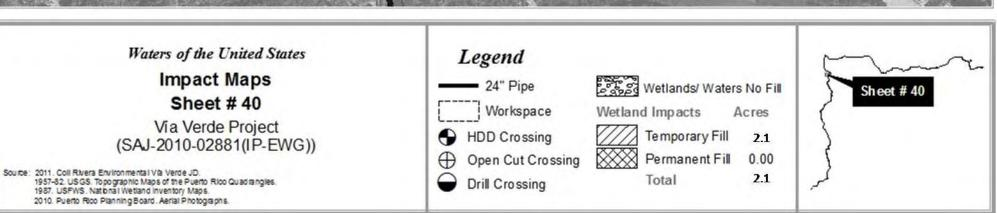
Wetland Impacts Acres

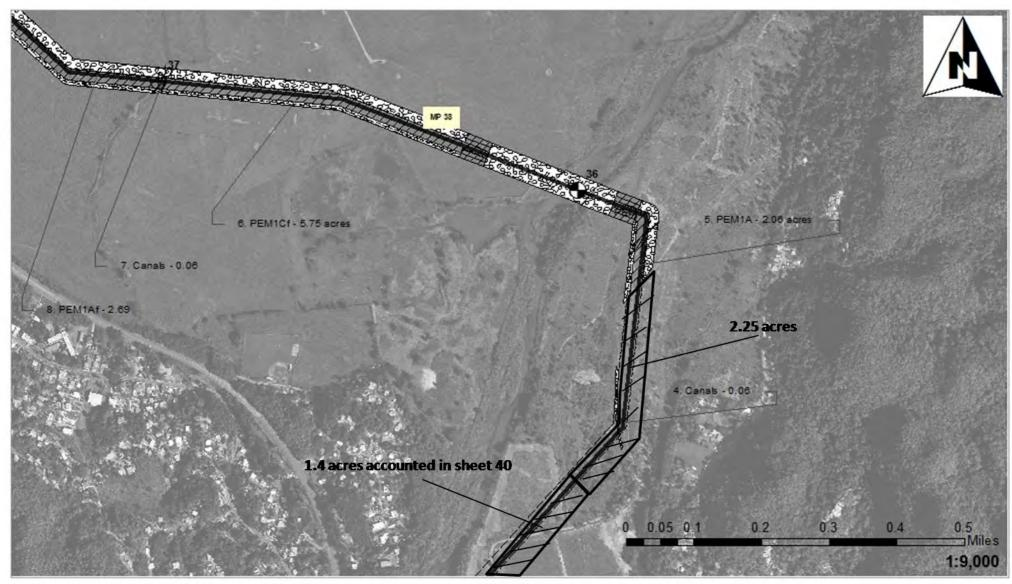
Temporary Fill 0.00
Permanent Fill 0.00

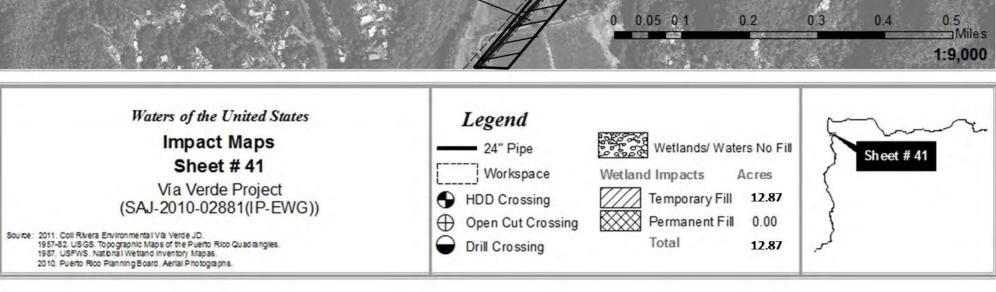
Total 0.00

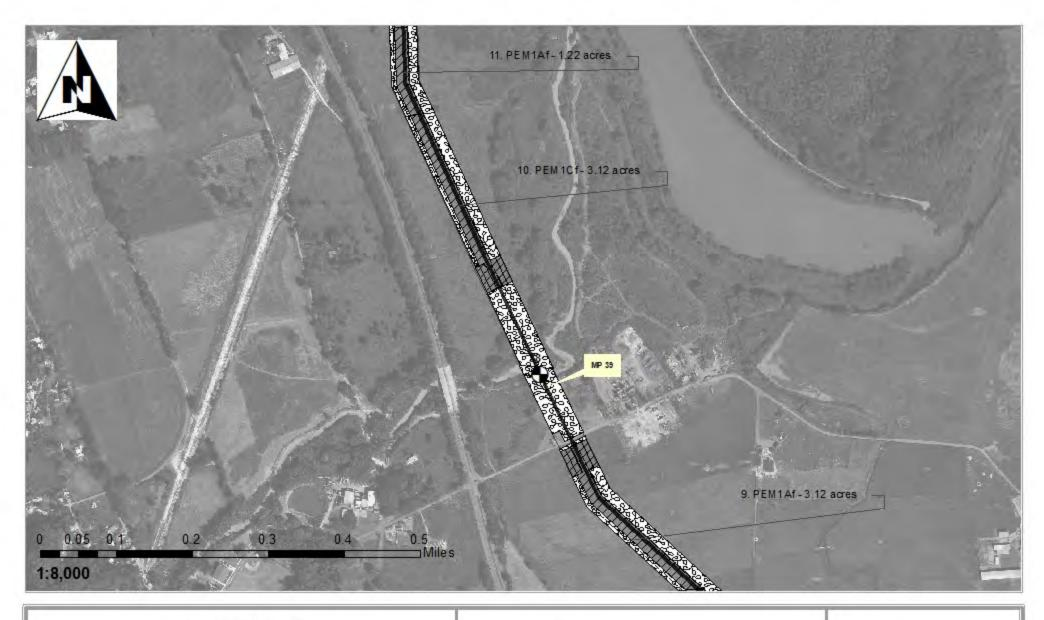


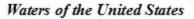












Via Verde Project (SAJ-2010-02881(IP-EWG))

Source: 2011. Coll Rivera Environmental Via Verde JD. 1957-82. USGS. Topo graphic Maps of the Puerto Rico Quadrangles. 1987. USFWS. Nat bnal Wetland Inventory Maps. 2010. Puerto Rico Planning Board. Aerial Photographs.

Legend

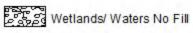
24" Pipe

Workspace

HDD Crossing

Open Cut Crossing

Drill Crossing



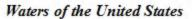
Wetland Impacts Acres

Temporary Fill 7.46
Permanent Fill 0.00

Total 7.46







Via Verde Project (SAJ-2010-02881(IP-EWG))

Source: 2011. Coll Rivera Environmental Via Verde JD. 1957-82 USGS. Topographic Maps of the Puerto Rico Quadrangles. 1987. USFWS. Nat bnal Wetland Inventory Maps. 2010. Puerto Rico Planning Board. Aerial Photographs.

Legend

24" Pipe

Workspace

HDD Crossing

Open Cut Crossing

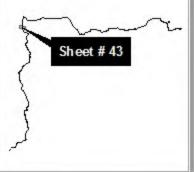
Drill Crossing

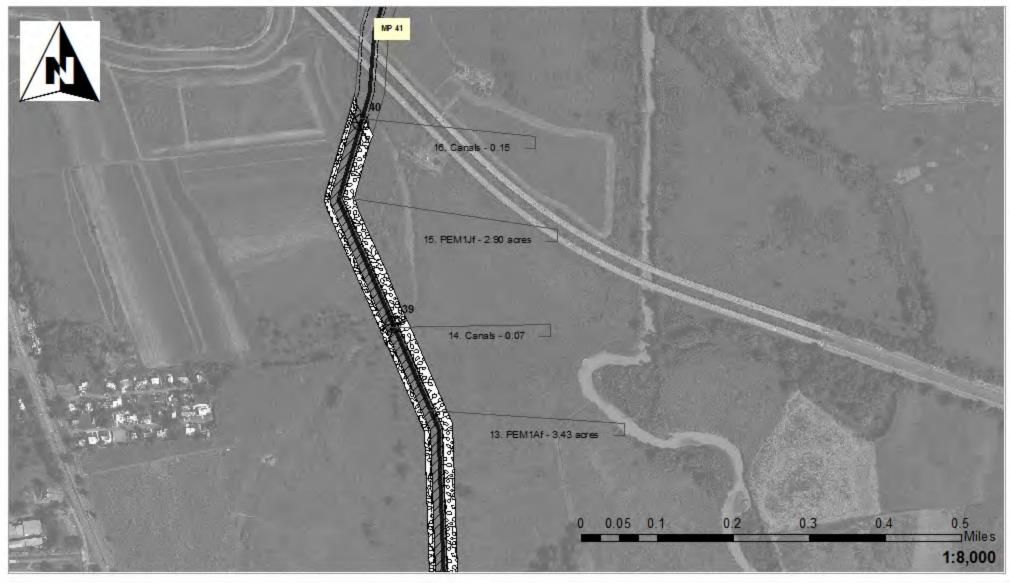
Wetlands/ Waters No Fill


Wetland Impacts Acres

Temporary Fill 7.71
Permanent Fill 0.00

Total 7.71







Source: 2011. Coll Rivera Environmental Via Verde JD. 1957-82. USGS. Topo graphic Maps of the Puerto Rico Quadrangles. 1987. USFWS. National Wetland Inventory Maps. 2010. Puerto Rico Planning Board. Aerial Photographs.

Legend

24" Pipe Workspace

HDD Crossing

Open Cut Crossing

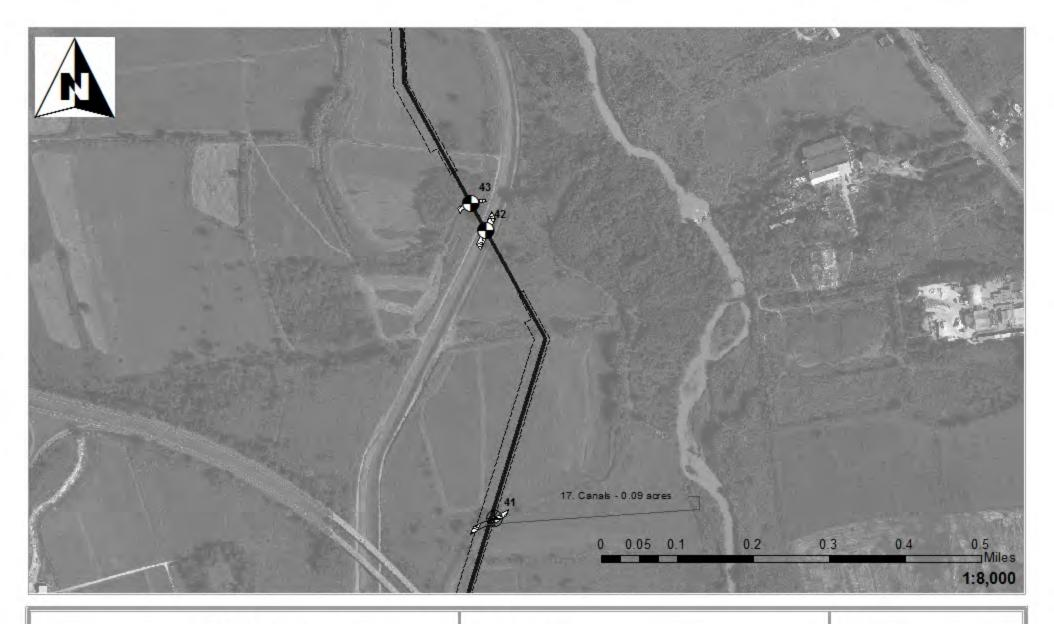
Drill Crossing



Temporary Fill 6.29

Permanent Fill 0.00 6.29 Total





Impact Maps Sheet #45

Vía Verde Project (SAJ-2010-02881(IP-EWG))

Source: 2011. Coll Rivera Environmental Via Verde JD. 1957-82. USGS. Topo graphic Maps of the Puerto Rico Quadrangles. 1987. USFWS. National Wetland inventory Maps. 2010. Puerto Rico Planning Board. Aerial Photographs.

Legend

24" Pipe

Workspace

HDD Crossing

Open Cut Crossing

Drill Crossing

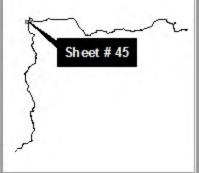
Wetlands/ Waters No Fill

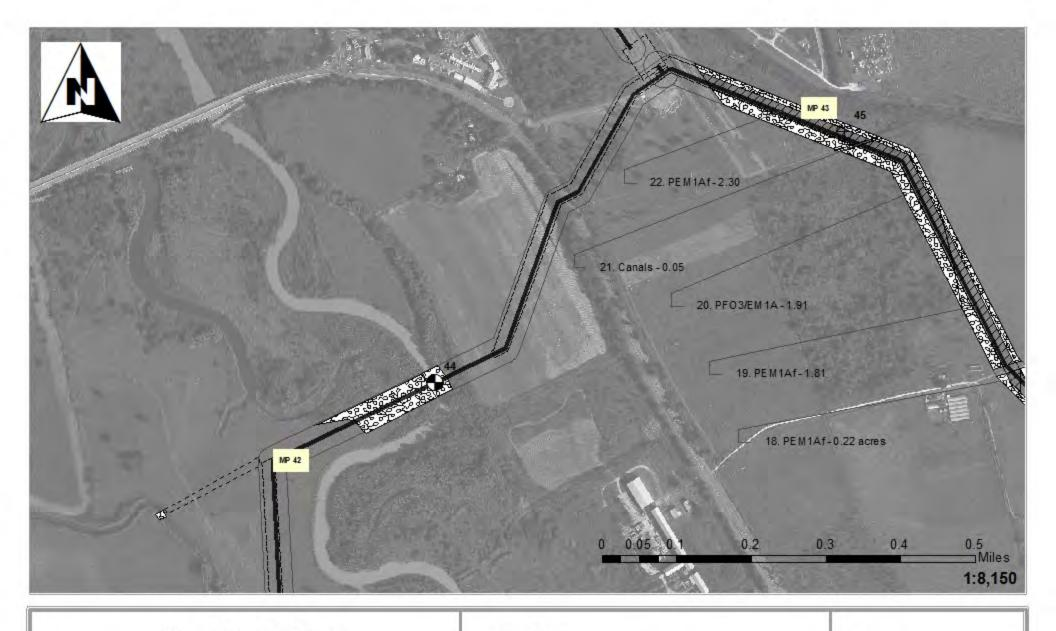
Wetland Impacts Acres

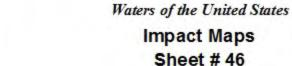
Temporary Fill 0.09

Permanent Fill 0.00

Total 0.09



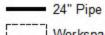




Vía Verde Project (SAJ-2010-02881(IP-EWG))

Source: 2011. Coll Rivera Environmental Via Verde JD. 1957-82. USGS. Topo graphic Maps of the Puerto Rico Quadrangles. 1987. USFWS. National Wetland Inventory Maps. 2010. Puerto Rico Planning Board. Aerial Photographs.

Legend



HDD Crossing

Drill Crossing

Workspace

Open Cut Crossing

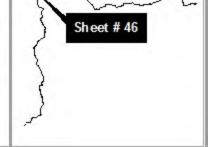
Wetlands/ Waters No Fill

Acres

Wetland Impacts

Temporary Fill 6.29

Permanent Fill 0.00 Total 6.29





Impact Maps Sheet # 47

Via Verde Project (SAJ-2010-02881(IP-EWG))

Source: 2011. Coll Rivera Environmental V/a Verde JD. 1957-82. US GS. Topographic Maps of the Puerto Rico Quadrangles. 1987. USFWS. Nat binal Wetland Inventory Maps. 2010. Puerto Rico Planning Board. Aerial Photographs.

Legend

24" Pipe

Workspace

HDD Crossing

Open Cut Crossing

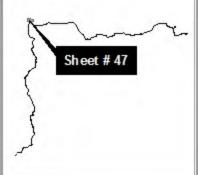
Drill Crossing

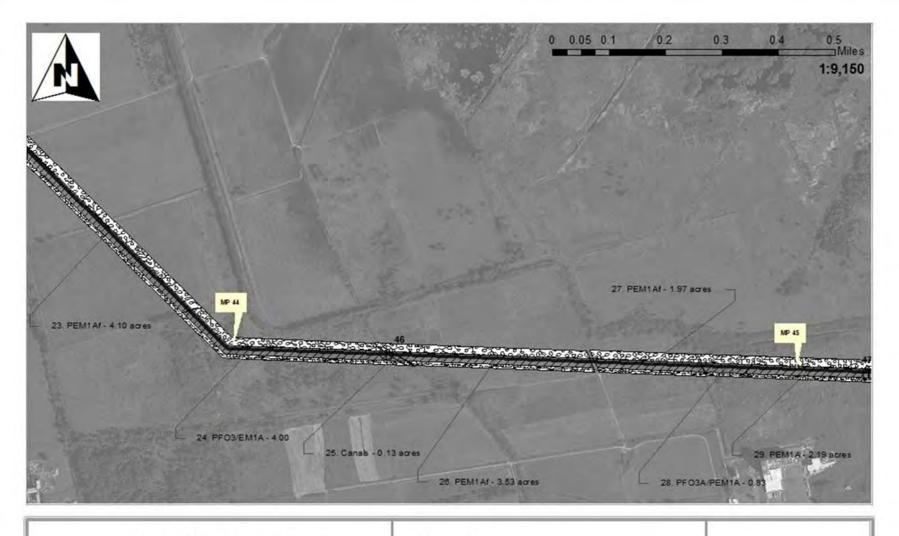
Wetlands/ Waters No Fill

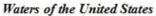
Wetland Impacts Acres

Temporary Fill 0.00
Permanent Fill 0.00

Total 0.00







Via Verde Project (SAJ-2010-02881(IP-EWG))

Source: 2011. Coll Rivera Environmental Via Verde JD. 1957-82. USGS. Topographic Maps of the Puerto Rico Quadrangles. 1987. USFWS. National Wetland Inventory Maps. 2010. Puerto Rico Planning Board. Aerial Photographs.

Legend

- 24" Pipe

Workspace

HDD Crossing

Open Cut Crossing

Drill Crossing

Wetlands/ Waters No Fill

16.75

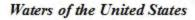
Wetland Impacts Acres

Temporary Fill 16.75 Permanent Fill 0.00

Total

Sheet # 48





Vía Verde Project (SAJ-2010-02881(IP-EWG))

Source: 2011. Coll Rivera Environmental Via Verde JD. 1957-82. USGS. Topo graphic Maps of the Puerto Rico Quadrangles. 1987. USFWS. National Wetland Inventory Maps. 2010. Puerto Rico Planning Board. Aerial Photographs.

Legend

- 24" Pipe

Workspace

HDD Crossing

Open Cut Crossing

Drill Crossing

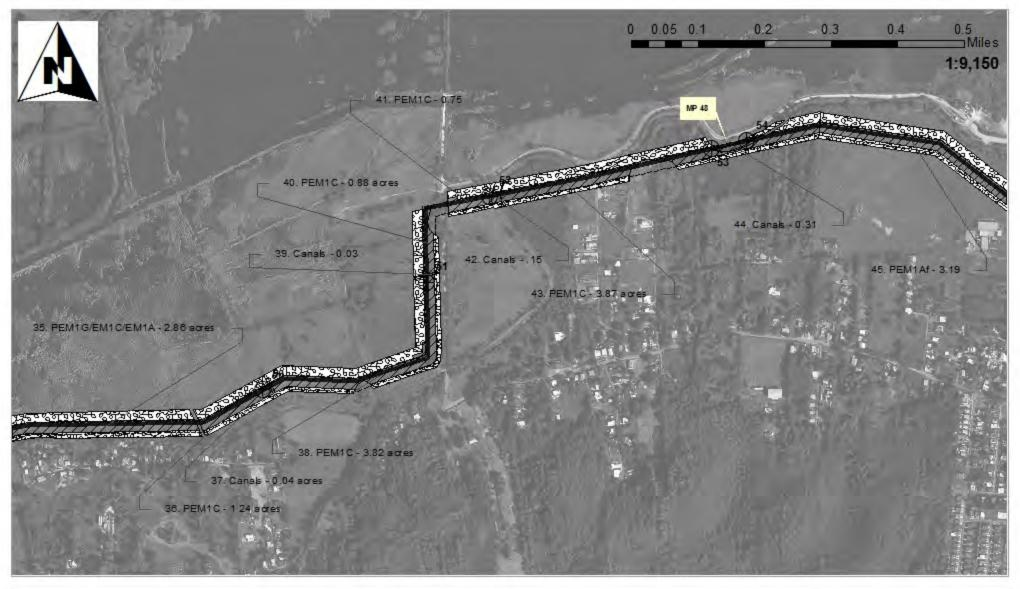
Wetlands/ Waters No Fill

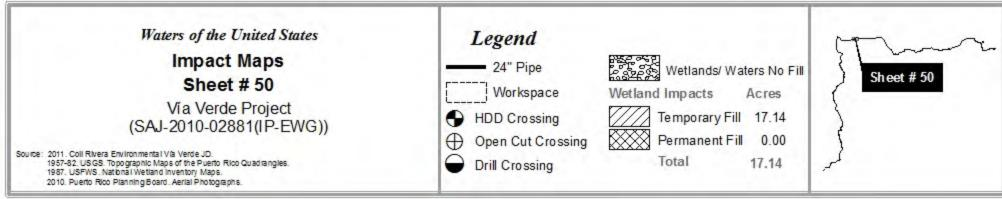
Wetland Impacts Acres

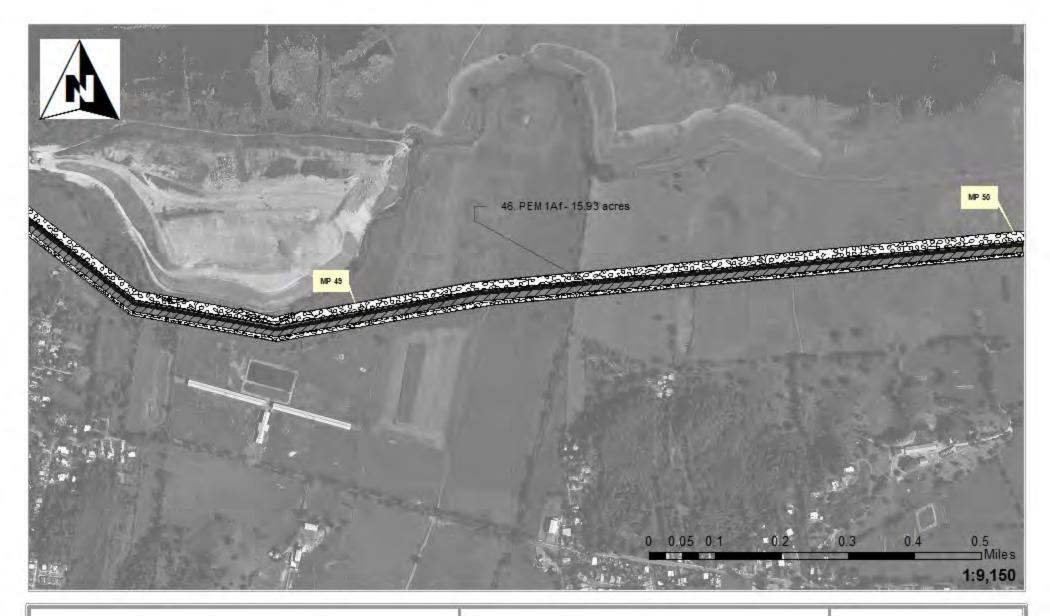
Temporary Fill 14.13

Permanent Fill 0.00 Total 14.13

Sheet # 49







Impact Maps Sheet # 51

Vía Verde Project (SAJ-2010-02881(IP-EWG))

Source: 2011. Coll Rivera Environmental Via Verde JD. 1957-82. USGS. Topo graphic Maps of the Puerto Rico Quadrangles. 1987. USFWS. Nat bnal Wetland Inventory Maps. 2010. Puerto Rico Planning Board. Aerial Photographs.

Legend

24" Pipe

Workspace

HDD Crossing

Open Cut Crossing

Drill Crossing

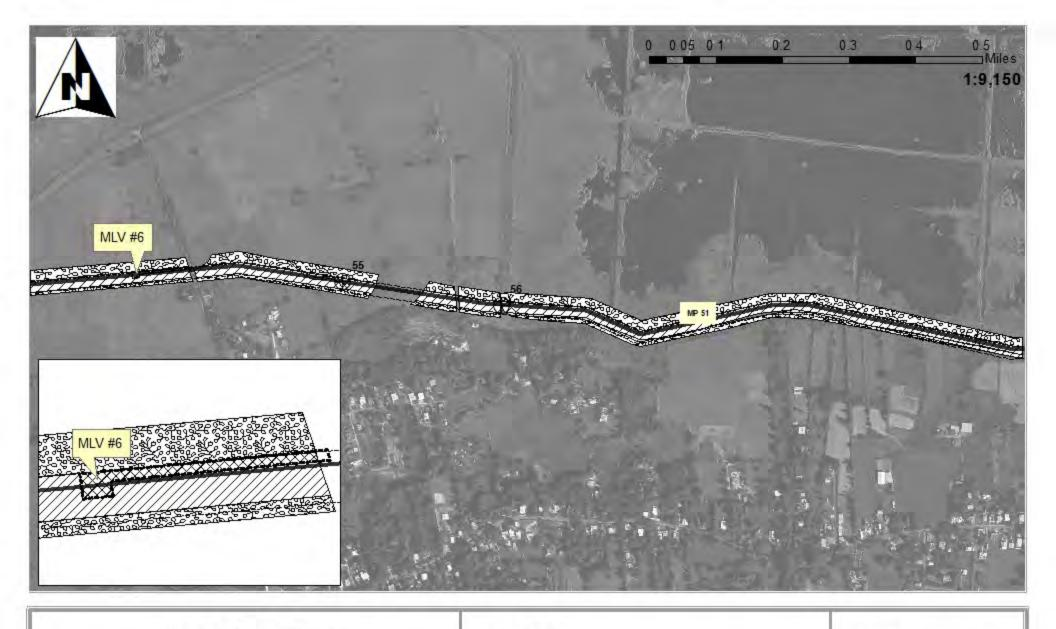
Wetlands/ Waters No Fill

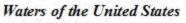
Wetland Impacts Acres

Temporary Fill 15.93
Permanent Fill 0.00

Total 15.93







Vía Verde Project (SAJ-2010-02881(IP-EWG))

Source: 2011. Coll Rivera Environmental Via Verde JD. 1957-82. USGS. Topo graphic Maps of the Puerto Rico Quadrangles. 1987. USFWS. National Wetland Inventory Maps. 2010. Puerto Rico Planning Board. Aerial Photographs.

Legend

- 24" Pipe

Workspace

HDD Crossing

Open Cut Crossing

Drill Crossing

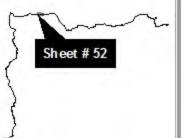
Wetlands/ Waters No Fill

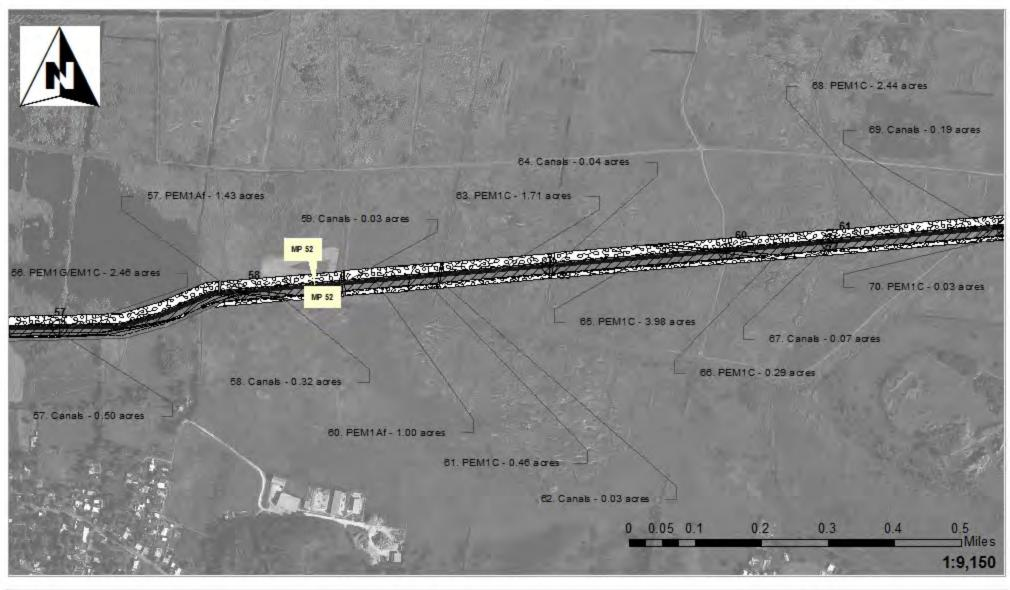
Wetland Impacts Acres

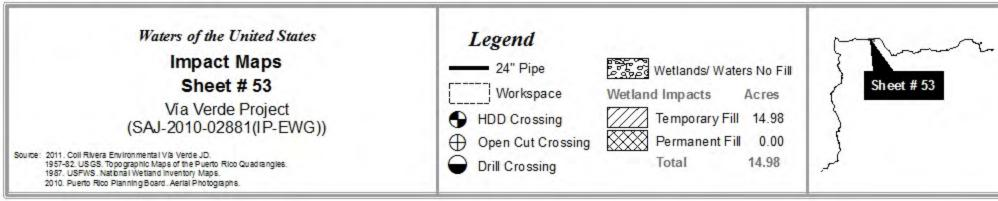
Temporary Fill 14.30

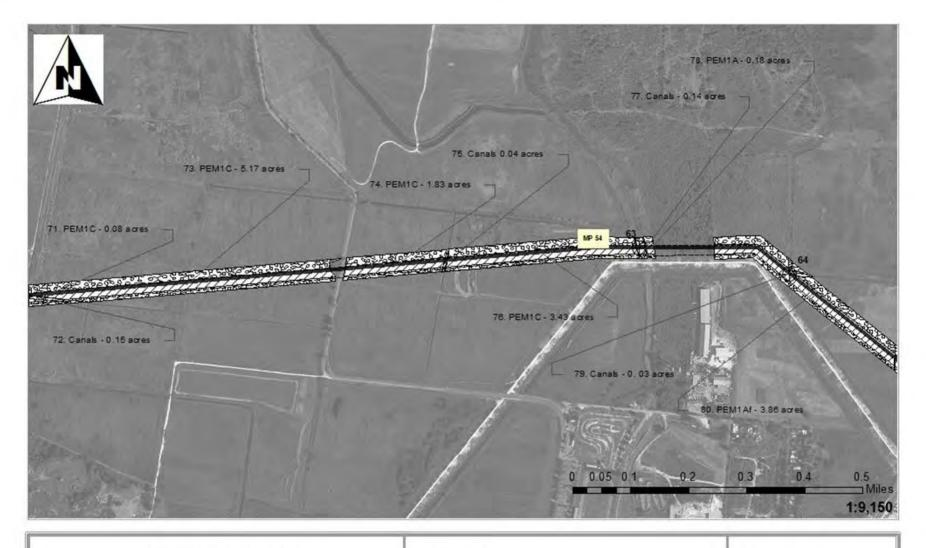
Permanent Fill 0.26

Total 14.56











Via Verde Project (SAJ-2010-02881(IP-EWG))

Source: 2011. Coll Rivera Environmental Vis Verde JD. 1957-82. USGS. Topo graphic Maps of the Puerto Rico Quadrangles. 1987. USFWS. National Wetland Inventory Maps. 2010. Puerto Rico Planning Board. Aerial Photographs.

Legend

- 24" Pipe

Workspace

HDD Crossing

Open Cut Crossing

Drill Crossing



Wetlands/ Waters No Fill

Acres


14.91

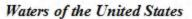
Wetland Impacts

Temporary Fill 14.91

Permanent Fill Total

Sheet # 54





Via Verde Project (SAJ-2010-02881(IP-EWG))

Source: 2011. Coll Rivera Environmental V/a Verde JD. 1957-82. USGS. Topographic Maps of the Puerto Rico Quadrangles. 1987. USFWS. Nat bna! Wetland Inventory Maps. 2010. Puerto Rico Planning Board. Aerial Photographs.

Legend

24" Pipe

Workspace

HDD Crossing

Open Cut Crossing

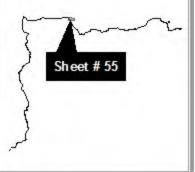
Drill Crossing

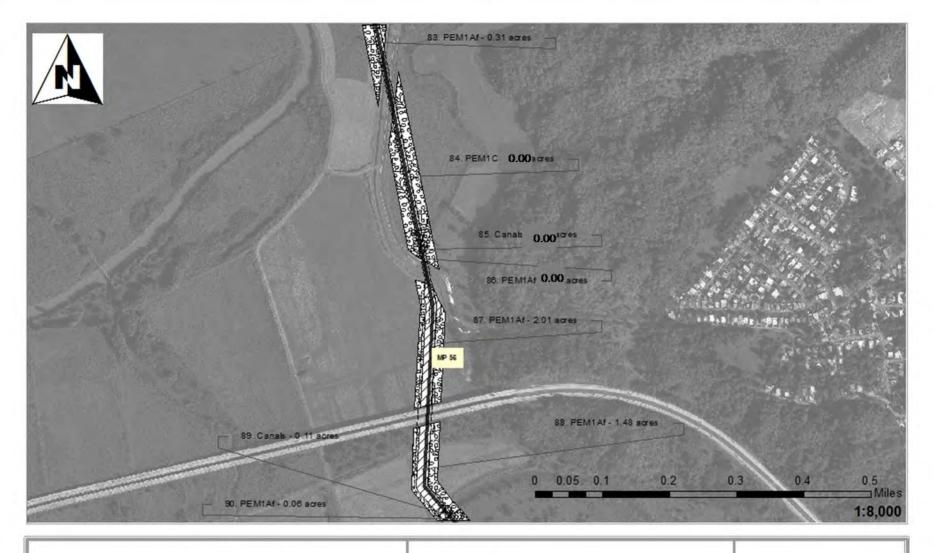
Wetlands/ Waters No Fill

Wetland Impacts Acres

Temporary Fill 6.94
Permanent Fill 0.00

Total 6.94





Impact Maps Sheet # 56

Via Verde Project (SAJ-2010-02881(IP-EWG))

Source: 2011. Coll Rivera Environmental Vis Verde JD. 1957-82. USGS. Topographic Maps of the Puerto Rioo Quadrangles. 1987. USFWS. National Wetland Inventory Maps. 2010. Puerto Rioo Planning Board. Aerial Photographs.

Legend

24" Pipe

Workspace

HDD Crossing

Open Cut Crossing

Drill Crossing

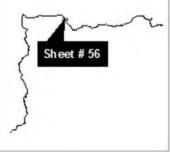
Wetlands/ Waters No Fill

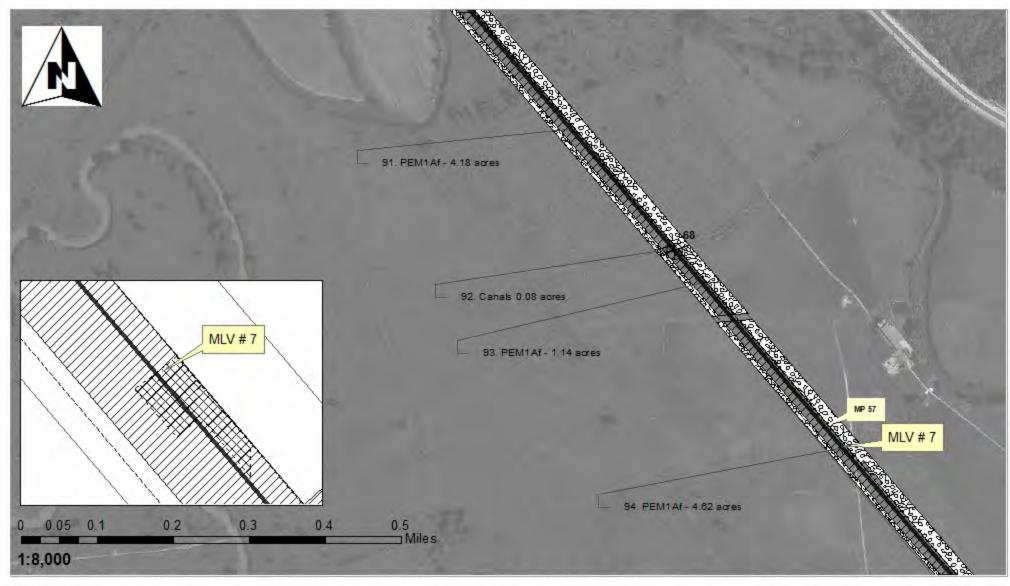
Wetland Impacts Acres

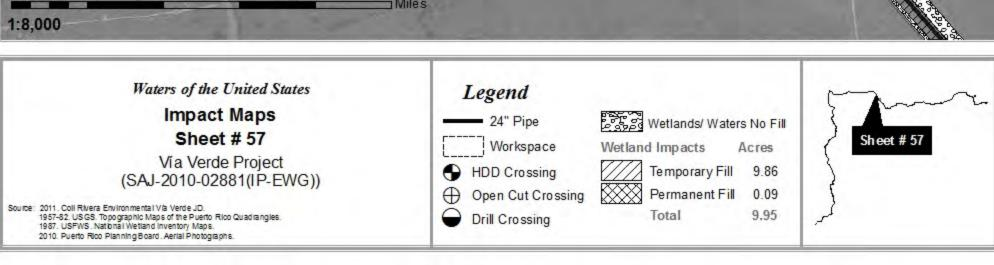
Temporary Fill 3.98

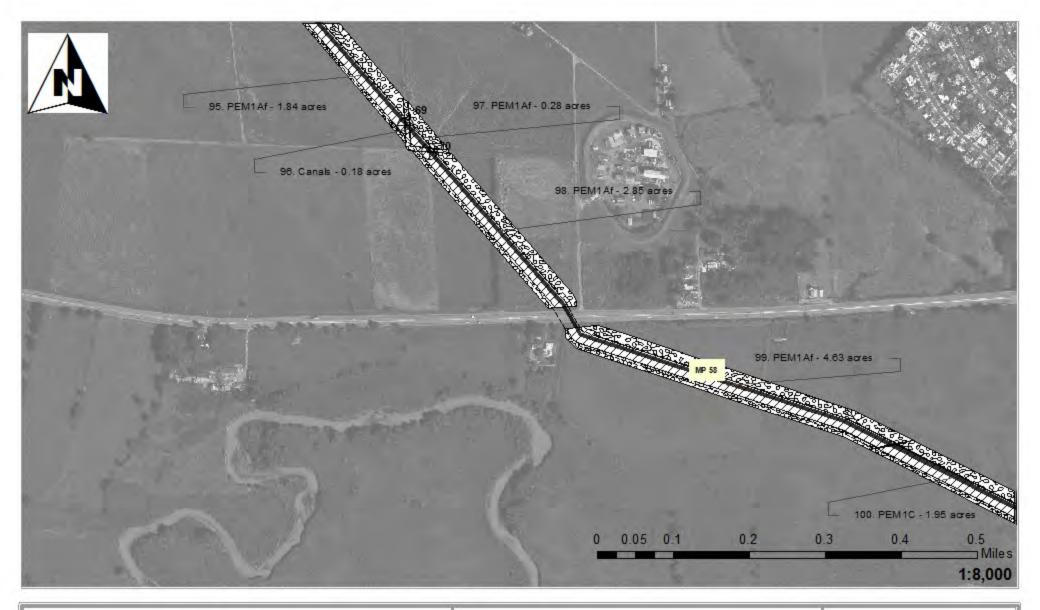
Permanent Fill 0.00

Total 3.98











Source: 2011. Coll Rivera Environmental V(a Verde JD. 1957-82. USGS. Topographic Maps of the Puerto Rico Quadrangles. 1987. USFWS. National Wetland Inventory Maps. 2010. Puerto Rico Planning Board. Aerial Photographs.



24" Pipe

Workspace

HDD Crossing

Open Cut Crossing

Drill Crossing

Wetlands/ Waters No Fill

Wetland Impacts Acres

Temporary Fill 11.73
Permanent Fill 0.00

Total 11.73







Via Verde Project (SAJ-2010-02881(IP-EWG))

Source: 2011. Coll Rivera Environmental IV(a Verde JD. 1957-82. USGS. Topographic Maps of the Puerto Rico Quadrangles. 1987. USFWS. National Wetland Inventory Maps. 2010. Puerto Rico Planning Board. Aertal Photographs.

Legend

24" Pipe

Workspace

HDD Crossing

Open Cut Crossing

Drill Crossing

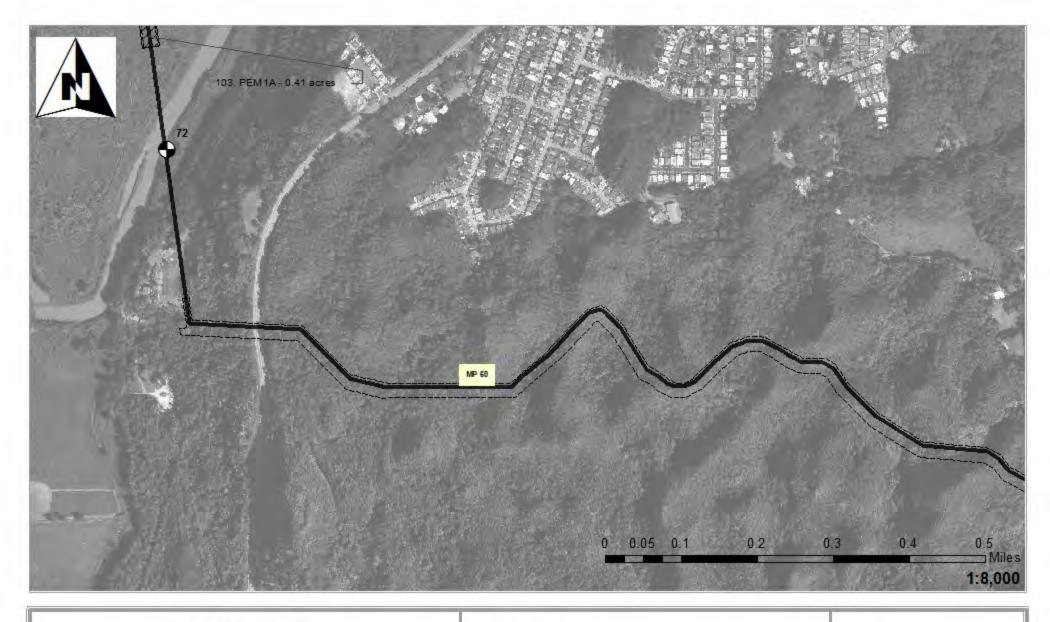
Wetlands/ Waters No Fill

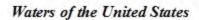
Wetland Impacts Acres

Temporary Fill 7.81
Permanent Fill 0.00

Total 7,81

Sheet # 59





Via Verde Project (SAJ-2010-02881(IP-EWG))

Source: 2011. Coll Rivera Environmental VIa Verde JD. 1957-82. USGS. Topographic Maps of the Puerto Rico Quadrangles. 1987. USFWS. National Wetland Inventory Maps. 2010. Puerto Rico Planning Board. Aerial Photographs.

Legend

24" Pipe

Workspace

HDD Crossing

Open Cut Crossing

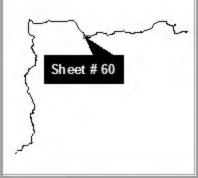
Drill Crossing


Wetlands/ Waters No Fill

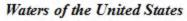
Wetland Impacts Acres

Temporary Fill 0.41
Permanent Fill 0.00

Total 0.41







Vía Verde Project (SAJ-2010-02881(IP-EWG))

Source: 2011. Coll Rivera Environmental Via Verde JD. 1957-82. USGS. Topo graphic Maps of the Puerto Rico Quadrangles. 1987. USFWS. National Wetland Inventory Maps. 2010. Puerto Rico Planning Board. Aerial Photographs.

Legend

- 24" Pipe

Workspace

HDD Crossing

Open Cut Crossing

Drill Crossing



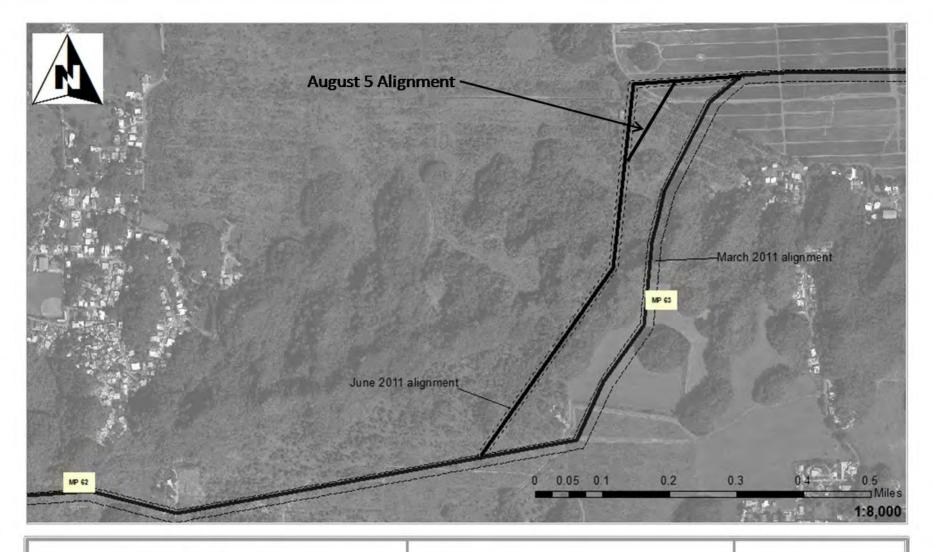
Wetlands/ Waters No Fill

Wetland Impacts Acres

Temporary Fill 0.00 Permanent Fill 0.00

Total 0.00





Impact Maps Sheet #62

Vía Verde Project (SAJ-2010-02881(IP-EWG))

Source: 2011. Coll Rivera Environmental Via Verde JD. 1957-82. US GS. Topographic Maps of the Puerto Rico Quadrangles. 1987. USFWS. National Wetland Inventory Maps. 2010. Puerto Rico Planning Board. Aerial Photographs.

Legend

24" Pipe



HDD Crossing

Open Cut Crossing

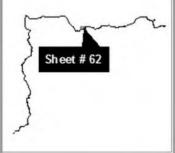
Drill Crossing




Wetlands/ Waters No Fill

Wetland Impacts Acres Temporary Fill 0.00 Permanent Fill 0.00

> Total 0.00





Impact Maps Sheet # 63

Via Verde Project (SAJ-2010-02881(IP-EWG))

Source: 2011. Coll Rivera Environmental Via Verde JD. 1957-82. USGS. Topographic Maps of the Puerto Rico Quadrangles. 1987. USFWS. Nat bnal Wetland Inventory Maps. 2010. Puerto Rico Planning Board. Aerial Photographs.

Legend

24" Pipe

Workspace

HDD Crossing

Open Cut Crossing

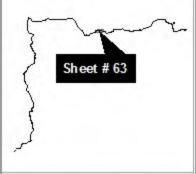
Drill Crossing

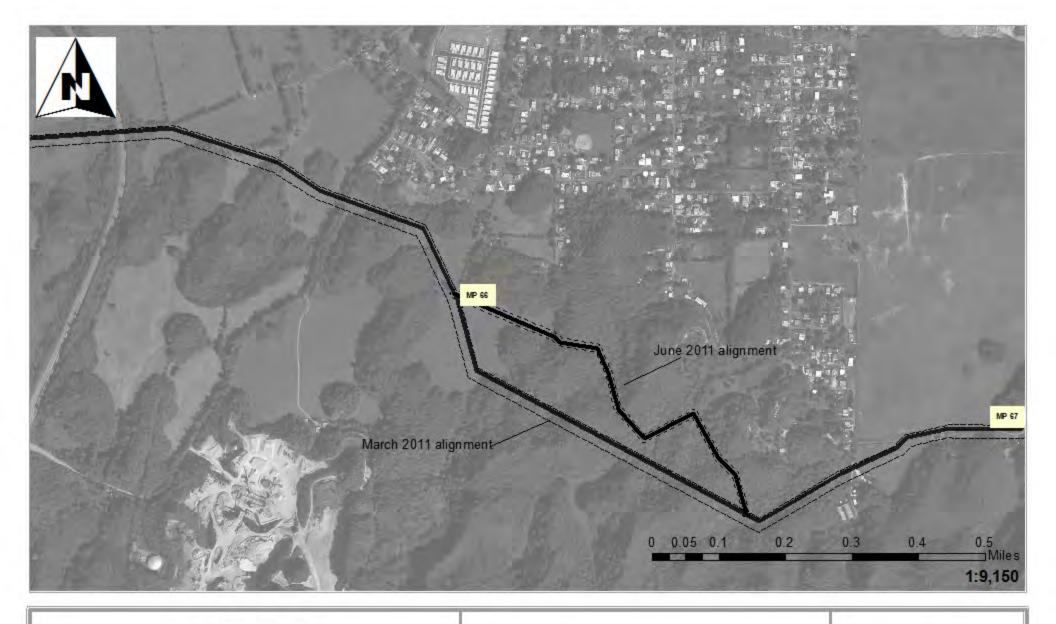
Wetlands/ Waters No Fill

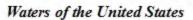
Wetland Impacts Acres

Temporary Fill 0.00
Permanent Fill 0.00

Total 0.00







Vía Verde Project (SAJ-2010-02881(IP-EWG))

Source: 2011. Coll Rivera Environmental Via Verde JD. 1957-82. USGS. Topo graphic Maps of the Puerto Rico Quadrangles. 1987. USFWS. National Wetland Inventory Maps. 2010. Puerto Rico Planning Board. Aerial Photographs.

Legend

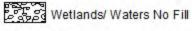
24" Pipe

Workspace

HDD Crossing

Open Cut Crossing

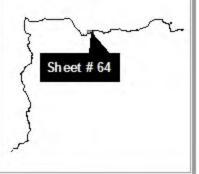
Drill Crossing

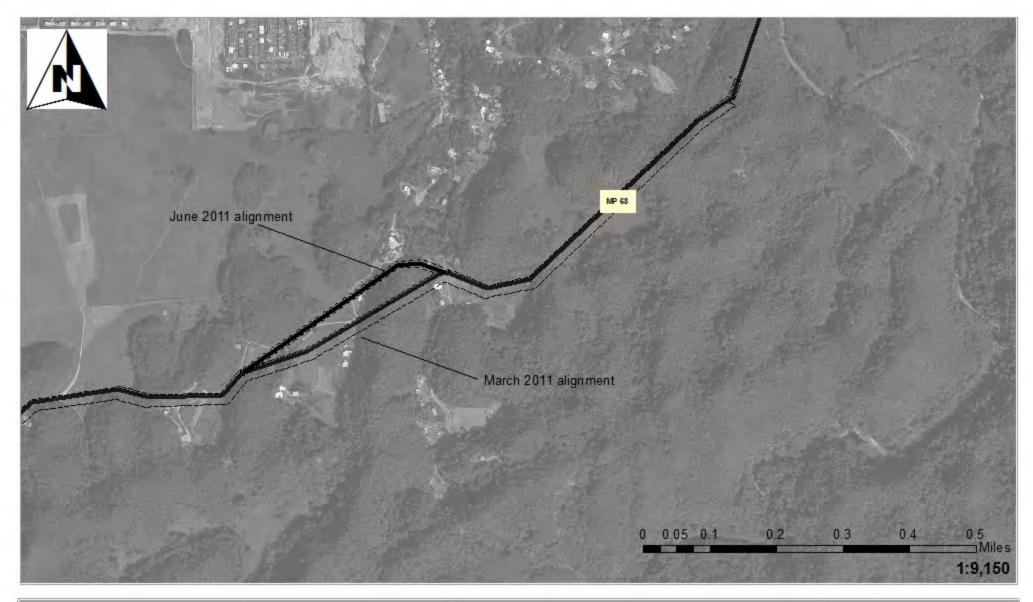


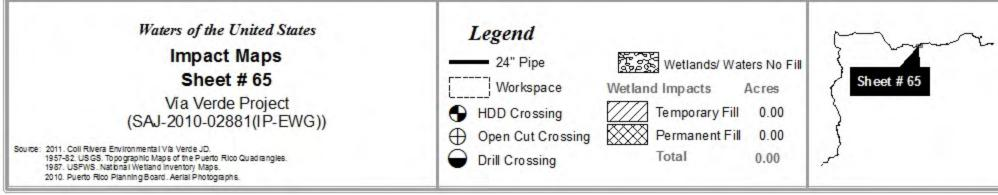
Wetland Impacts Acres

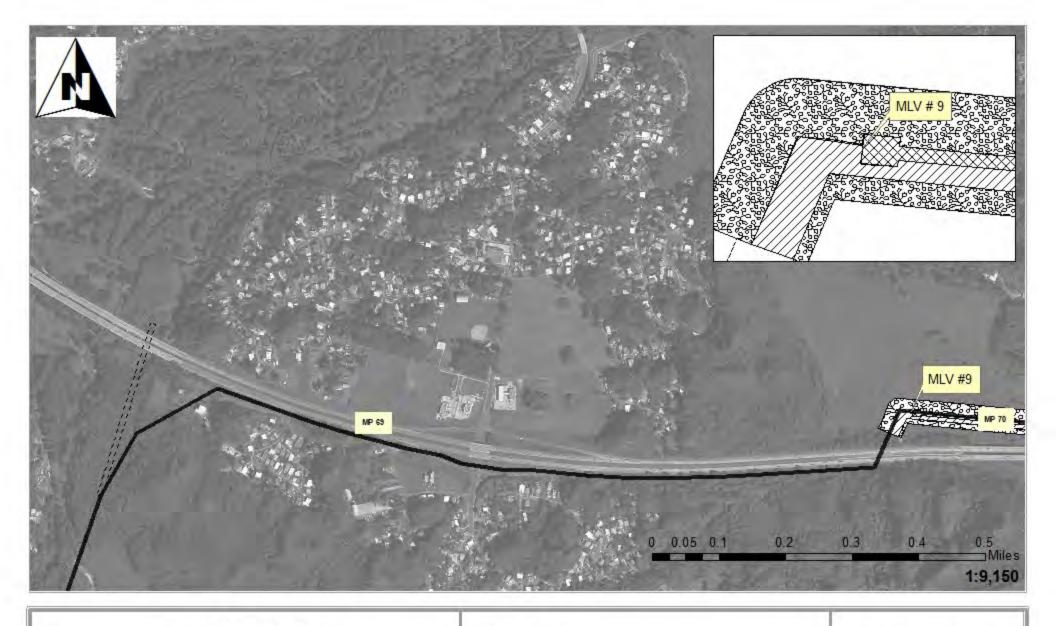
Temporary Fill 0.00 Permanent Fill 0.00

> Total 0.00









Impact Maps Sheet #66

Vía Verde Project (SAJ-2010-02881(IP-EWG))

Source: 2011. Coll Rivera Environmental Via Verde JD. 1957-82. USGS. Topo graphic Maps of the Puerto Rico Quadrangles. 1987. USFWS. National Wetland Inventory Maps. 2010. Puerto Rico Planning Board. Aerial Photographs.

Legend

- 24" Pipe Workspace

Wetlands/ Waters No Fill Wetland Impacts

Acres

HDD Crossing

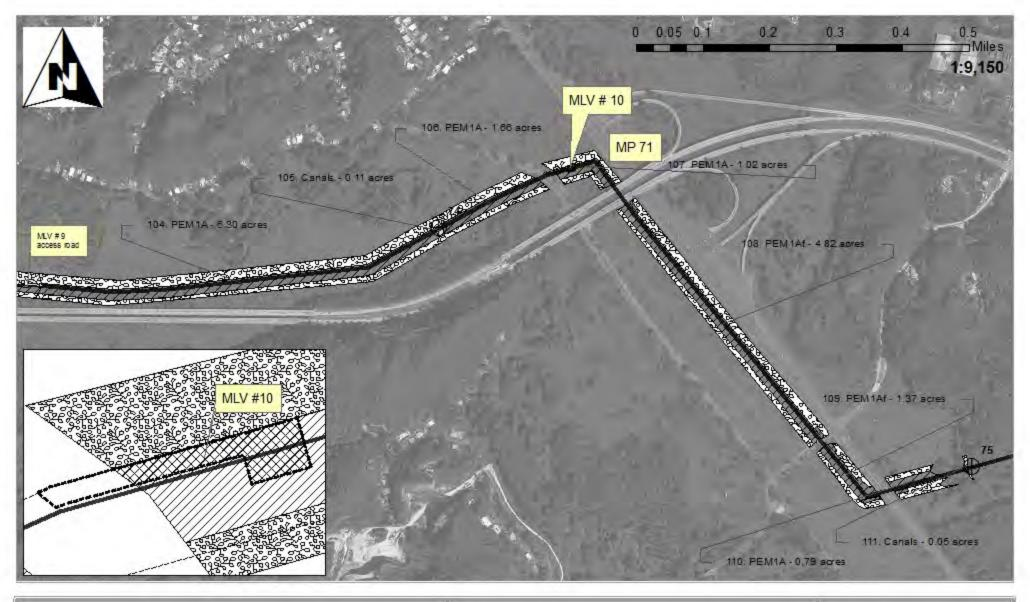
Temporary Fill 1.36

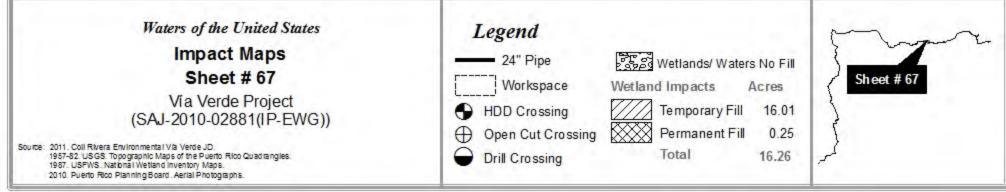
Open Cut Crossing Permanent Fill 0.55

Drill Crossing

Total 1.91












Vía Verde Project (SAJ-2010-02881(IP-EWG))

Source: 2011. Coll Rivera Environmental Via Verde JD. 1957-82. USGS. Topo graphic Maps of the Puerto Rico Quadrangles. 1987. USFWS. National Wetland Inventory Maps. 2010. Puerto Rico Planning Board. Aerial Photographs.

Legend



Workspace

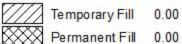
HDD Crossing Open Cut Crossing

Drill Crossing

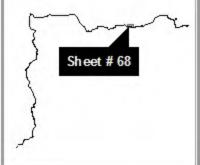


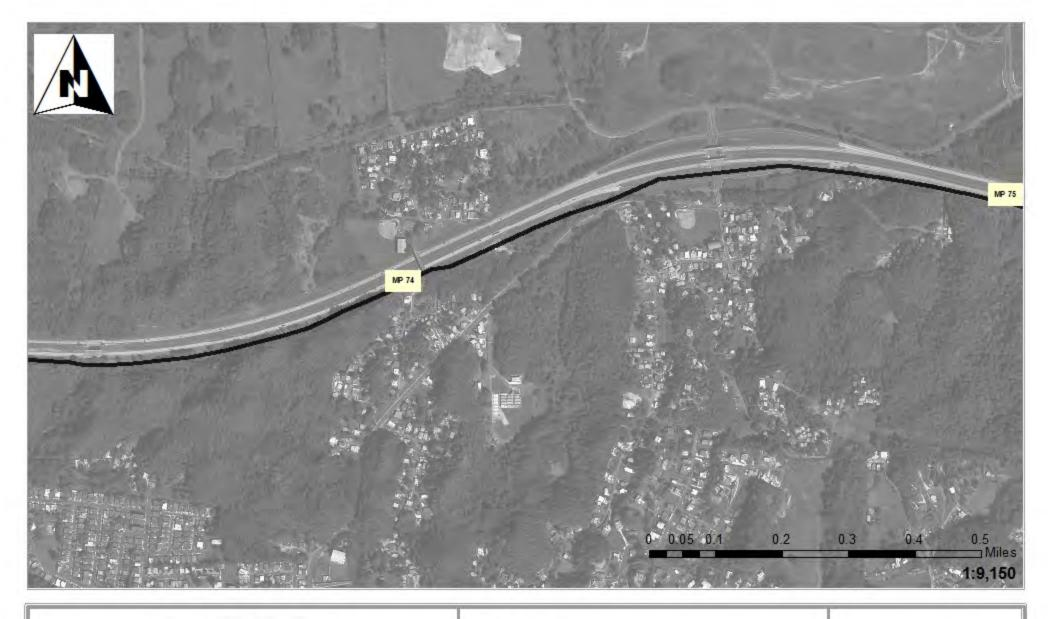
Wetlands/ Waters No Fill

Wetland Impacts Acres



Total 0.00





Impact Maps Sheet #69

Vía Verde Project (SAJ-2010-02881(IP-EWG))

Source: 2011. Coll Rivera Environmental Via Verde JD. 1957-82. USGS. Topo graphic Maps of the Puerto Rico Quadrangles. 1987. USFWS. National Wetland Inventory Mapas. 2010. Puerto Rico Planning Board. Aerial Photographs.

Legend

24" Pipe

Workspace

HDD Crossing

Open Cut Crossing

Drill Crossing



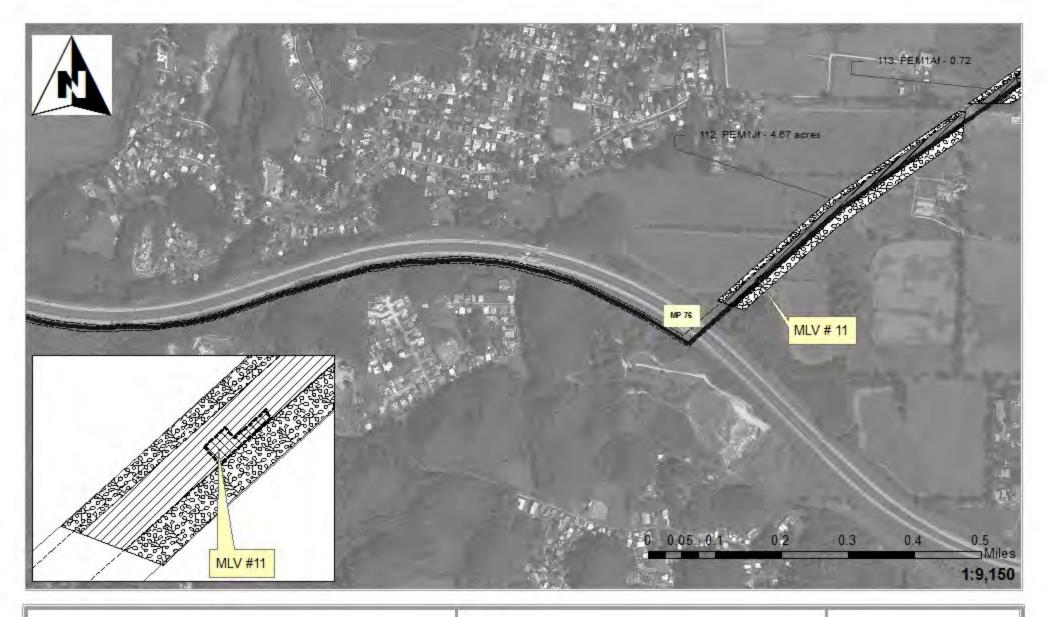
Wetlands/ Waters No Fill

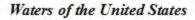
Wetland Impacts Acres

Temporary Fill 0.00 Permanent Fill 0.00

Total 0.00







Vía Verde Project (SAJ-2010-02881(IP-EWG))

Source: 2011. Coll Rivera Environmental V/a Verde JD. 1957-82. USGS. Topo graphic Maps of the Puerto Rico Quadrangles. 1987. USFWS. National Wetland Inventory Maps. 2010. Puerto Rico Planning Board. Aerial Photographs.

Legend

- 24" Pipe

Workspace

HDD Crossing

Open Cut Crossing

Drill Crossing

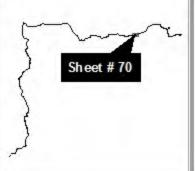


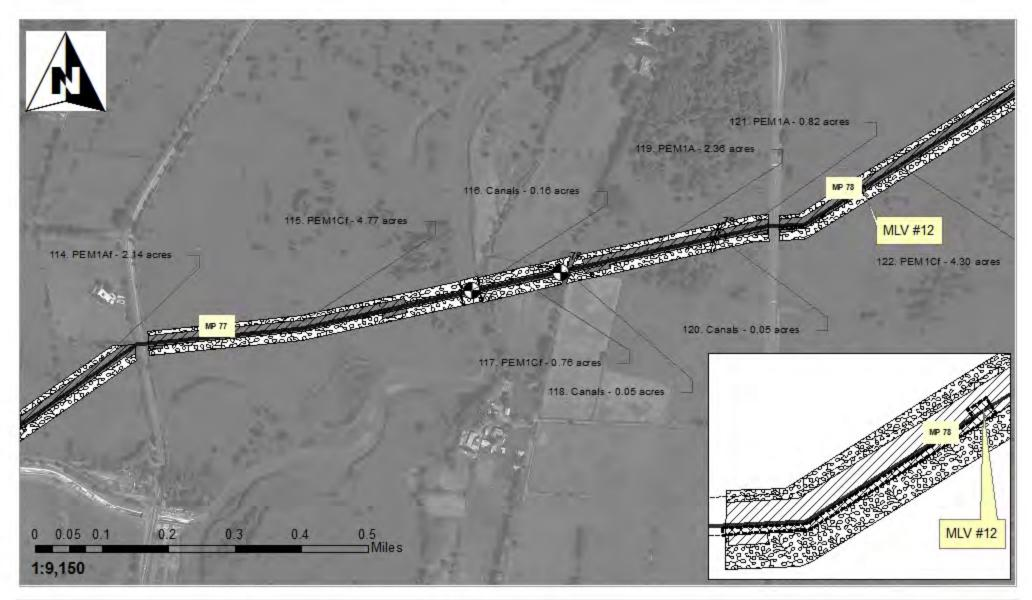
Wetlands/ Waters No Fill

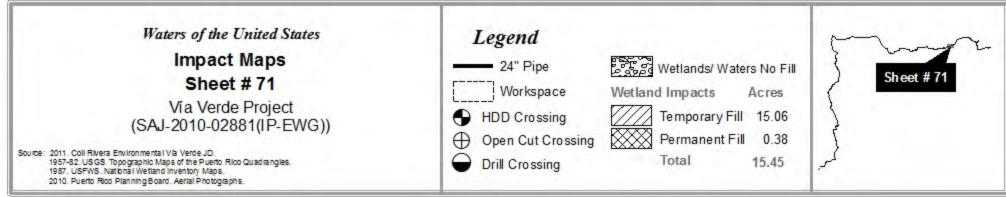
Wetland Impacts Acres

Temporary Fill 5.19 Permanent Fill 0.10

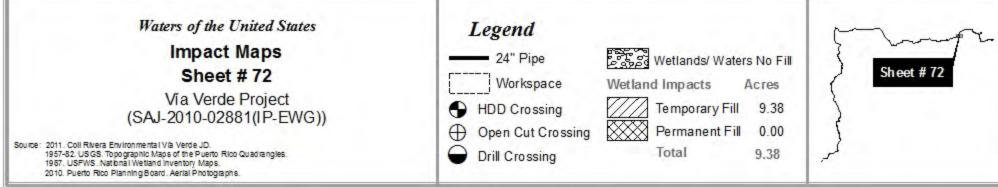
Total 5.29

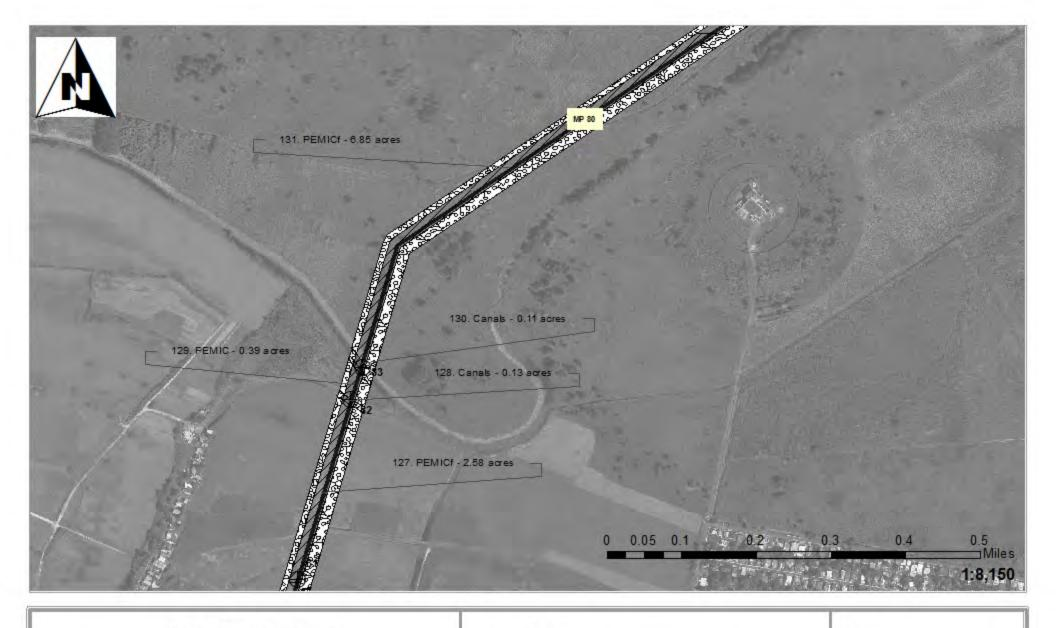


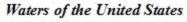












Via Verde Project (SAJ-2010-02881(IP-EWG))

Source: 2011. Coll Rivera Environmental V (a Verde JD. 1957-82. USGS. Topographic Maps of the Puerto Rico Quadrangles. 1987. USFWS. Nat bna! Wetland inventory Maps. 2010. Puerto Rico Planning Board. Aerial Photographs.

Legend

24" Pipe

Workspace

HDD Crossing

Open Cut Crossing

Drill Crossing

Wetlands/ Waters No Fill

Wetland Impacts Acres

Temporary Fill 10.06
Permanent Fill 0.00

Total 10.06

Sheet # 73



Impact Maps Sheet # 74

Via Verde Project (SAJ-2010-02881(IP-EWG))

Source: 2011. Coll Rivera Environmental VIa Verde JD. 1957–82. US GS. Topo graphic Maps of the Puerto Rico Quadrangles. 1987. USFWS. Nat bina I Wetland Inventory Maps. 2010. Puerto Rico Planning Board. Aerial Photographs.

Legend

24" Pipe

Workspace

HDD Crossing

Open Cut Crossing

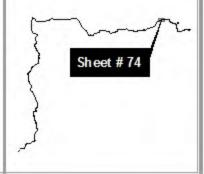
Drill Crossing

Wetlands/ Waters No Fill

Wetland Impacts Acres

Temporary Fill 11.69
Permanent Fill 0.00

Total 11.69





Impact Maps Sheet # 75

Vía Verde Project (SAJ-2010-02881(IP-EWG))

Source: 2011. Coll Rivera Environmental Via Verde JD. 1957-82. USGS. Topographic Maps of the Puerto Rico Quadrangles. 1987. USFWS. Nat bnal Wetland Inventory Maps. 2010. Puerto Rico Planning Board. Aerial Photographs.

Legend

24" Pipe

Workspace

HDD Crossing

Open Cut Crossing

Drill Crossing

Wetlands/ Waters No Fill

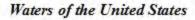
Wetland Impacts Acres

Temporary Fill 0.00
Permanent Fill 0.00

Total 0.00







Via Verde Project (SAJ-2010-02881(IP-EWG))

Source: 2011. Coll Rivera Environmental VIa Verde JD. 1957-82. USGS. Topographic Maps of the Puerto Rico Quadrangles. 1987. USFWS. National Wetland Inventory Maps. 2010. Puerto Rico Planning Board. Aerial Photographs.

Legend

24" Pipe

Workspace

HDD Crossing

Open Cut Crossing

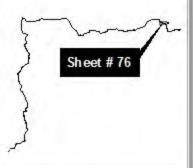
Drill Crossing

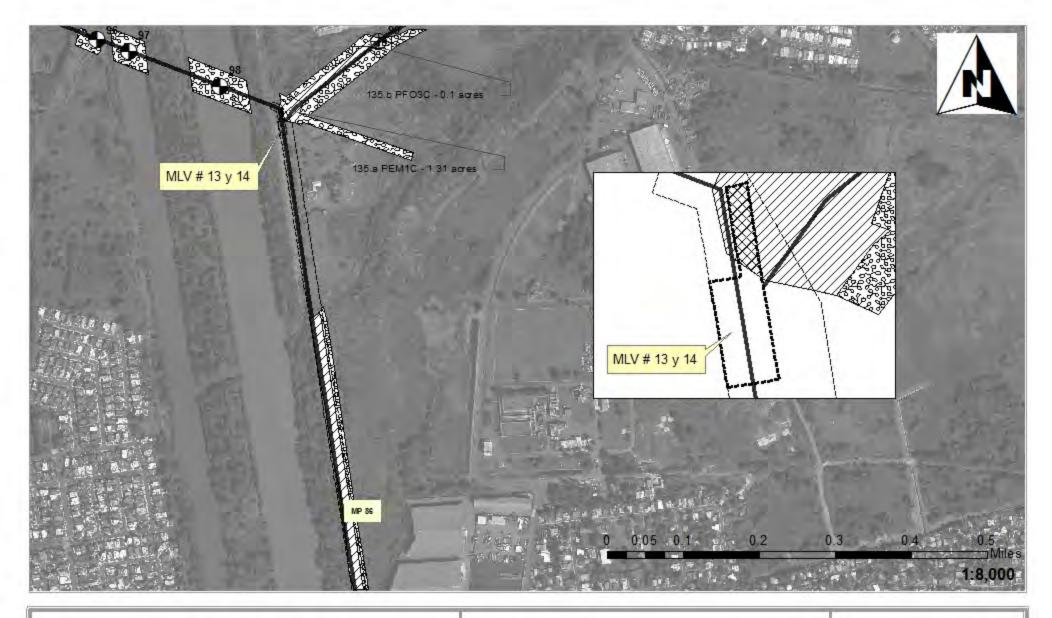
Wetlands/ Waters No Fill

Wetland Impacts Acres

Temporary Fill 0.00
Permanent Fill 0.00

Total 0.00







Vía Verde Project (SAJ-2010-02881(IP-EWG))

Source: 2011. Coll Rivera Environmental IV(a Verde JD. 1957-82. USGS. Topographic Maps of the Puerto Rico Quadrangles. 1987. USFWS. National Wetland Inventory Maps. 2010. Puerto Rico Planning Board. Aertal Photographs.

Legend

24" Pipe

Workspace

HDD Crossing

Open Cut Crossing

Drill Crossing

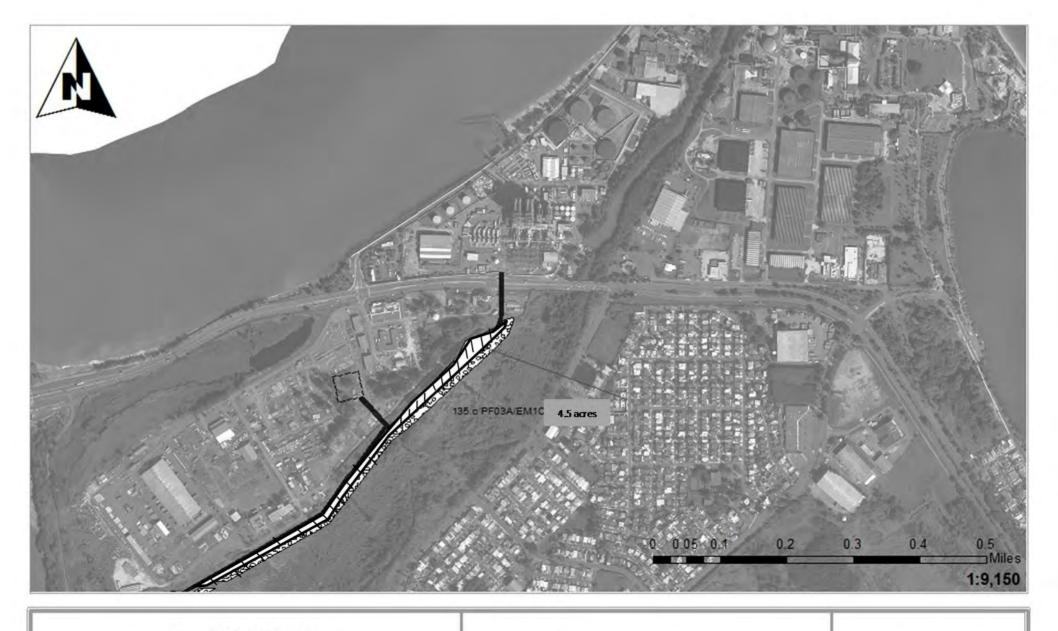
Wetlands/ Waters No Fill

Wetland Impacts Acres

Temporary Fill 4.35
Permanent Fill 0.04

Total 4.39





Impact Maps Sheet #78

Vía Verde Project (SAJ-2010-02881(IP-EWG))

Source: 2011. Coll Rivera Environmental Va Verde JD. 1957-82, USGS. Topographic Maps of the Puerto Rico Quadrangles. 1987. USFWS, National Wetland Inventory Maps. 2010. Puerto Rico Planning Board. Aerial Photographs.

Legend





Wetland No Fill

Workspace

Wetland Impacts

Acres

4.5

HDD Crossing

Temporary Fill 4.5 Permanent Fill 0.00

Open Cut Crossing Drill Crossing

Total





Impact Maps Sheet # 79

Via Verde Project (SAJ-2010-02881(IP-EWG))

Source: 2011. Coll Rivera Environmental Via Verde JD. 1957-82. USGS. Topographic Maps of the Puerto Rico Quadrangles. 1987. USFWS. Nat bna! Wetland Inventory Mapas. 2010. Puerto Rico Planning Board. Aerial Photographs.

Legend

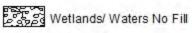
24" Pipe

Workspace

♣ HDD Crossing

Open Cut Crossing

Drill Crossing



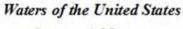
Wetland Impacts Acres

Temporary Fill 6.06
Permanent Fill 0.00

Total 6.06







Vía Verde Project (SAJ-2010-02881(IP-EWG))

Source: 2011. Coll Rivera Environmental Va Verde JD. 1957-82. USGS. Topo graphic Maps of the Puerto Rico Quadrangles. 1987. USFWS. National Wetland Inventory Maps. 2010. Puerto Rico Planning Board. Aerial Photographs.

Legend

24" Pipe

Workspace

HDD Crossing

Open Cut Crossing

Drill Crossing



Wetlands/ Waters No Fill

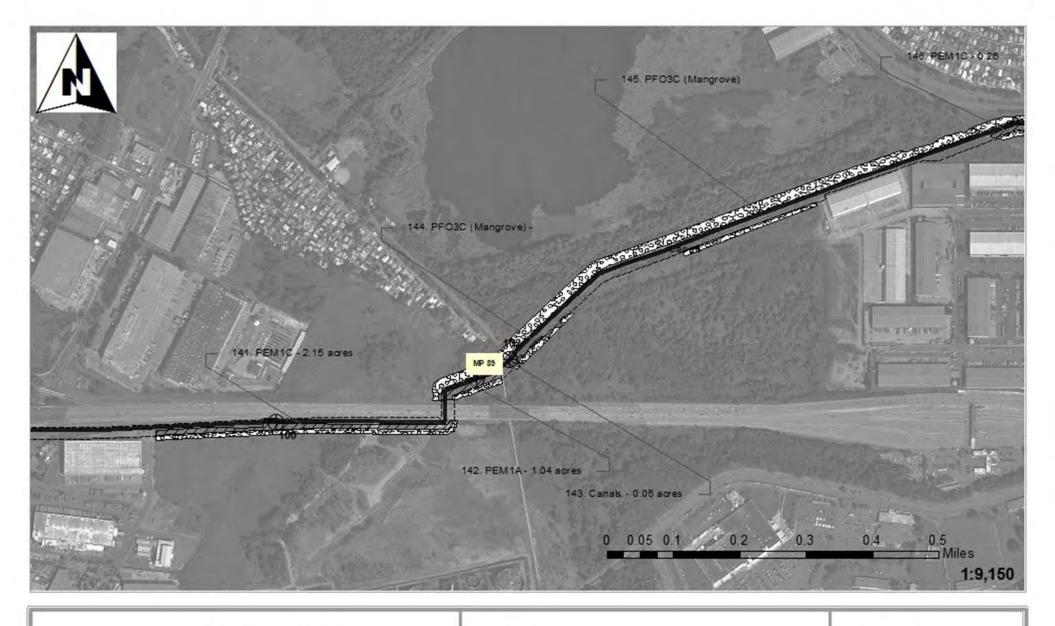
Wetland Impacts Acres

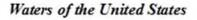
Temporary Fill 7.51

Permanent Fill 0.00

Total 7.51







Vía Verde Project (SAJ-2010-02881(IP-EWG))

Source: 2011. Coll Rivera Environmental Via Verde JD. 1957-82. USGS. Topo graphic Maps of the Puerto Rico Quadrangles. 1987. USFWS. National Wetland Inventory Maps. 2010. Puerto Rico Planning Board. Aerial Photographs.

Legend

24" Pipe

Workspace

HDD Crossing

Open Cut Crossing

Drill Crossing



Wetlands/ Waters No Fill

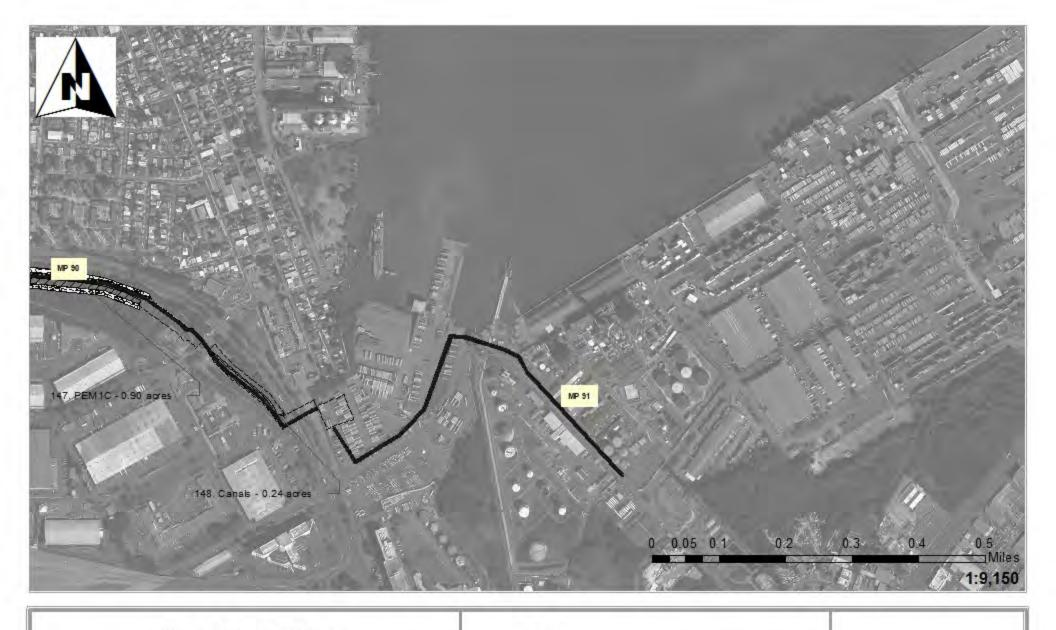
Wetland Impacts Acres

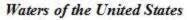
Temporary Fill 3.51

Permanent Fill 0.00

3.51 Total







Vía Verde Project (SAJ-2010-02881(IP-EWG))

Source: 2011. Coll Rivera Environmental V/a Verde JD. 1957-82. USGS. Topo graphic Maps of the Puerto Rico Quadrangles. 1987. USFWS. National Wetland Inventory Maps. 2010. Puerto Rico Planning Board. Aerial Photographs.

Legend

24" Pipe

Workspace

HDD Crossing

Open Cut Crossing

Drill Crossing

Wetlands/ Waters No Fill

Wetland Impacts Acres

Temporary Fill 1.14 Permanent Fill 0.00

> Total 1.14

Sheet #82