(b) (6)

From: LarryEvans@bcpeabody.com
Sent: Tuesday, June 21, 2011 8:40 AM

To: (b) (6)

**Cc:** andrewgoetz@bcpeabody.com; daniel\_paganrosa@yahoo.com;

johannawillis@bcpeabody.com; johnhall@bcpeabody.com; KenCaraccia@bcpeabody.com

fw: Link to download Wetland/US Waters Impact Maps (June 18 Version)

Importance: High

#### Good morning (b) (6)

Subject:

From Danny's request last night, here is the link to the updated Wetland Impact Maps from Yousev. There should be 82 individual maps that cover all of the pipeline route from Penuelas to the San Juan power plant, with the lateral lines to Cambalache and Palo Seco. I'm not sure the link (below) is active since I am forwarding it from another email Yousev sent. You may have to copy/past the http site info to your bar to access the site. The compressed .zip file is too large for me to copy and send the individual maps to you. When you access the site it will allow you to download the maps to your computer.

From: TransferBigFiles < <u>DoNotReply@TransferBigFiles.com</u>> Subject: TransferBigFiles.com - Your transfer has been sent.

To: yousevgr@yahoo.com

Date: Saturday, June 18, 2011, 3:50 PM

# Your transfer has been sent!

Your transfer has been sent to the recipient(s). This receipt provides you access to the download page and a reminder of when your files are set to expire.

#### Go to my download page >>

https://www.transferbigfiles.com/1b3be76b-ba32-4627-8de1-dc0468b7089b?rid=dWALK3kbymUqIIQDhuMHsA%3d%3d

#### Wetland Impact Maps JPG as of june 18.zip

• Wetland Impact Maps JPG as of june 18.zip

(link expires Thursday, June 23, 2011, 5:50 PM CST)

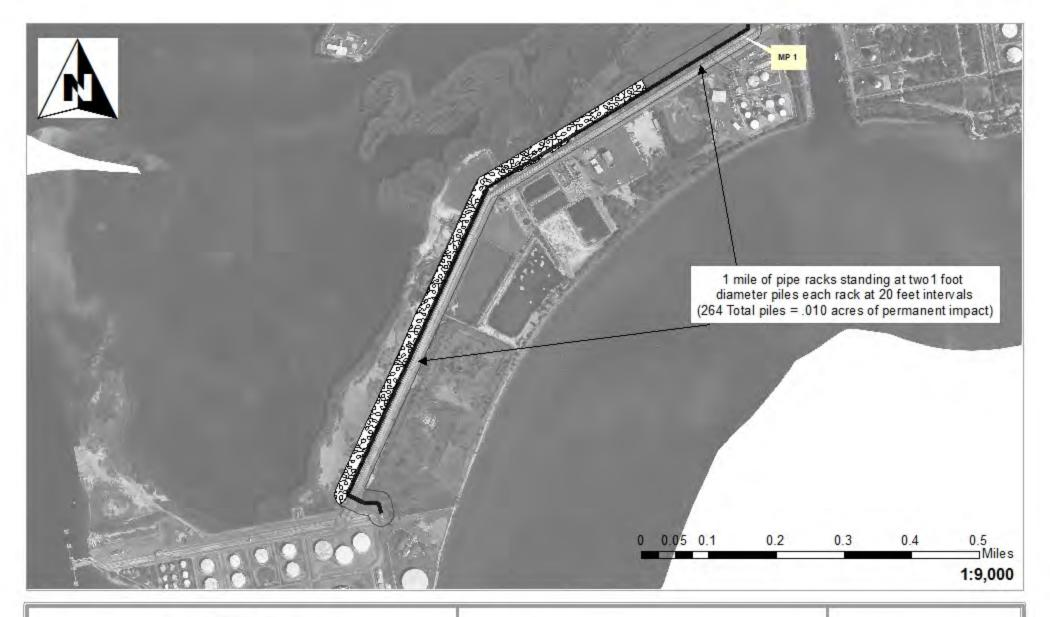
#### Upgrade Account to Keep Files Longer

<u>TransferBIGFiles.com</u> makes it easy to share files, pictures, movies and more with family, friends, co-workers and customers!

If you have any questions or experience dificulties accessing the site, please do not hesitate to contact us by phone or email.

Best regards.

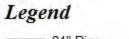
Lawrence C. Evans 503.781.7930 (cell) larryevans@bcpeabody.com iyutka53@aol.com



# Waters of the United States Impact Maps Sheet # 1 Via Verde Project

Via Verde Project (SAJ-2010-02881(IP-EWG))

Source: 2011. Coll Rivera Environmental I Via Verde JD. 1957–82. USGS. Topographic Maps of the Puerto Rico Quadrangles. 1987. USFWS. Nat brial Wetland Inventory Maps. 2010. Puerto Rico Planning Board. Aerial Photographs.



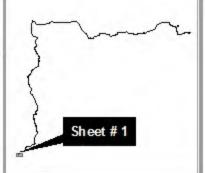
24" Pipe Wetlands/ Waters No Fill
Workspace Wetland Impacts Acres

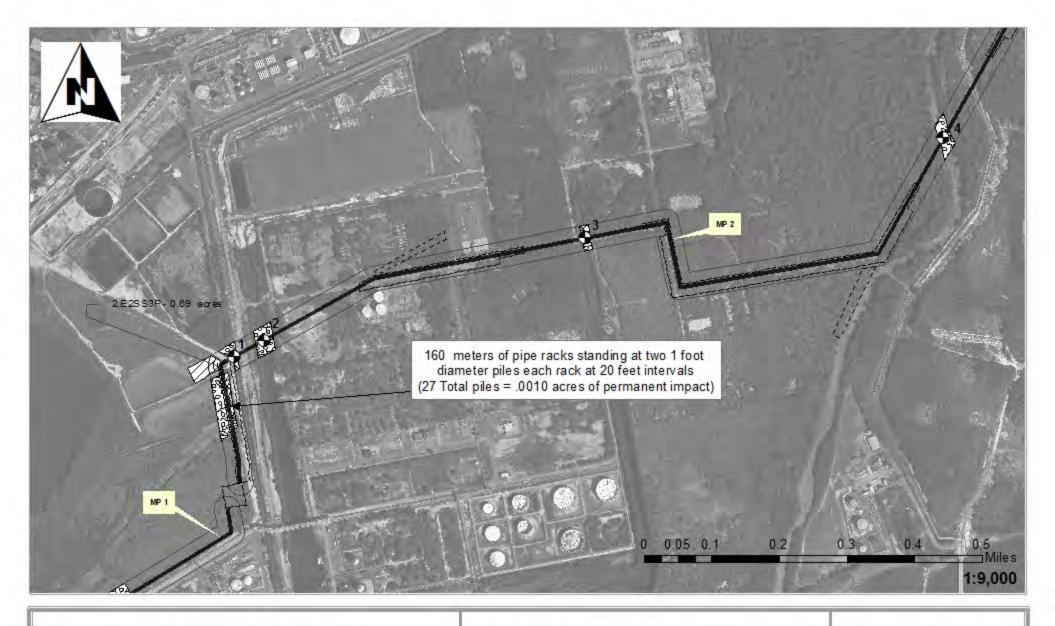
HDD Crossing T

Drill Crossing

Temporary Fill 0.00
Permanent Fill .010

Permanent Fill .010
Total 0.00







Vía Verde Project (SAJ-2010-02881(IP-EWG))

Source: 2011, Coll Rivera Environmental Via Verde JD. 1957-82. USGS. Topo graphic Maps of the Puerto Rico Quadrangles. 1987. USFWS. National Wetland Inventory Maps. 2010. Puerto Rico Planning Board. Aerial Photographs.

# Legend

- 24" Pipe Workspace Wetlands/ Waters No Fill

Wetland Impacts Acres

**HDD** Crossing

Drill Crossing

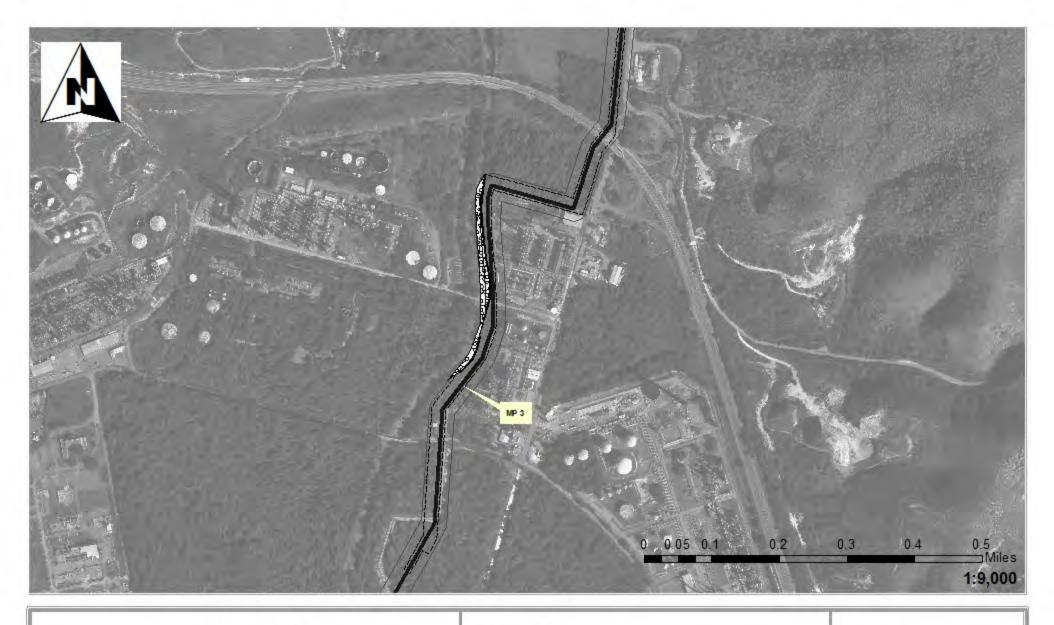
Temporary Fill 0.69

Open Cut Crossing Permanent Fill .0010

Total

0.6905





Waters of the United States

#### **Impact Maps** Sheet #3

Vía Verde Project (SAJ-2010-02881(IP-EWG))

Source: 2011. Coll Rivera Environmental Via Verde JD. 1957-82. USGS. Topographic Maps of the Puerto Rico Quadrangles. 1987. USFWS. National Wetland Inventory Maps. 2010. Puerto Rico Planning Board. Aerial Photographs.

# Legend

- 24" Pipe

Workspace

Drill Crossing

HDD Crossing

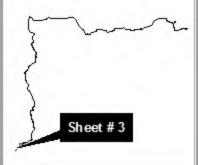
Wetlands/ Waters No Fill Acres

0.00

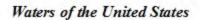
Wetland Impacts

Temporary Fill Open Cut Crossing

Permanent Fill 0.00







Vía Verde Project (SAJ-2010-02881(IP-EWG))

Source: 2011. Coll Rivera Environmental Via Verde JD. 1957-82. USGS. Topo graphic Maps of the Puerto Rico Quadrangles. 1987. USFWS. National Wetland Inventory Maps. 2010. Puerto Rico Planning Board. Aerial Photographs.

# Legend

- 24" Pipe

Workspace

HDD Crossing

Open Cut Crossing

Drill Crossing

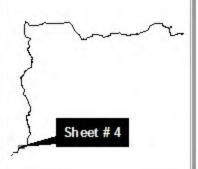
Wetlands/ Waters No Fill

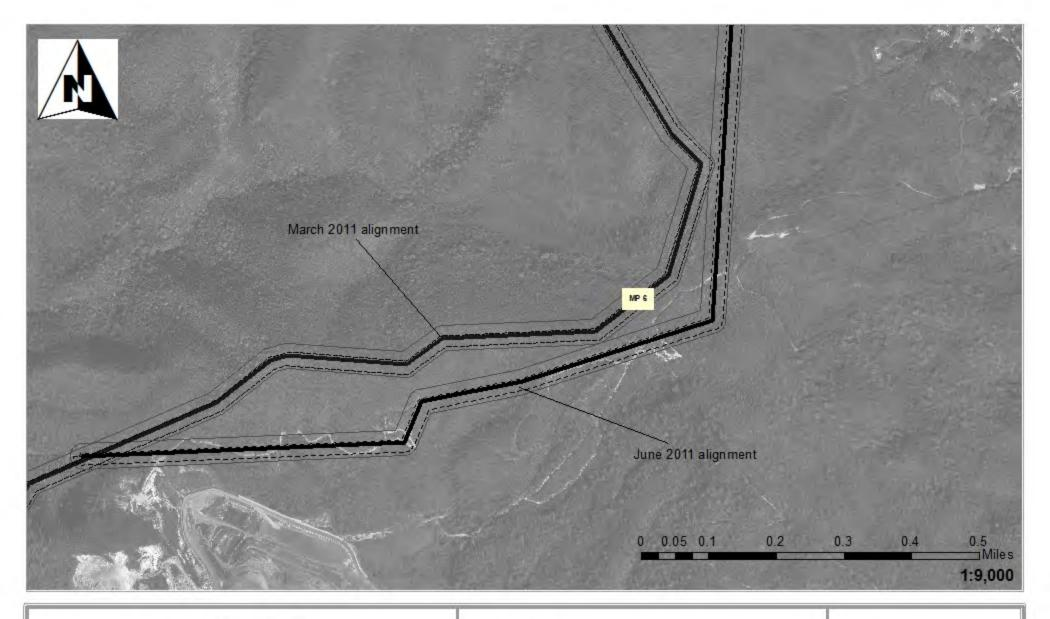
Wetland Impacts Acres

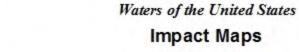
Temporary Fill 1.02

Permanent Fill 0.00

Total 1.02







Sheet #5

Vía Verde Project (SAJ-2010-02881(IP-EWG))

Source: 2011. Coll Rivera Environmental Via Verde JD. 1957-82. USGS. Topo graphic Maps of the Puerto Rico Quadrangles. 1987. USFWS. National Wetland Inventory Maps. 2010. Puerto Rico Planning Board. Aerial Photographs.

# Legend

24" Pipe

Workspace

HDD Crossing

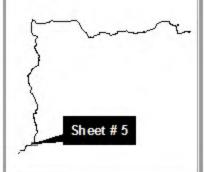
Open Cut Crossing Drill Crossing

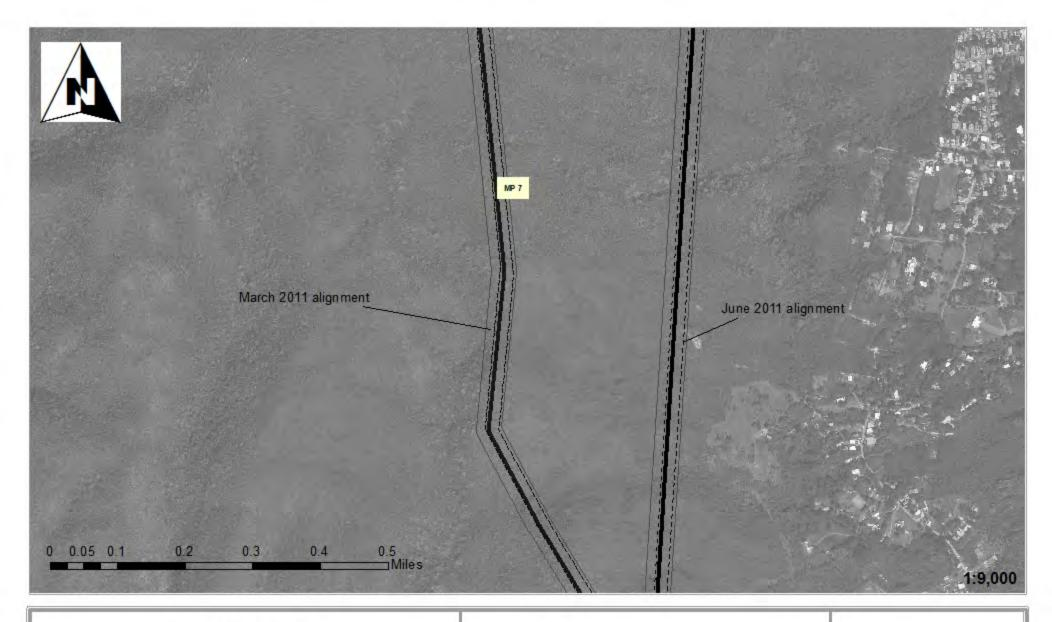
ত্ত্বি Wetlands/ Waters No Fill Wetland Impacts

Temporary Fill 0.00 Permanent Fill 0.00

0.00 Total

Acres





# Waters of the United States Impact Maps Sheet # 6

Via Verde Project (SAJ-2010-02881(IP-EWG))

Source: 2011. Coll Rivera Environmental VIa Verde JD. 1957–82. US GS. Topo graphic Maps of the Puerto Rico Quadrangles. 1987. USFWS. National Wetland Inventory Maps. 2010. Puerto Rico Planning Board. Aerial Photographs.

# Legend

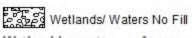
24" Pipe

Workspace

HDD Crossing

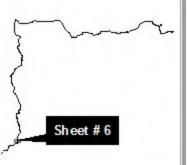
Open Cut Crossing

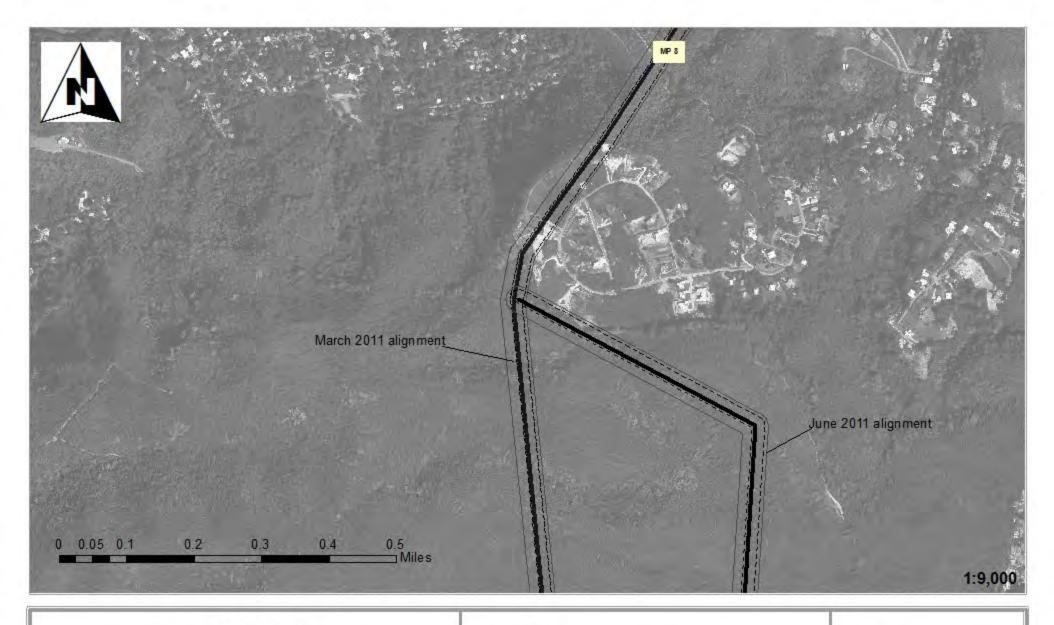
Drill Crossing

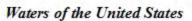


Wetland Impacts Acres

Temporary Fill 0.00
Permanent Fill 0.00







Vía Verde Project (SAJ-2010-02881(IP-EWG))

Source: 2011. Coll Rivera Environmental Via Verde JD. 1957-82. USGS. Topo graphic Maps of the Puerto Rico Quadrangles. 1987. USFWS. National Wetland Inventory Mapas. 2010. Puerto Rico Planning Board. Aerial Photographs.

# Legend

24" Pipe

Workspace

HDD Crossing

Open Cut Crossing

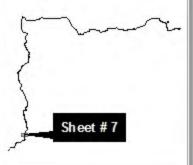
**Drill Crossing** 

Wetlands/ Waters No Fill

Wetland Impacts Acres

Temporary Fill 0.00 Permanent Fill 0.00

0.00 Total





Waters of the United States

#### Impact Maps Sheet #8

Vía Verde Project (SAJ-2010-02881(IP-EWG))

Source: 2011. Coll Rivera Environmental V/a Verde JD. 1957-82. USGS. Topographic Maps of the Puerto Rico Quadrangles. 1987. USFWS. National Wetland Inventory Maps. 2010. Puerto Rico Planning Board. Aerial Photographs.

# Legend

24" Pipe

Workspace

HDD Crossing

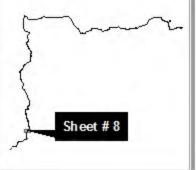
Open Cut Crossing

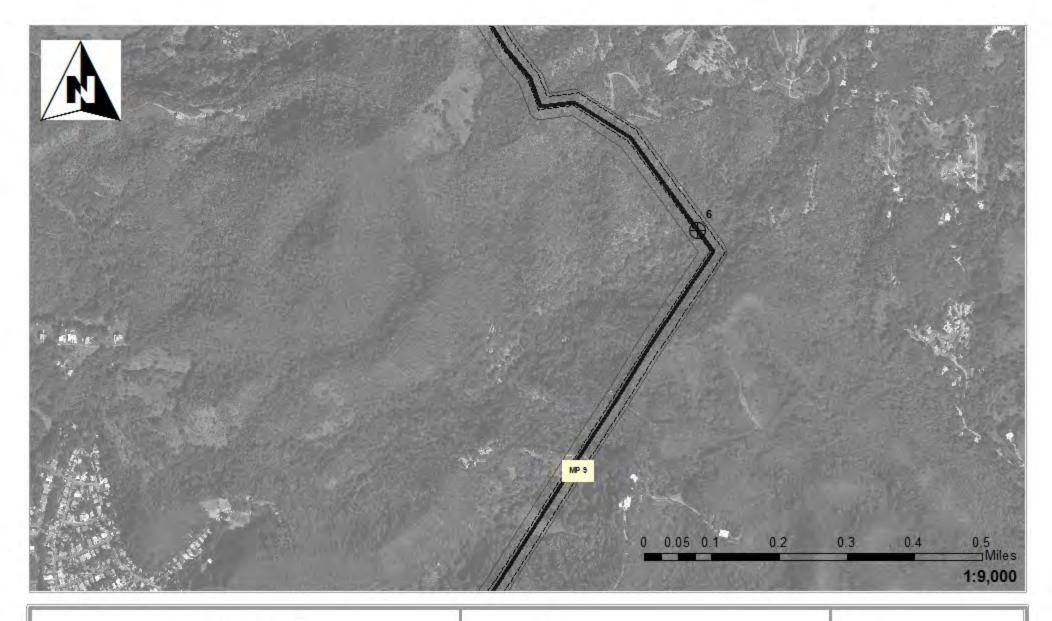
Drill Crossing

Wetlands/ Waters No Fill

Wetland Impacts Acres

Temporary Fill 0.00
Permanent Fill 0.00







Vía Verde Project (SAJ-2010-02881(IP-EWG))

Source: 2011. Coll Rivera Environmental Via Verde JD. 1957-82. USGS. Topo graphic Maps of the Puerto Rico Quadrangles. 1987. USFWS. National Wetland Inventory Mapas. 2010. Puerto Rico Planning Board. Aerial Photographs.

# Legend

24" Pipe

Workspace

HDD Crossing

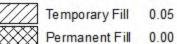
Open Cut Crossing

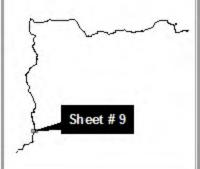
Drill Crossing




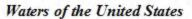
Wetlands/ Waters No Fill

Wetland Impacts Acres









Vía Verde Project (SAJ-2010-02881(IP-EWG))

Source: 2011. Coll Rivera Environmental Via Verde JD. 1957-82. USGS. Topo graphic Maps of the Puerto Rico Quadrangles. 1987. USFWS. National Wetland Inventory Maps. 2010. Puerto Rico Planning Board. Aerial Photographs.

# Legend

24" Pipe

Workspace

HDD Crossing

Open Cut Crossing

Drill Crossing

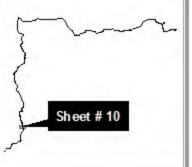



Wetlands/ Waters No Fill

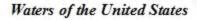
Wetland Impacts Acres

Temporary Fill 0.05

Permanent Fill 0.00 Total 0.05







Vía Verde Project (SAJ-2010-02881(IP-EWG))

Source: 2011. Coll Rivera Environmental Via Verde JD. 1957-82. USGS. Topo graphic Maps of the Puerto Rico Quadrangles. 1987. USFWS. National Wetland Inventory Maps. 2010. Puerto Rico Planning Board. Aerial Photographs.

# Legend

- 24" Pipe

Workspace

HDD Crossing

Open Cut Crossing

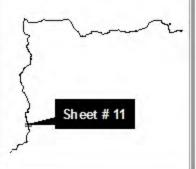
Drill Crossing


Wetlands/ Waters No Fill

Wetland Impacts Acres

Temporary Fill 0.10 Permanent Fill 0.00 Total

0.10







Vía Verde Project (SAJ-2010-02881(IP-EWG))

Source: 2011. Coll Rivera Environmental Via Verde JD. 1957-82. USGS. Topographic Maps of the Puerto Rico Quadrangles. 1987. USFWS. Nat bna! Wetland Inventory Maps. 2010. Puerto Rico Planning Board. Aerial Photographs.

# Legend

24" Pipe

Workspace

→ HDD Crossing

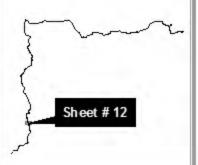
Open Cut Crossing


Drill Crossing

Wetlands/ Waters No Fill

Wetland Impacts Acres

Temporary Fill 0.00
Permanent Fill 0.00





#### Waters of the United States

#### **Impact Maps Sheet #13**

Vía Verde Project (SAJ-2010-02881(IP-EWG))

Source: 2011. Coll Rivera Environmental Via Verde JD. 1957-82. USGS. Topo graphic Maps of the Puerto Rico Quadrangles. 1987. USFWS. National Wetland Inventory Maps. 2010. Puerto Rico Planning Board. Aerial Photographs.

# Legend

- 24" Pipe

Workspace

HDD Crossing

Open Cut Crossing

Drill Crossing


Wetlands/ Waters No Fill

Wetland Impacts Acres

Temporary Fill 0.00

Permanent Fill 0.00 Total 0.00







Vía Verde Project (SAJ-2010-02881(IP-EWG))

Source: 2011. Coll Rivera Environmental Via Verde JD. 1957-82. USGS. Topo graphic Maps of the Puerto Rico Quadrangles. 1987. USFWS. National Wetland Inventory Maps. 2010. Puerto Rico Planning Board. Aerial Photographs.

# Legend

24" Pipe

Workspace

HDD Crossing

Open Cut Crossing

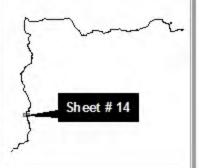
Drill Crossing




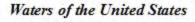
Wetlands/ Waters No Fill

Wetland Impacts Acres

Temporary Fill 0.00 Permanent Fill 0.00







Vía Verde Project (SAJ-2010-02881(IP-EWG))

Source: 2011. Coll Rivera Environmental Via Verde JD. 1957-82. USGS. Topo graphic Maps of the Puerto Rico Quadrangles. 1987. USFWS. National Wetland Inventory Maps. 2010. Puerto Rico Planning Board. Aerial Photographs.

# Legend

24" Pipe

Workspace

HDD Crossing

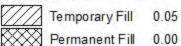
Open Cut Crossing

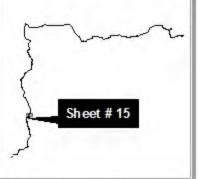
Drill Crossing

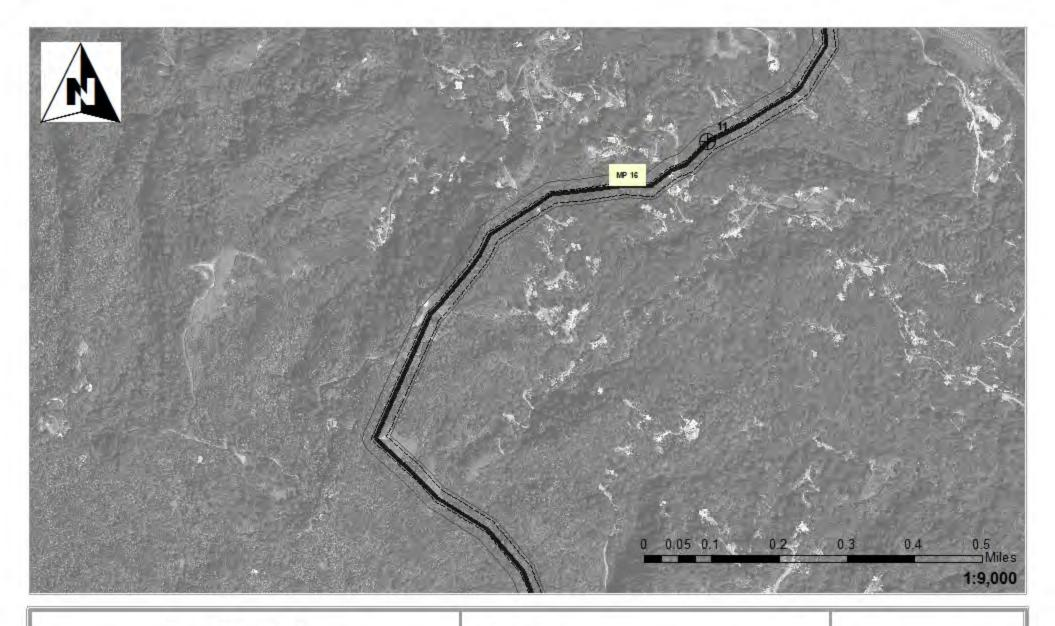


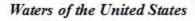
Wetland/ Waters No Fill

Wetland Impacts Acres









Vía Verde Project (SAJ-2010-02881(IP-EWG))

Source: 2011. Coll Rivera Environmental V/a Verde JD. 1957-82. USGS. Topo graphic Maps of the Puerto Rico Quadrangles. 1987. USFWS. National Wetland Inventory Maps. 2010. Puerto Rico Planning Board. Aerial Photographs.

# Legend

- 24" Pipe

Workspace

HDD Crossing

Open Cut Crossing

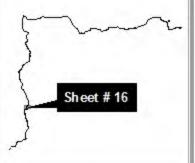
Drill Crossing




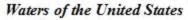
Wetlands/ Waters No Fill

Wetland Impacts Acres

Temporary Fill 0.05 Permanent Fill 0.00 Total 0.05







Vía Verde Project (SAJ-2010-02881(IP-EWG))

Source: 2011. Coll Rivera Environmental Via Verde JD. 1957-82. USGS. Topo graphic Maps of the Puerto Rico Quadrangles. 1987. USFWS. National Wetland Inventory Maps. 2010. Puerto Rico Planning Board. Aerial Photographs.

# Legend

- 24" Pipe

Workspace

HDD Crossing

Open Cut Crossing

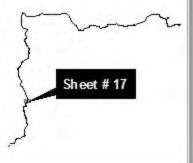
Drill Crossing




Wetlands/ Waters No Fill

Wetland Impacts Acres

Temporary Fill 0.00 Permanent Fill 0.00





#### Waters of the United States

#### Impact Maps Sheet # 18

Vía Verde Project (SAJ-2010-02881(IP-EWG))

Source: 2011. Coll Rivera Environmental VIa Verde JD. 1957-82. US GS. Topo graphic Maps of the Puerto Rico Quadrangles. 1987. USFWS. National Wetland Inventory Maps. 2010. Puerto Rico Planning Board. Aerial Photographs.

# Legend

24" Pipe

Workspace

HDD Crossing

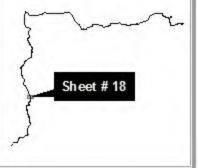
Open Cut Crossing

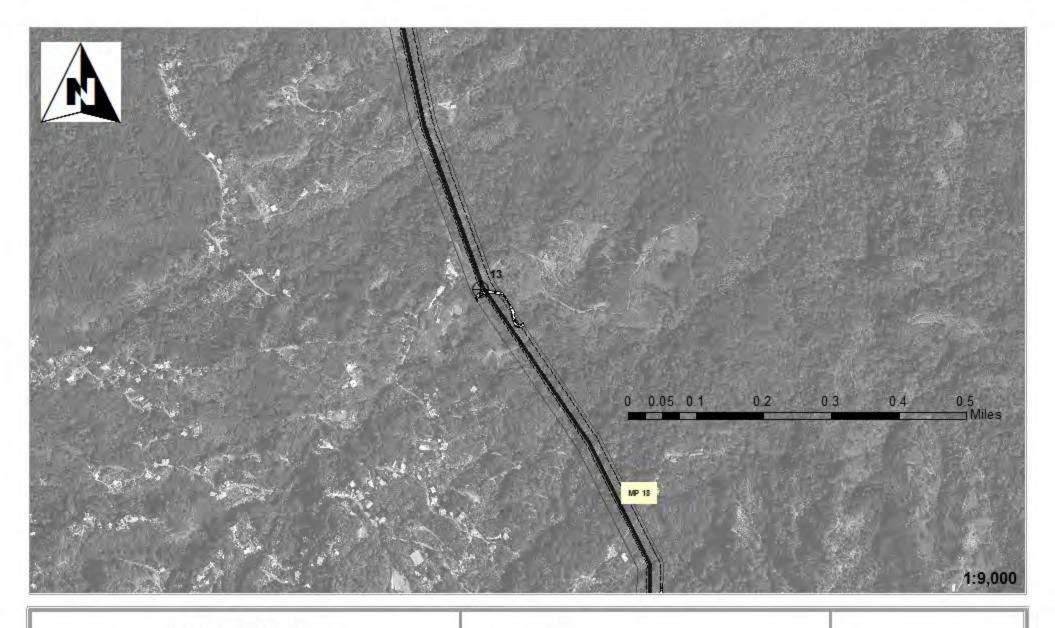
Drill Crossing

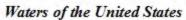
Wetlands/ Waters No Fill

Wetland Impacts Acres

Temporary Fill 0.05
Permanent Fill 0.00







Vía Verde Project (SAJ-2010-02881(IP-EWG))

Source: 2011. Coll Rivera Environmental VIa Verde JD. 1957-82. USGS. Topographic Maps of the Puerto Rico Quadrangles. 1987. USFWS. National Wetland Inventory Maps. 2010. Puerto Rico Planning Board. Aerial Photographs.

# Legend

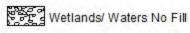
24" Pipe

Workspace

HDD Crossing

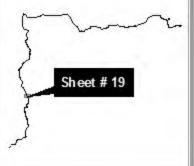
Open Cut Crossing


Drill Crossing



Wetland Impacts Acres

| Temporary Fill 0.05
| Permanent Fill 0.00
| Total 0.05







Source: 2011. Coll Rivera Environmental V/a Verde JD. 1957-82. USGS. Topographic Maps of the Puerto Rico Quadrangles. 1987. USFWS. National Wetland Inventory Maps. 2010. Puerto Rico Planning Board. Aerial Photographs.

# Legend

24" Pipe
Workspace

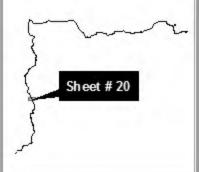
HDD Crossing


Open Cut Crossing

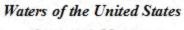
Drill Crossing

Wetlands/ Waters No Fill Wetland Impacts Acres

Temporary Fill 0.05
Permanent Fill 0.00







Vía Verde Project (SAJ-2010-02881(IP-EWG))

Source: 2011. Coll Rivera Environmental Via Verde JD. 1957-82. USGS. Topo graphic Maps of the Puerto Rico Quadrangles. 1987. USFWS. National Wetland Inventory Maps. 2010. Puerto Rico Planning Board. Aerial Photographs.

# Legend

- 24" Pipe

Workspace

HDD Crossing

Open Cut Crossing Drill Crossing

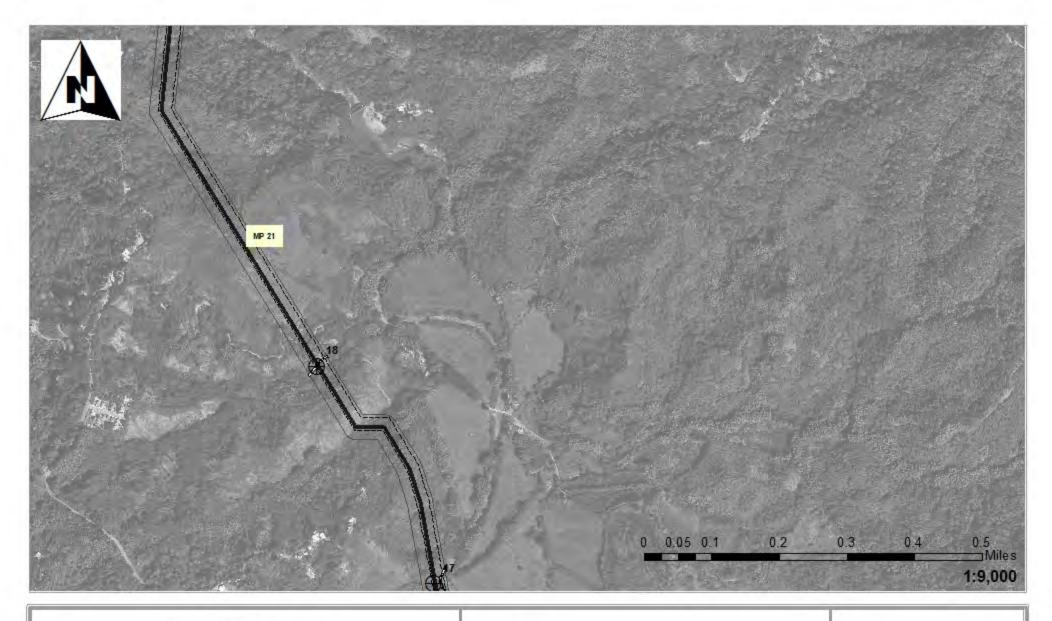
Wetland Impacts

Wetlands/ Waters No Fill Acres

Temporary Fill

0.10 Permanent Fill 0.00







Vía Verde Project (SAJ-2010-02881(IP-EWG))

Source: 2011. Coll Rivera Environmental Via Verde JD. 1957-82. USGS. Topo graphic Maps of the Puerto Rico Quadrangles. 1987. USFWS. National Wetland Inventory Maps. 2010. Puerto Rico Planning Board. Aerial Photographs.

# Legend

- 24" Pipe

Workspace

HDD Crossing

Open Cut Crossing

Drill Crossing




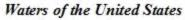
Wetlands/ Waters No Fill

Wetland Impacts Acres

Temporary Fill 0.10 Permanent Fill 0.00







Vía Verde Project (SAJ-2010-02881(IP-EWG))

Source: 2011. Coll Rivera Environmental Via Verde JD. 1957-82. USGS. Topo graphic Maps of the Puerto Rico Quadrangles. 1987. USFWS. National Wetland Inventory Mapas. 2010. Puerto Rico Planning Board. Aerial Photographs.

# Legend

24" Pipe

Workspace

HDD Crossing

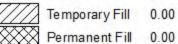
Open Cut Crossing

Drill Crossing




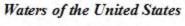
Wetlands/ Waters No Fill

Wetland Impacts Acres









Vía Verde Project (SAJ-2010-02881(IP-EWG))

Source: 2011. Coll Rivera Environmental Via Verde JD. 1957-82. USGS. Topo graphic Maps of the Puerto Rico Quadrangles. 1987. USFWS. National Wetland Inventory Maps. 2010. Puerto Rico Planning Board. Aerial Photographs.

# Legend

- 24" Pipe

Workspace

HDD Crossing

Open Cut Crossing

Drill Crossing

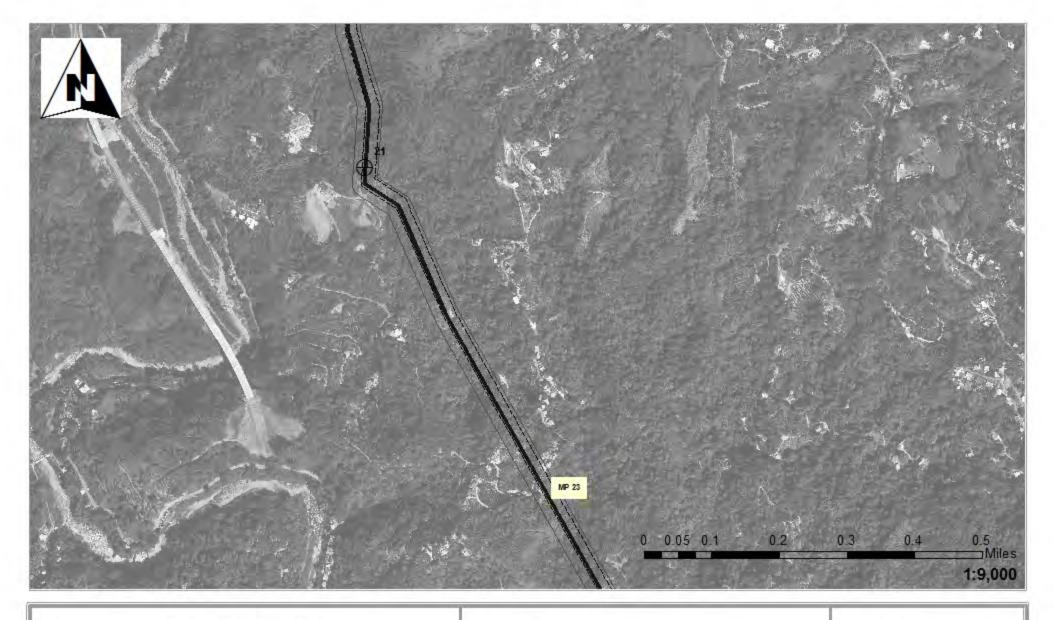


Wetlands/ Waters No Fill

Wetland Impacts Acres

Temporary Fill 0.10 Permanent Fill 0.00 Total 0.10

Sheet # 24





Vía Verde Project (SAJ-2010-02881(IP-EWG))

Source: 2011. Coll Rivera Environmental Via Verde JD. 1957-82. USGS. Topographic Maps of the Puerto Rico Quadrangles. 1967. USFWS. National Wetland Inventory Maps. 2010. Puerto Rico Planning Board. Aerial Photographs.

# Legend

- 24" Pipe

Workspace

HDD Crossing

Open Cut Crossing

Drill Crossing




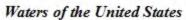
Wetlands/ Waters No Fill

Wetland Impacts Acres

Temporary Fill 0.05 Permanent Fill 0.00







Vía Verde Project (SAJ-2010-02881(IP-EWG))

Source: 2011. Coll Rivera Environmental Via Verde JD. 1957-82. USGS. Topo graphic Maps of the Puerto Rico Quadrangles. 1987. USFWS. National Wetland Inventory Maps. 2010. Puerto Rico Planning Board. Aerial Photographs.

# Legend

- 24" Pipe

Workspace

HDD Crossing

Open Cut Crossing

Drill Crossing



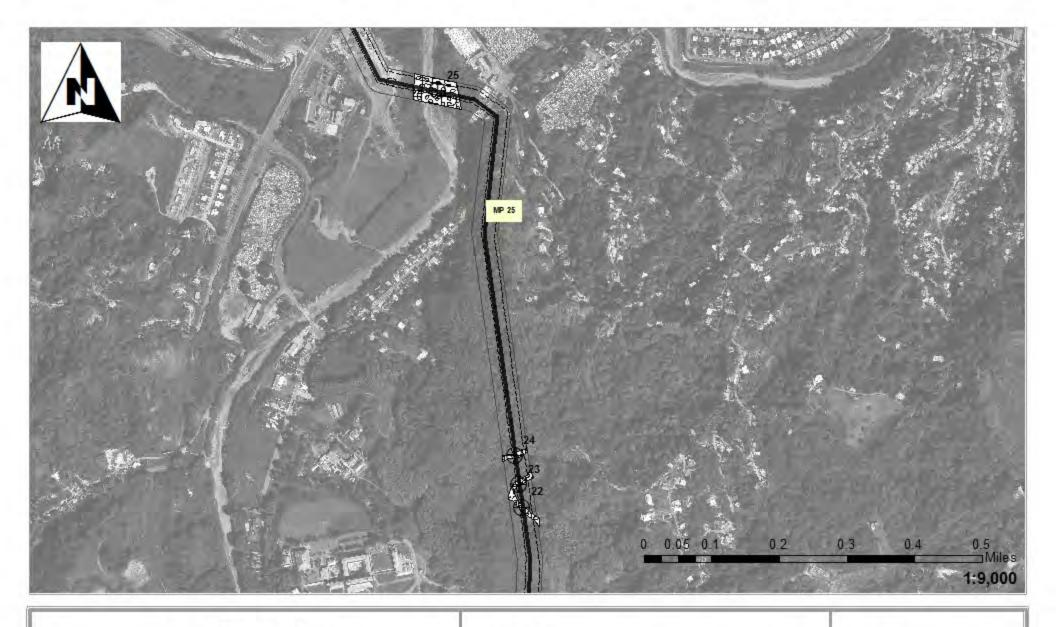
Wetlands/ Waters No Fill

Wetland Impacts Acres

Temporary Fill 0.00 Permanent Fill 0.00

0.00 Total





Waters of the United States

#### Impact Maps Sheet # 27

Via Verde Project (SAJ-2010-02881(IP-EWG))

Source: 2011. Coll Rivera Environmental Via Verde JD. 1957-82. USGS. Topographic Maps of the Puerto Rico Quadrangles. 1987. USFWS. Nat bna I Wetland Inventory Maps. 2010. Puerto Rico Planning Board. Aerial Photographs.

# Legend

24" Pipe

Workspace

◆ HDD Crossing

Open Cut Crossing

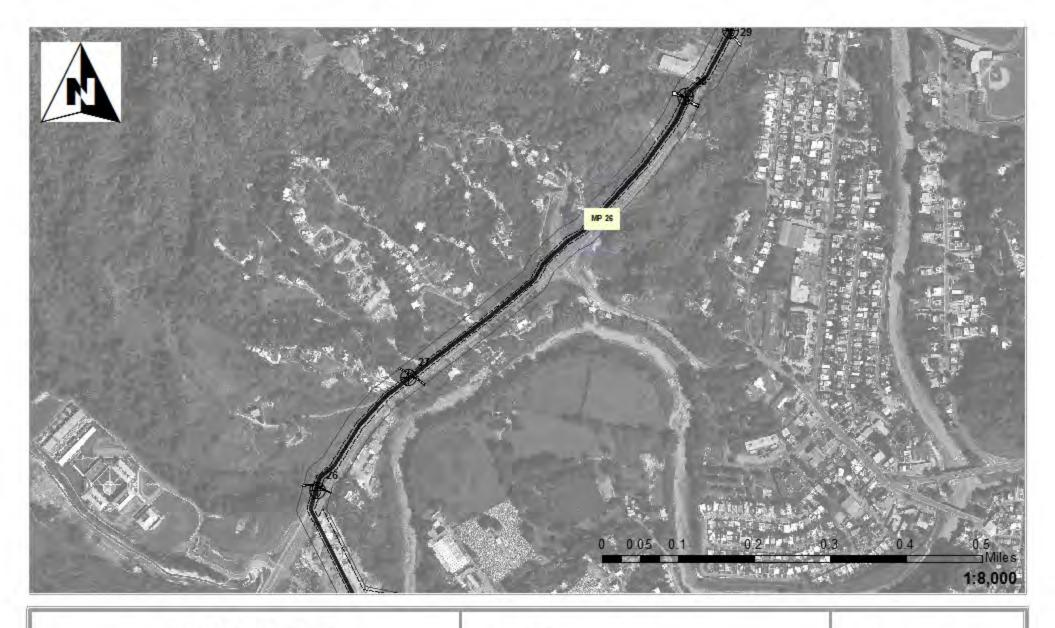
Drill Crossing

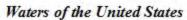
Wetlands/ Waters No Fill

Wetland Impacts Acres

Temporary Fill 0.20
Permanent Fill 0.00







Vía Verde Project (SAJ-2010-02881(IP-EWG))

Source: 2011. Coll Rivera Environmental V/a Verde JD. 1957-82. USGS. Topo graphic Maps of the Puerto Rico Quadrangles. 1987. USFWS. National Wetland Inventory Maps. 2010. Puerto Rico Planning Board. Aerial Photographs.

# Legend

- 24" Pipe

Workspace

HDD Crossing

Open Cut Crossing

Drill Crossing

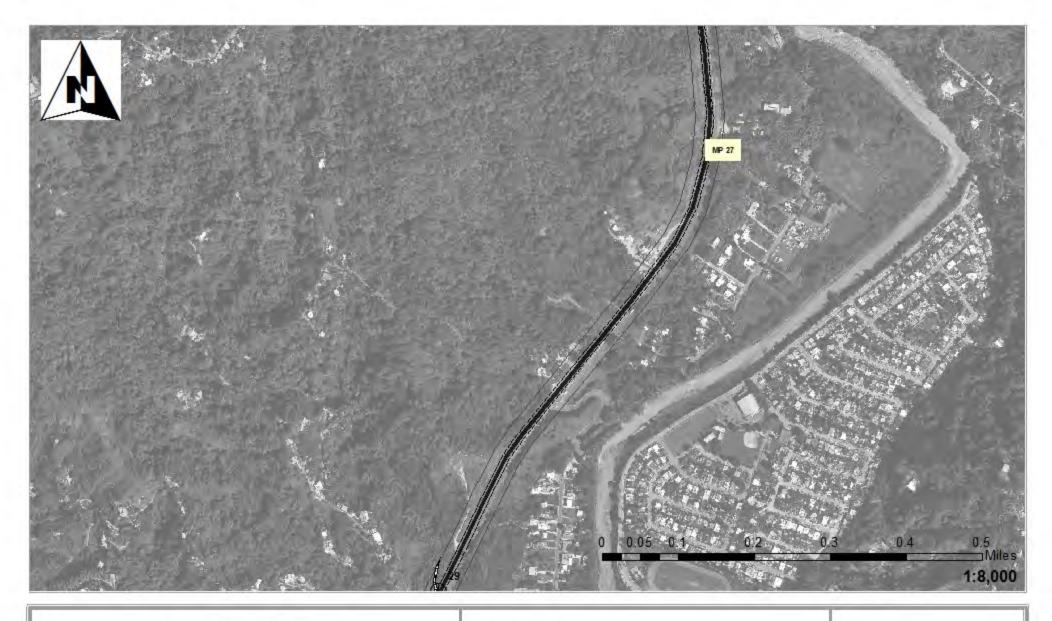


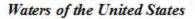
Wetlands/ Waters No Fill

Wetland Impacts Acres

Temporary Fill 0.20 Permanent Fill 0.00







Via Verde Project (SAJ-2010-02881(IP-EWG))

Source: 2011. Coll Rivera Environmental VIa Verde JD. 1957-82. USGS. Topographic Maps of the Puerto Rico Quadrangles. 1987. USFWS. Nat bna! Wetland Inventory Maps. 2010. Puerto Rico Planning Board. Aerial Photographs.

# Legend

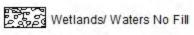
24" Pipe

Workspace

HDD Crossing

Open Cut Crossing

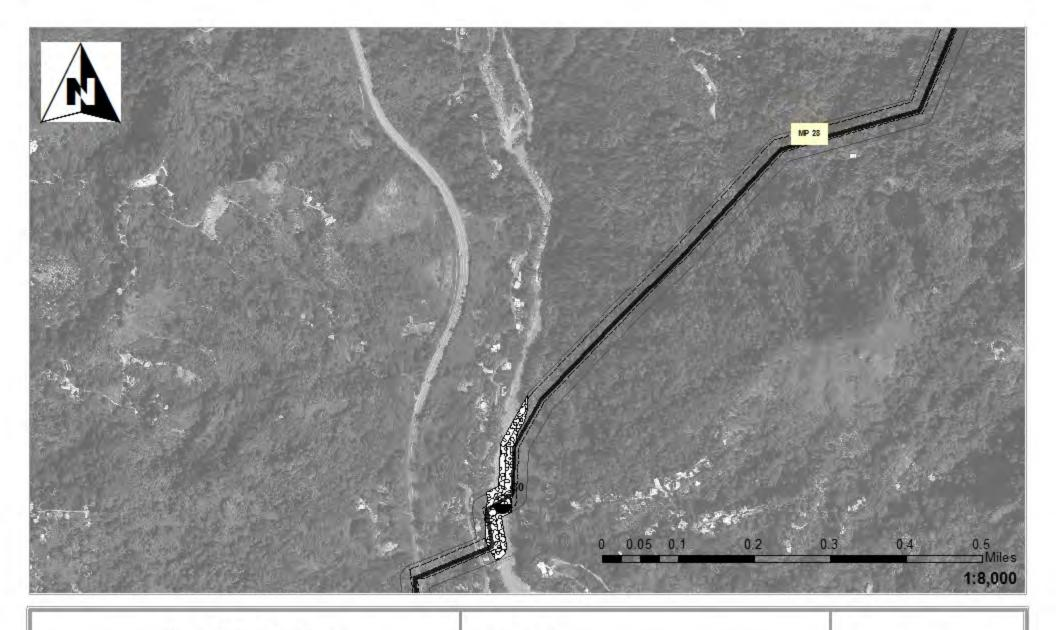
Drill Crossing

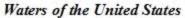


Wetland Impacts Acres

Temporary Fill 0.05
Permanent Fill 0.00







Vía Verde Project (SAJ-2010-02881(IP-EWG))

Source: 2011. Coll Rivera Environmental Via Verde JD. 1957-82. USGS. Topographic Maps of the Puerto Rico Quadrangles. 1987. USFWS. Nat bnal Wetland Inventory Maps. 2010. Puerto Rico Planning Board. Aerial Photographs.

# Legend

24" Pipe

Workspace

HDD Crossing

Open Cut Crossing


Drill Crossing

Wetland Impacts Acres

Temporary Fill 0.00

Permanent Fill 0.00
Total 0.00







Via Verde Project (SAJ-2010-02881(IP-EWG))

Source: 2011. Coll Rivera Environmental V(a Verde JD. 1957-82. USGS. Topographic Maps of the Puerto Rico Quadrangles. 1987. USFWS. National Wetland Inventory Maps. 2010. Puerto Rico Planning Board. Aerial Photographs.

# Legend

24" Pipe

Workspace

HDD Crossing

Open Cut Crossing

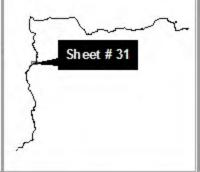
Drill Crossing




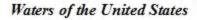
Wetlands/ Waters No Fill

Wetland Impacts Acres

Temporary Fill 0.10
Permanent Fill 0.00







Vía Verde Project (SAJ-2010-02881(IP-EWG))

Source: 2011. Coll Rivera Environmental VIa Verde JD. 1957–82. USGS. Topographic Maps of the Puerto Rico Quadrangles. 1987. USFWS. National Wetland Inventory Maps. 2010. Puerto Rico Planning Board. Aerial Photographs.

# Legend



Workspace

HDD Crossing

Open Cut Crossing

Drill Crossing




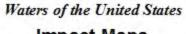
Wetlands/ Waters No Fill

Wetland Impacts Acres

Temporary Fill 0.00
Permanent Fill 0.00







Vía Verde Project (SAJ-2010-02881(IP-EWG))

Source: 2011. Coll Rivera Environmental Via Verde JD. 1957-82. USGS. Topo graphic Maps of the Puerto Rico Quadrangles. 1987. USFWS. National Wetland Inventory Maps. 2010. Puerto Rico Planning Board. Aerial Photographs.

# Legend

- 24" Pipe

Workspace

HDD Crossing

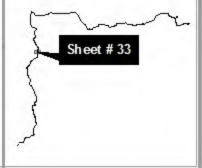
Open Cut Crossing


Drill Crossing

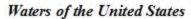
Wetlands/ Waters No Fill

Wetland Impacts Acres

Temporary Fill 0.05 Permanent Fill 0.00







Vía Verde Project (SAJ-2010-02881(IP-EWG))

Source: 2011. Coll Rivera Environmental Via Verde JD. 1957-82. USGS. Topo graphic Maps of the Puerto Rico Quadrangles. 1987. USFWS. National Wetland Inventory Mapas. 2010. Puerto Rico Planning Board. Aerial Photographs.

# Legend

24" Pipe

Workspace

HDD Crossing

Open Cut Crossing

Drill Crossing




Wetlands/ Waters No Fill

Wetland Impacts Acres

Temporary Fill 0.00 Permanent Fill 0.00







Via Verde Project (SAJ-2010-02881(IP-EWG))

Source: 2011. Coll Rivera Environmental Via Verde JD. 1957-82. USGS. Topographic Maps of the Puerto Rico Quadrangles. 1987. USFWS. Nat bnal Wetland Inventory Maps. 2010. Puerto Rico Planning Board. Aerial Photographs.

## Legend

24" Pipe

Workspace

HDD Crossing

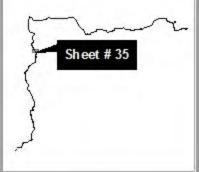
Open Cut Crossing

Drill Crossing

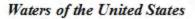
Wetlands/ Waters No Fill

Wetland Impacts Acres

Temporary Fill 0.00
Permanent Fill 0.00







Vía Verde Project (SAJ-2010-02881(IP-EWG))

Source: 2011. Coll Rivera Environmental VIa Verde JD. 1957-82. USGS. Topographic Maps of the Puerto Rico Quadrangles. 1987. USFWS. National Wetland Inventory Maps. 2010. Puerto Rico Planning Board. Aerial Photographs.

## Legend

24" Pipe

Workspace

HDD Crossing

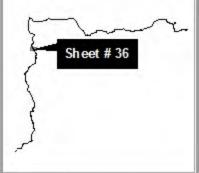
Open Cut Crossing


Drill Crossing

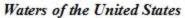
Wetlands/ Waters No Fill

Wetland Impacts Acres

Temporary Fill 0.00
Permanent Fill 0.00







Vía Verde Project (SAJ-2010-02881(IP-EWG))

Source: 2011. Coll Rivera Environmental Via Verde JD. 1957-82. USGS. Topo graphic Maps of the Puerto Rico Quadrangles. 1987. USFWS. National Wetland Inventory Maps. 2010. Puerto Rico Planning Board. Aerial Photographs.

# Legend

24" Pipe

Workspace

HDD Crossing

Open Cut Crossing

→ Drill Crossing




Wetlands/ Waters No Fill

Wetland Impacts Acres

Temporary Fill 0.00 Permanent Fill 0.00







Vía Verde Project (SAJ-2010-02881(IP-EWG))

Source: 2011. Coll Rivera Environmental Via Verde JD. 1957-82. USGS. Topographic Maps of the Puerto Rico Quadrangles. 1987. USFWS. Nat bnal Wetland Inventory Maps. 2010. Puerto Rico Planning Board. Aerial Photographs.

## Legend

24" Pipe

Workspace

HDD Crossing

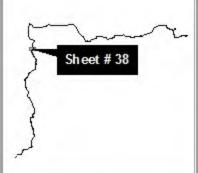
Open Cut Crossing

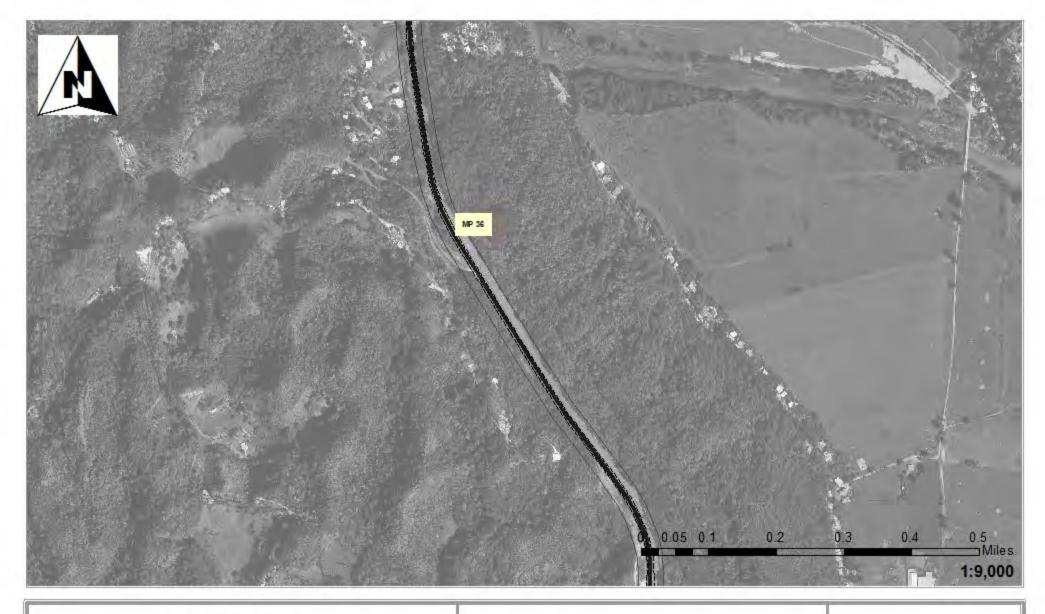
Drill Crossing

Wetlands/ Waters No Fill

Wetland Impacts Acres

Temporary Fill 0.00
Permanent Fill 0.00







Via Verde Project (SAJ-2010-02881(IP-EWG))

Source: 2011. Coll Rivera Environmental VIa Verde JD. 1957-82. USGS. Topographic Maps of the Puerto Rico Quadrangles. 1987. USFWS. Nat bna I Wetland Inventory Maps. 2010. Puerto Rico Planning Board. Aerial Photographs.

# Legend

24" Pipe

Workspace

HDD Crossing

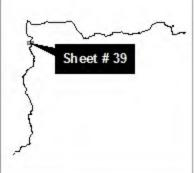
→ Open Cut Crossing

Drill Crossing

Wetlands/ Waters No Fill

Wetland Impacts Acres

Temporary Fill 0.00
Permanent Fill 0.00



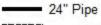




Vía Verde Project (SAJ-2010-02881(IP-EWG))

Source: 2011. Coll Rivera Environmental Via Verde JD. 1957-82. USGS. Topographic Maps of the Puerto Rico Quadrangles. 1967. USFWS. National Wetland Inventory Maps. 2010. Puerto Rico Planning Board. Aerial Photographs.

# Legend



Workspace

HDD Crossing

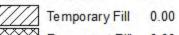
Open Cut Crossing

Drill Crossing

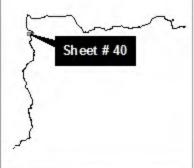


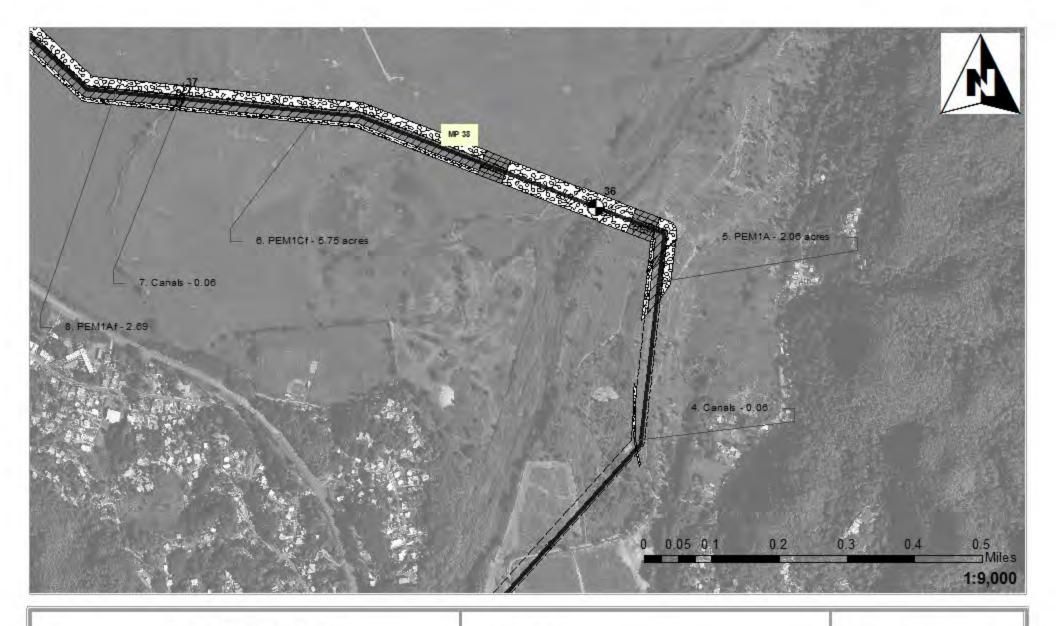
Wetlands/ Waters No Fill

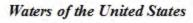
Wetland Impacts Acres



Permanent Fill 0.00 Total 0.00







Vía Verde Project (SAJ-2010-02881(IP-EWG))

Source: 2011. Coll Rivera Environmental Via Verde JD. 1957-82. USGS. Topographic Maps of the Puerto Rico Quadrangles. 1987. USFWS. Nat bnal Wetland Inventory Mapas. 2010. Puerto Rico Planning Board. Aerial Photographs.

## Legend

24" Pipe

Workspace

→ HDD Crossing→ Open Cut Crossing

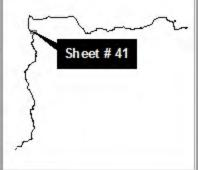
Drill Crossing

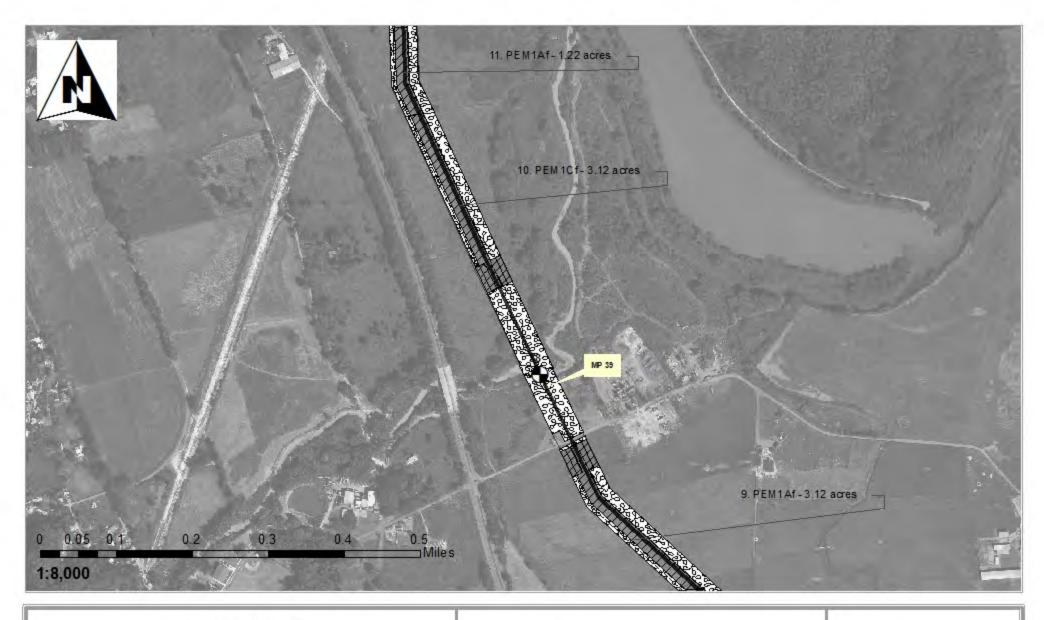


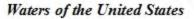
Wetlands/ Waters No Fill

Wetland Impacts Acres

Temporary Fill 10.62
Permanent Fill 0.00







Via Verde Project (SAJ-2010-02881(IP-EWG))

Source: 2011. Coll Rivera Environmental Via Verde JD. 1957-82. USGS. Topo graphic Maps of the Puerto Rico Quadrangles. 1987. USFWS. Nat bnal Wetland Inventory Maps. 2010. Puerto Rico Planning Board. Aerial Photographs.

## Legend

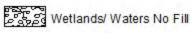
24" Pipe

Workspace

HDD Crossing

Open Cut Crossing

Drill Crossing



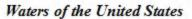
Wetland Impacts Acres

Temporary Fill 7.46
Permanent Fill 0.00

Total 7.46







Via Verde Project (SAJ-2010-02881(IP-EWG))

Source: 2011. Coll Rivera Environmental Via Verde JD. 1957-82 USGS. Topographic Maps of the Puerto Rico Quadrangles. 1987. USFWS. Nat bnal Wetland Inventory Maps. 2010. Puerto Rico Planning Board. Aerial Photographs.

## Legend

24" Pipe

Workspace

HDD Crossing

Open Cut Crossing

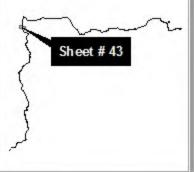
Drill Crossing

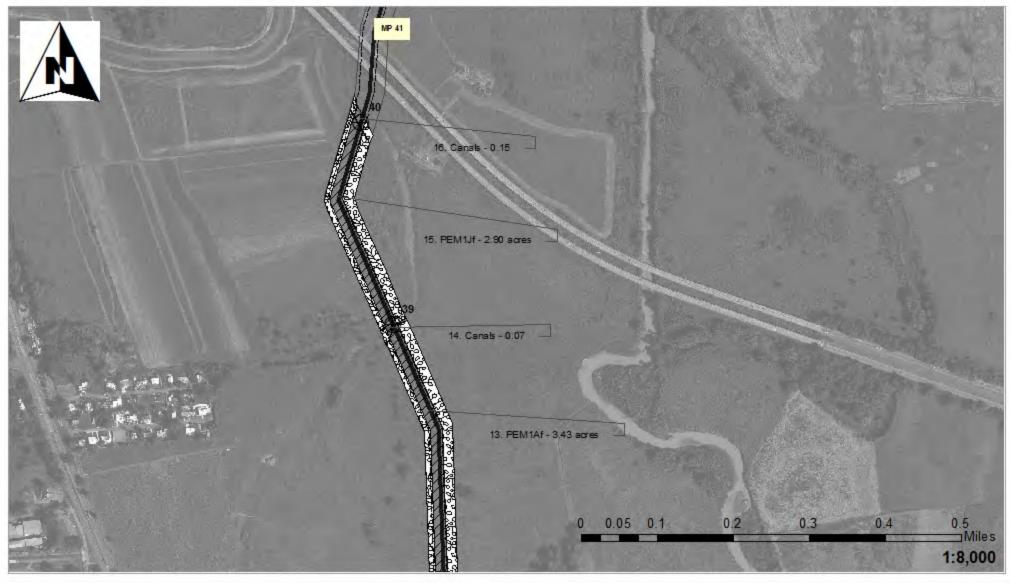
Wetlands/ Waters No Fill


Wetland Impacts Acres

Temporary Fill 7.71
Permanent Fill 0.00

Total 7.71







Source: 2011. Coll Rivera Environmental Via Verde JD. 1957-82. USGS. Topo graphic Maps of the Puerto Rico Quadrangles. 1987. USFWS. National Wetland Inventory Maps. 2010. Puerto Rico Planning Board. Aerial Photographs.

# Legend

24" Pipe Workspace

HDD Crossing

Open Cut Crossing

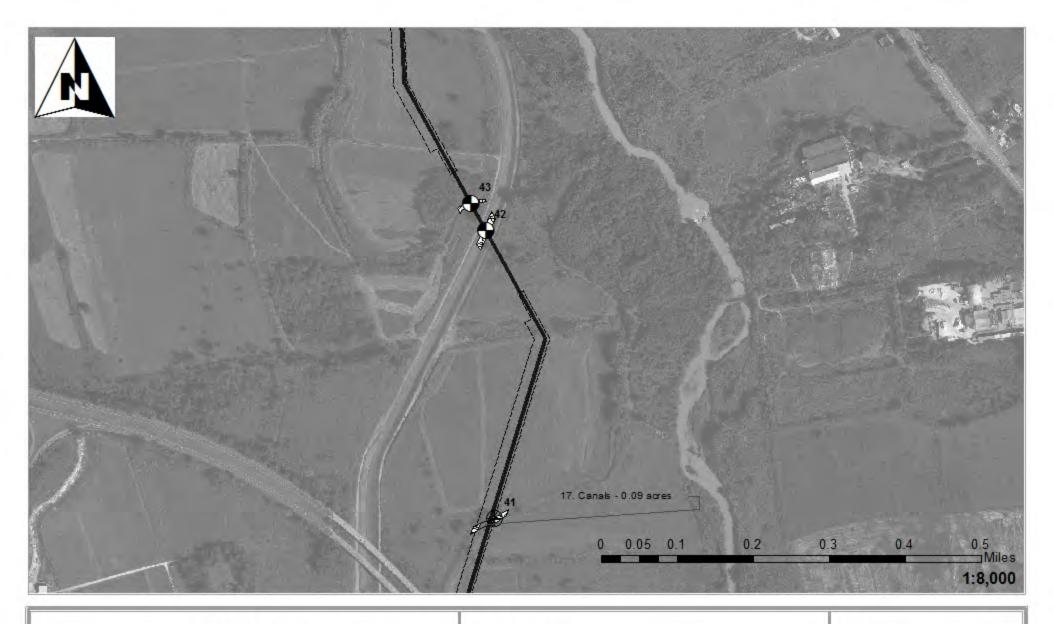
Drill Crossing



Temporary Fill 6.29

Permanent Fill 0.00 6.29 Total





### **Impact Maps Sheet #45**

Vía Verde Project (SAJ-2010-02881(IP-EWG))

Source: 2011. Coll Rivera Environmental Via Verde JD. 1957-82. USGS. Topo graphic Maps of the Puerto Rico Quadrangles. 1987. USFWS. National Wetland inventory Maps. 2010. Puerto Rico Planning Board. Aerial Photographs.

## Legend

24" Pipe

Workspace

HDD Crossing

Open Cut Crossing

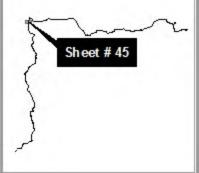
Drill Crossing

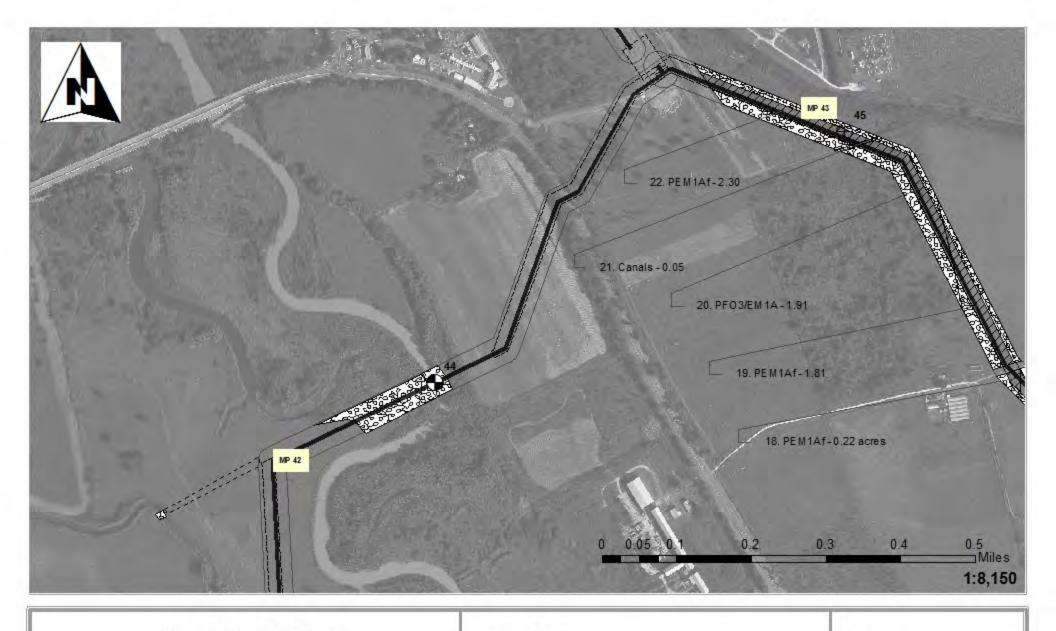
Wetlands/ Waters No Fill

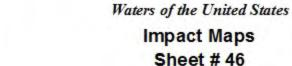
Wetland Impacts Acres

Temporary Fill 0.09

Permanent Fill 0.00



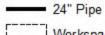




Vía Verde Project (SAJ-2010-02881(IP-EWG))

Source: 2011. Coll Rivera Environmental Via Verde JD. 1957-82. USGS. Topo graphic Maps of the Puerto Rico Quadrangles. 1987. USFWS. National Wetland Inventory Maps. 2010. Puerto Rico Planning Board. Aerial Photographs.

## Legend



HDD Crossing

**Drill Crossing** 

Workspace

Open Cut Crossing

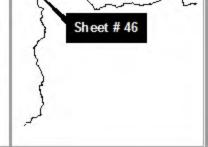
Wetlands/ Waters No Fill

Acres

Wetland Impacts

Temporary Fill 6.29

Permanent Fill 0.00 Total 6.29





## Impact Maps Sheet # 47

Via Verde Project (SAJ-2010-02881(IP-EWG))

Source: 2011. Coll Rivera Environmental V/a Verde JD. 1957-82. US GS. Topographic Maps of the Puerto Rico Quadrangles. 1987. USFWS. Nat binal Wetland Inventory Maps. 2010. Puerto Rico Planning Board. Aerial Photographs.

## Legend

24" Pipe

Workspace

HDD Crossing

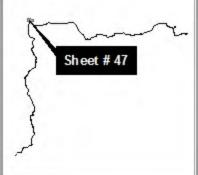
Open Cut Crossing

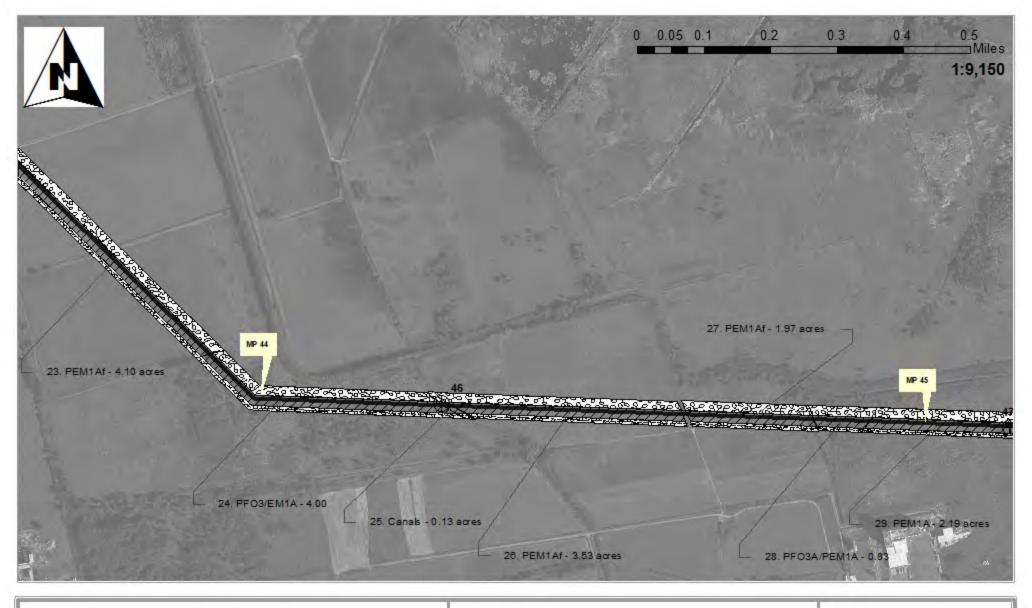
Drill Crossing

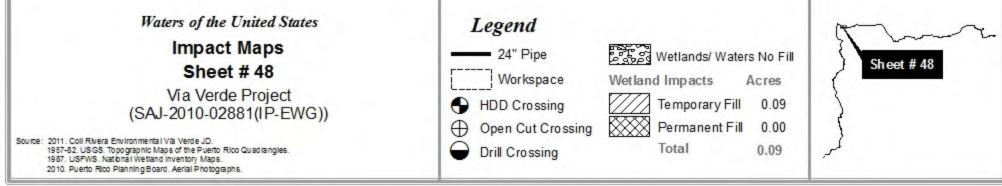
Wetlands/ Waters No Fill

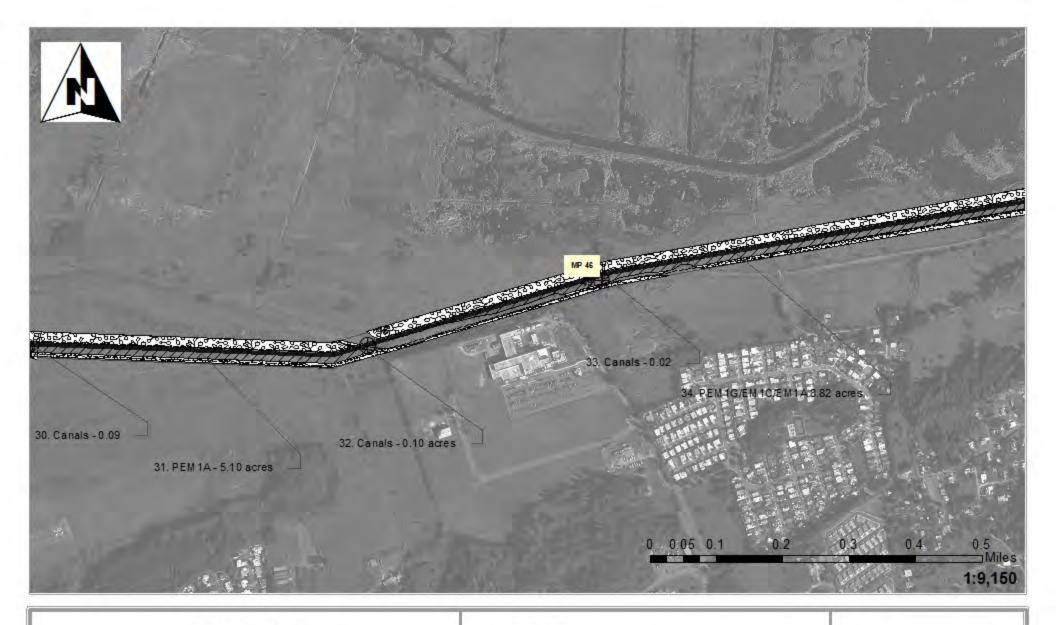
Wetland Impacts Acres

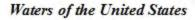
Temporary Fill 0.00
Permanent Fill 0.00











Vía Verde Project (SAJ-2010-02881(IP-EWG))

Source: 2011. Coll Rivera Environmental Via Verde JD. 1957-82. USGS. Topo graphic Maps of the Puerto Rico Quadrangles. 1987. USFWS. National Wetland Inventory Maps. 2010. Puerto Rico Planning Board. Aerial Photographs.

## Legend

- 24" Pipe

Workspace

HDD Crossing

Open Cut Crossing

**Drill Crossing** 

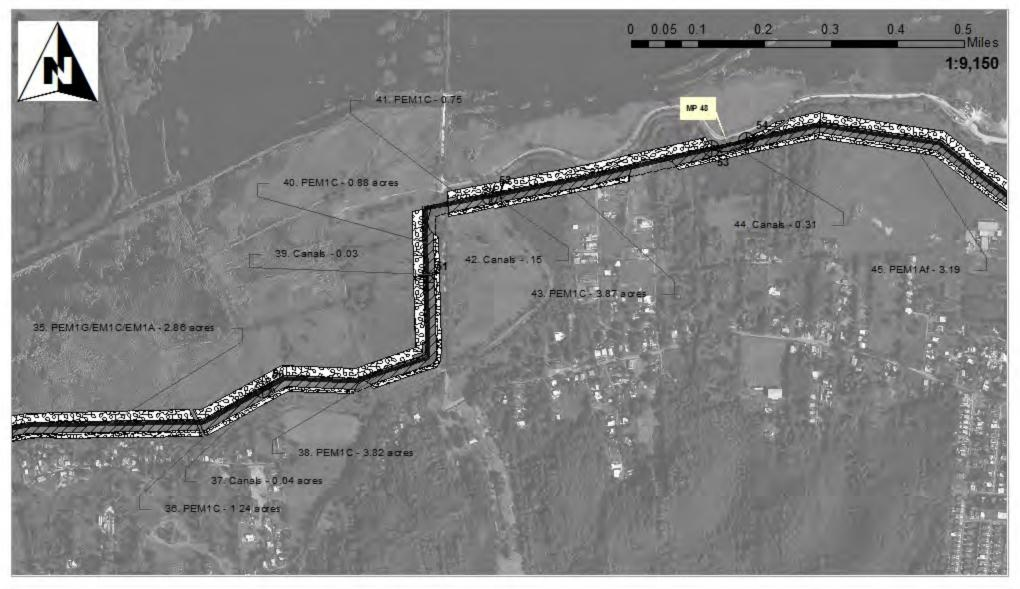
Wetlands/ Waters No Fill

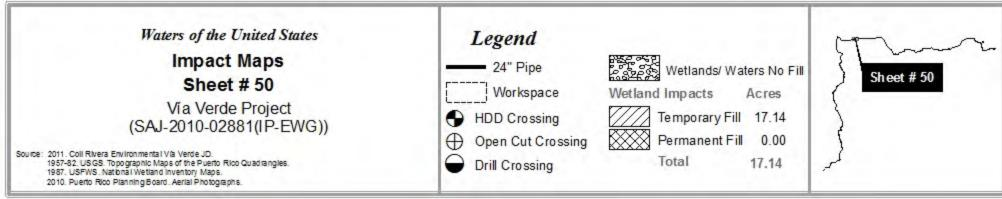
Wetland Impacts Acres

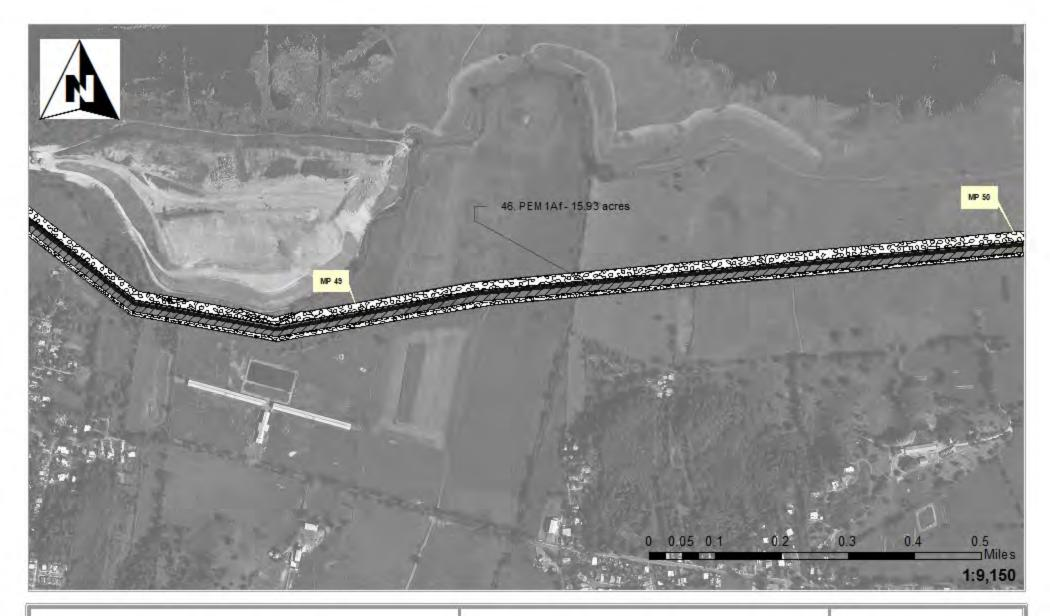
Temporary Fill 14.13

Permanent Fill 0.00 Total 14.13

Sheet # 49







## Impact Maps Sheet # 51

Vía Verde Project (SAJ-2010-02881(IP-EWG))

Source: 2011. Coll Rivera Environmental Via Verde JD. 1957-82. USGS. Topo graphic Maps of the Puerto Rico Quadrangles. 1987. USFWS. Nat bnal Wetland Inventory Maps. 2010. Puerto Rico Planning Board. Aerial Photographs.

## Legend

24" Pipe

Workspace

HDD Crossing

Open Cut Crossing

Drill Crossing

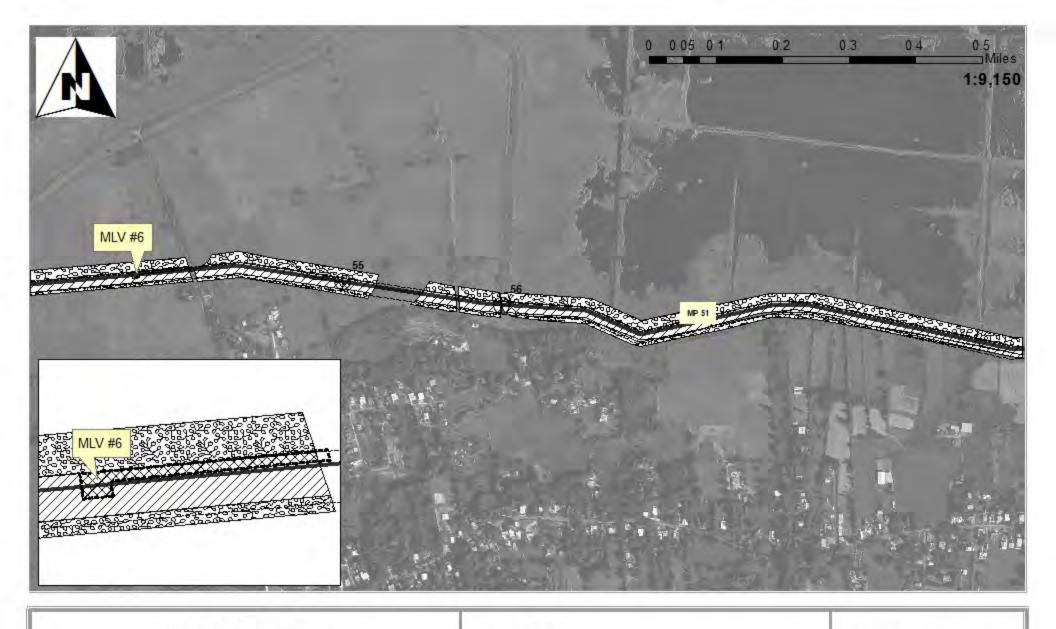
Wetlands/ Waters No Fill

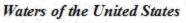
Wetland Impacts Acres

Temporary Fill 15.93
Permanent Fill 0.00

Total 15.93







Vía Verde Project (SAJ-2010-02881(IP-EWG))

Source: 2011. Coll Rivera Environmental Via Verde JD. 1957-82. USGS. Topo graphic Maps of the Puerto Rico Quadrangles. 1987. USFWS. National Wetland Inventory Maps. 2010. Puerto Rico Planning Board. Aerial Photographs.

## Legend

- 24" Pipe

Workspace

HDD Crossing

Open Cut Crossing

Drill Crossing

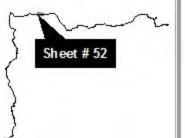
Wetlands/ Waters No Fill

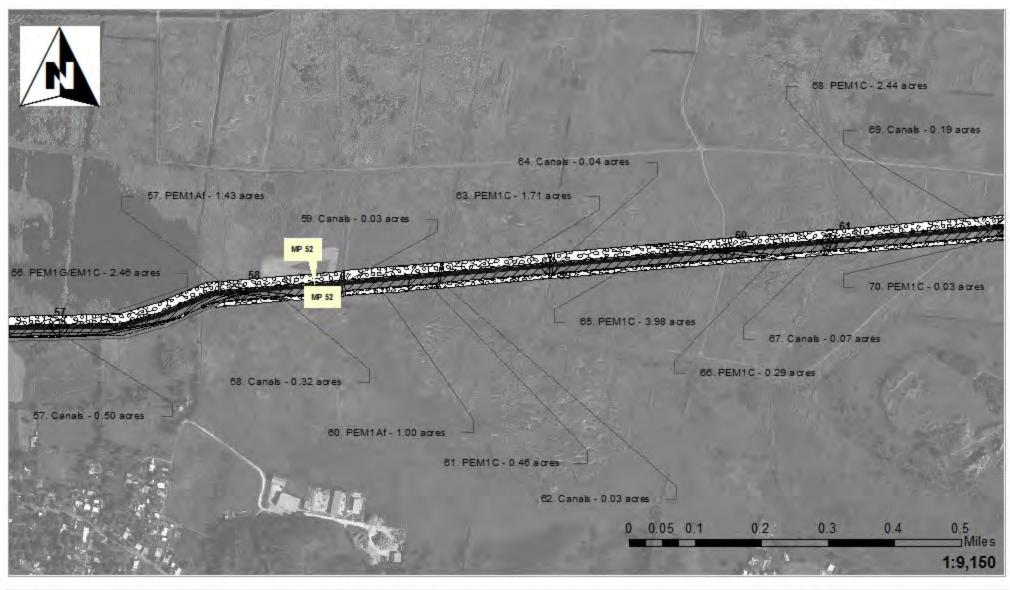
Wetland Impacts Acres

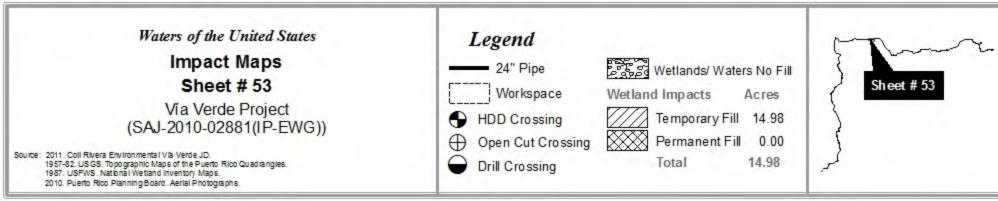
Temporary Fill 14.30

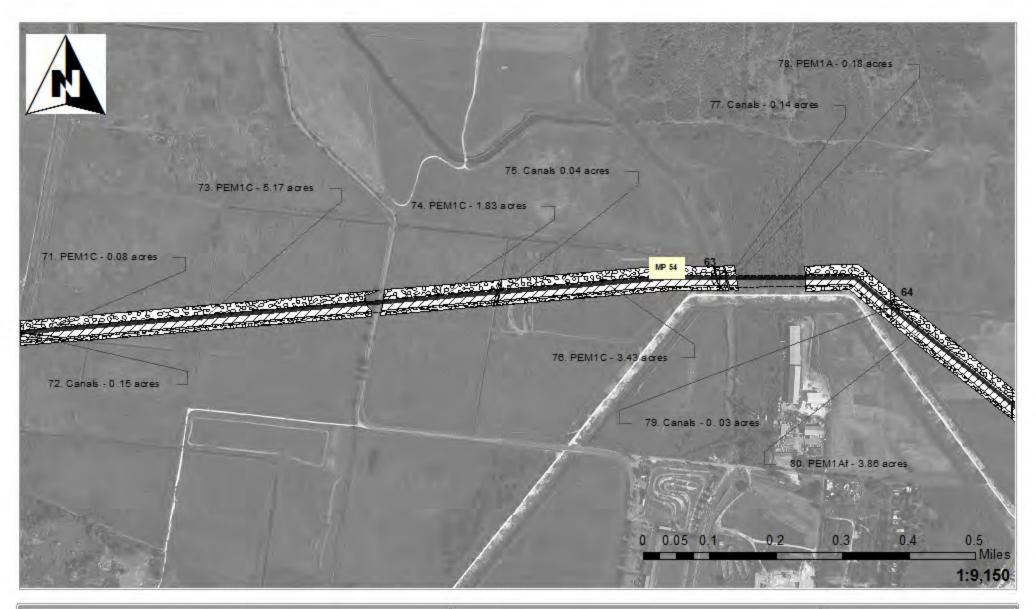
Permanent Fill 0.26

Total 14.56









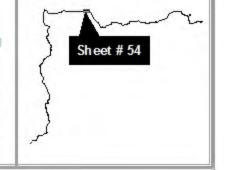



Source: 2011. Coll Rivera Environmental V (a Verde JD. 1957-82. US GS. Topo graphic Maps of the Puerto Rico Quadrangles. 1987. USFWS. National Wetland Inventory Maps. 2010. Puerto Rico Planning Board. Aerial Photographs.

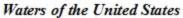
## Legend



Drill Crossing Total 14.93







Via Verde Project (SAJ-2010-02881(IP-EWG))

Source: 2011. Coll Rivera Environmental V/a Verde JD. 1957-82. USGS. Topographic Maps of the Puerto Rico Quadrangles. 1987. USFWS. Nat bna! Wetland Inventory Maps. 2010. Puerto Rico Planning Board. Aerial Photographs.

## Legend

24" Pipe

Workspace

HDD Crossing

Open Cut Crossing

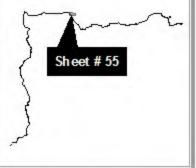
Drill Crossing

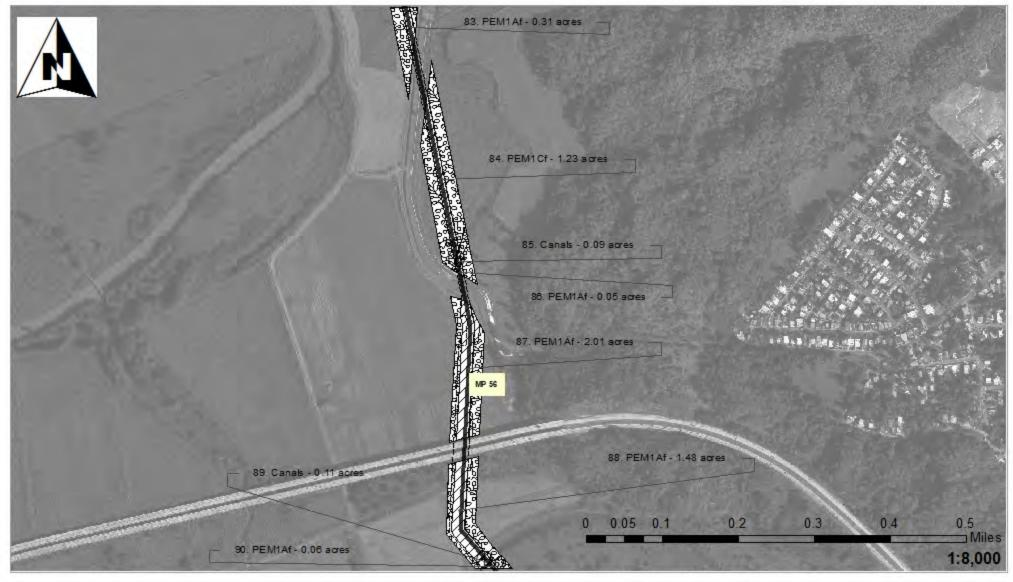
Wetlands/ Waters No Fill

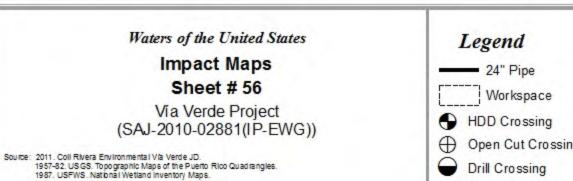
Wetland Impacts Acres

Temporary Fill 6.94
Permanent Fill 0.00

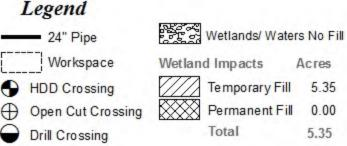
Total 6.94

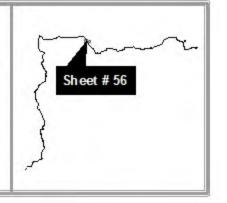


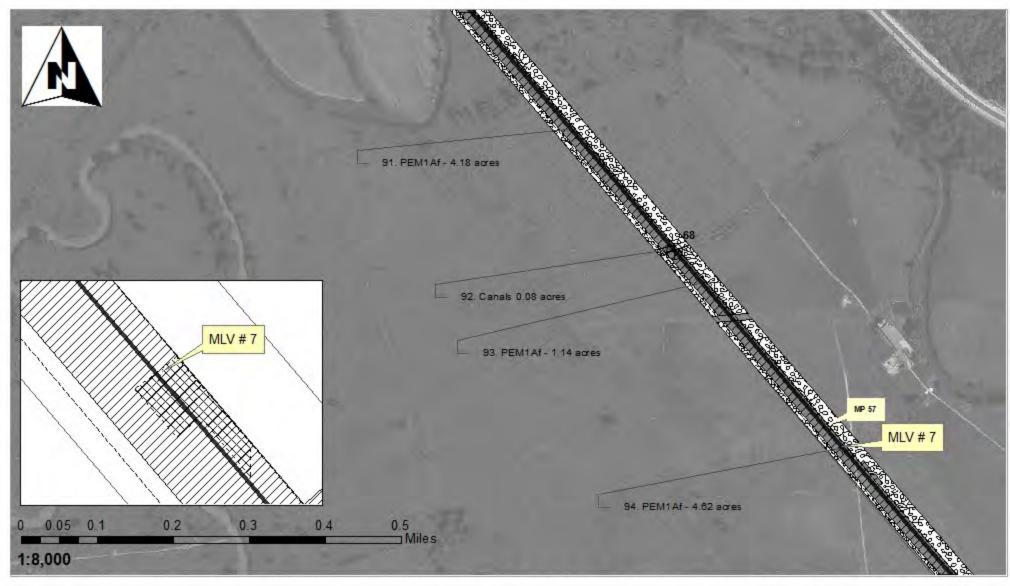


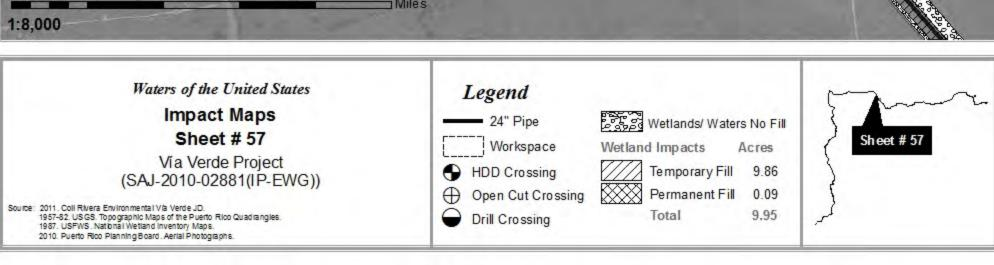


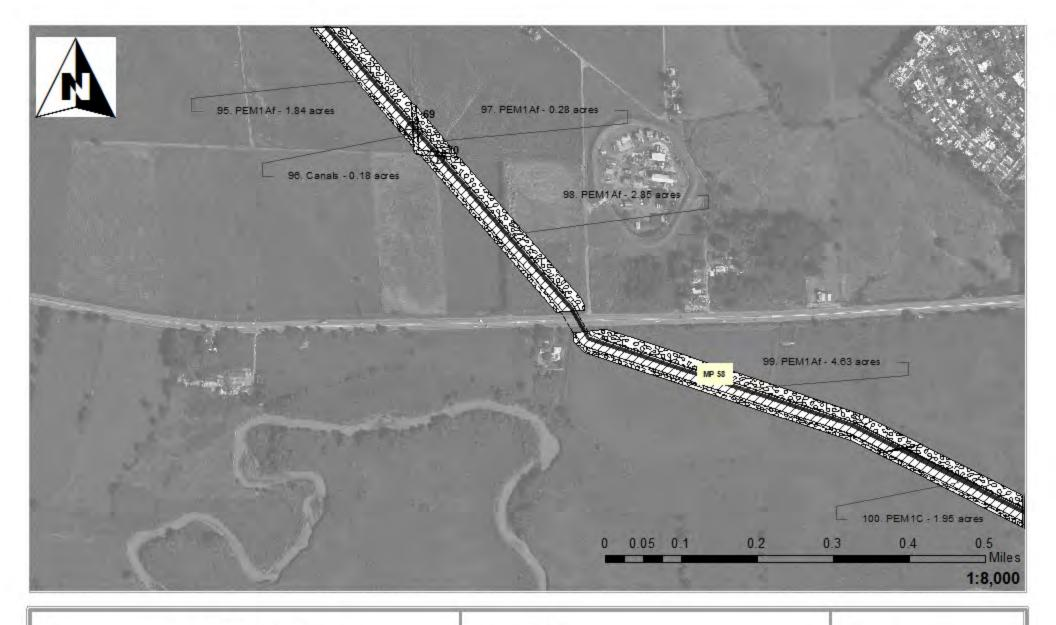
2010. Puerto Rico Planning Board. Aerial Photographs.

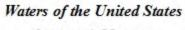












Vía Verde Project (SAJ-2010-02881(IP-EWG))

Source: 2011. Coll Rivera Environmental Via Verde JD. 1957-82. USGS. Topo graphic Maps of the Puerto Rico Quadrangles. 1987. USFWS. National Wetland Inventory Maps. 2010. Puerto Rico Planning Board. Aerial Photographs.

## Legend

24" Pipe

Workspace

HDD Crossing

Open Cut Crossing **Drill Crossing** 

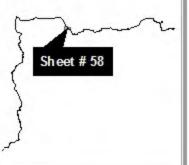
Wetlands/ Waters No Fill

Wetland Impacts Acres

Temporary Fill 11.73

Permanent Fill 0.00

Total 11.73







Via Verde Project (SAJ-2010-02881(IP-EWG))

Source: 2011. Coll Rivera Environmental IV(a Verde JD. 1957-82. USGS. Topographic Maps of the Puerto Rico Quadrangles. 1987. USFWS. National Wetland Inventory Maps. 2010. Puerto Rico Planning Board. Aertal Photographs.

## Legend

24" Pipe

Workspace

HDD Crossing

Open Cut Crossing

Drill Crossing

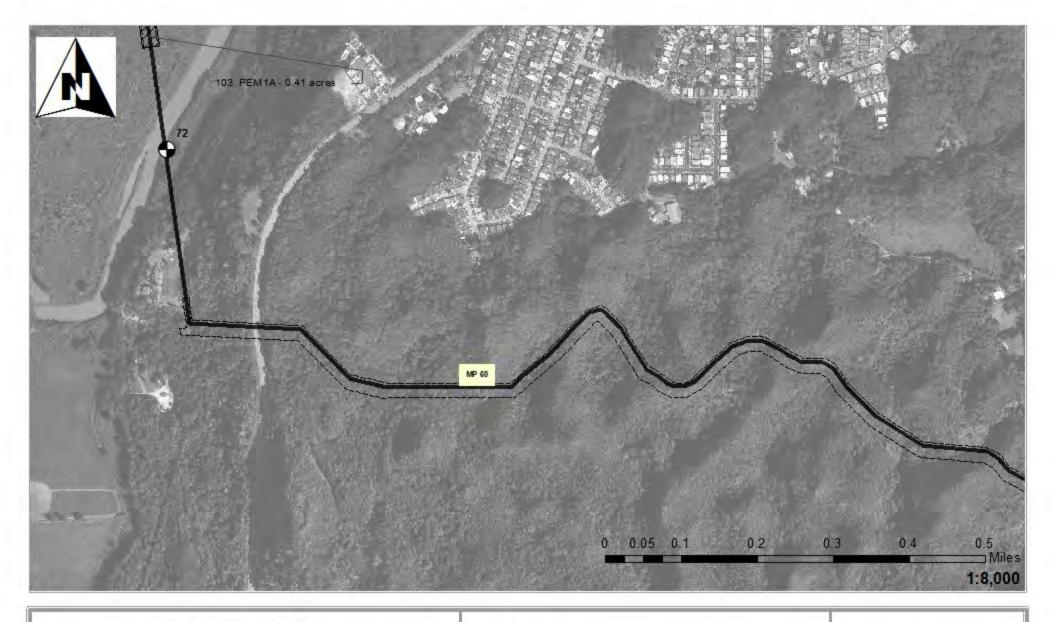
Wetlands/ Waters No Fill

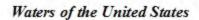
Wetland Impacts Acres

Temporary Fill 7.81
Permanent Fill 0.00

Total 7,81

Sheet # 59





Via Verde Project (SAJ-2010-02881(IP-EWG))

Source: 2011. Coll Rivera Environmental VIa Verde JD. 1957-82. USGS. Topographic Maps of the Puerto Rico Quadrangles. 1987. USFWS. National Wetland Inventory Maps. 2010. Puerto Rico Planning Board. Aerial Photographs.

## Legend

24" Pipe

Workspace

HDD Crossing

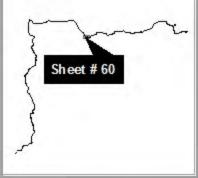
Open Cut Crossing


Drill Crossing

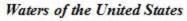
Wetlands/ Waters No Fill

Wetland Impacts Acres

Temporary Fill 0.41
Permanent Fill 0.00







Vía Verde Project (SAJ-2010-02881(IP-EWG))

Source: 2011. Coll Rivera Environmental Via Verde JD. 1957-82. USGS. Topo graphic Maps of the Puerto Rico Quadrangles. 1987. USFWS. National Wetland Inventory Maps. 2010. Puerto Rico Planning Board. Aerial Photographs.

## Legend

- 24" Pipe

Workspace

HDD Crossing

Open Cut Crossing

Drill Crossing

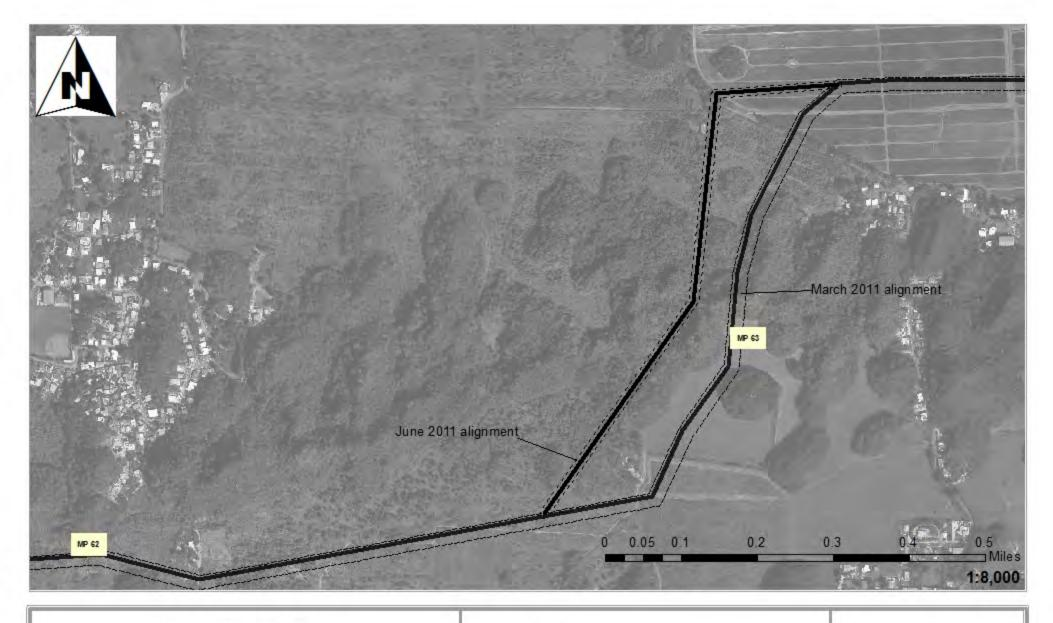


Wetlands/ Waters No Fill

Wetland Impacts Acres

Temporary Fill 0.00 Permanent Fill 0.00







Vía Verde Project (SAJ-2010-02881(IP-EWG))

Source: 2011. Coll Rivera Environmental V/a Verde JD. 1957-82. USGS. Topo graphic Maps of the Puerto Rico Quadrangles. 1987. USFWS. National Wetland Inventory Maps. 2010. Puerto Rico Planning Board. Aerial Photographs.

## Legend

24" Pipe

Workspace

HDD Crossing

Open Cut Crossing

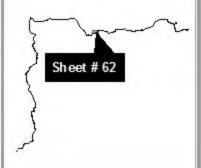
Drill Crossing




Wetlands/ Waters No Fill

Wetland Impacts Acres

Temporary Fill 0.00 Permanent Fill 0.00





## Impact Maps Sheet # 63

Via Verde Project (SAJ-2010-02881(IP-EWG))

Source: 2011. Coll Rivera Environmental Via Verde JD. 1957-82. USGS. Topographic Maps of the Puerto Rico Quadrangles. 1987. USFWS. Nat bnal Wetland Inventory Maps. 2010. Puerto Rico Planning Board. Aerial Photographs.

## Legend

24" Pipe

Workspace

HDD Crossing

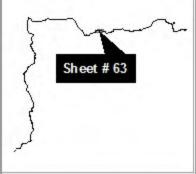
Open Cut Crossing

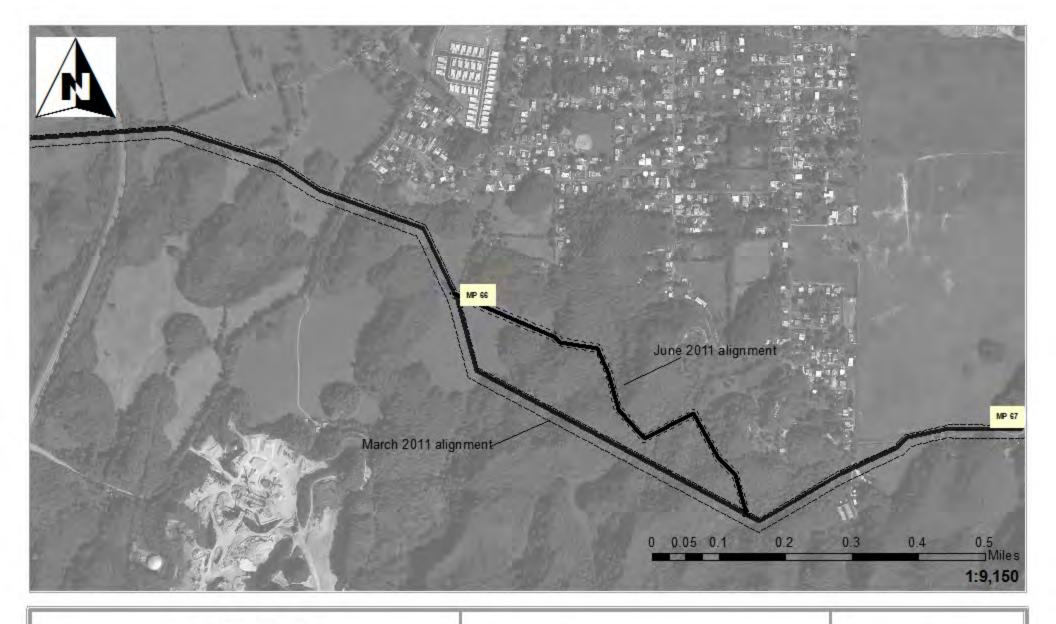
Drill Crossing

Wetlands/ Waters No Fill

Wetland Impacts Acres

Temporary Fill 0.00
Permanent Fill 0.00







Vía Verde Project (SAJ-2010-02881(IP-EWG))

Source: 2011. Coll Rivera Environmental Via Verde JD. 1957-82. USGS. Topo graphic Maps of the Puerto Rico Quadrangles. 1987. USFWS. National Wetland Inventory Maps. 2010. Puerto Rico Planning Board. Aerial Photographs.

## Legend

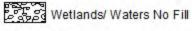
24" Pipe

Workspace

HDD Crossing

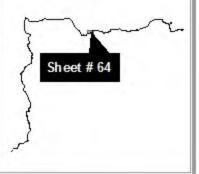
Open Cut Crossing

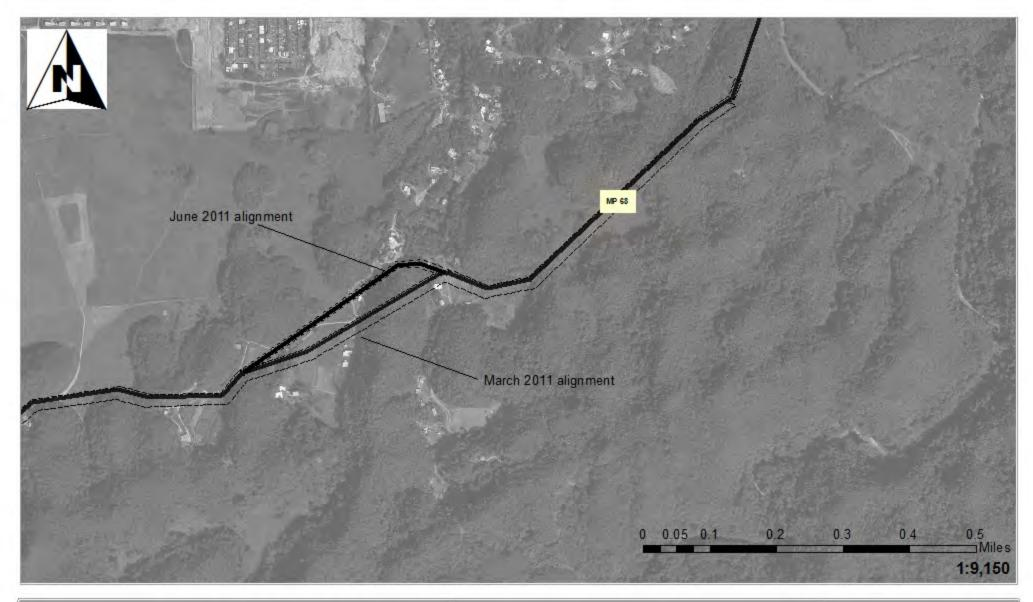
**Drill Crossing** 

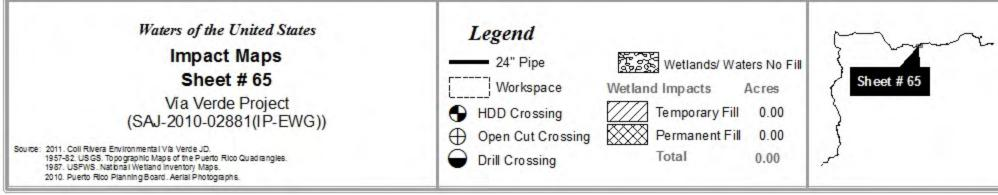


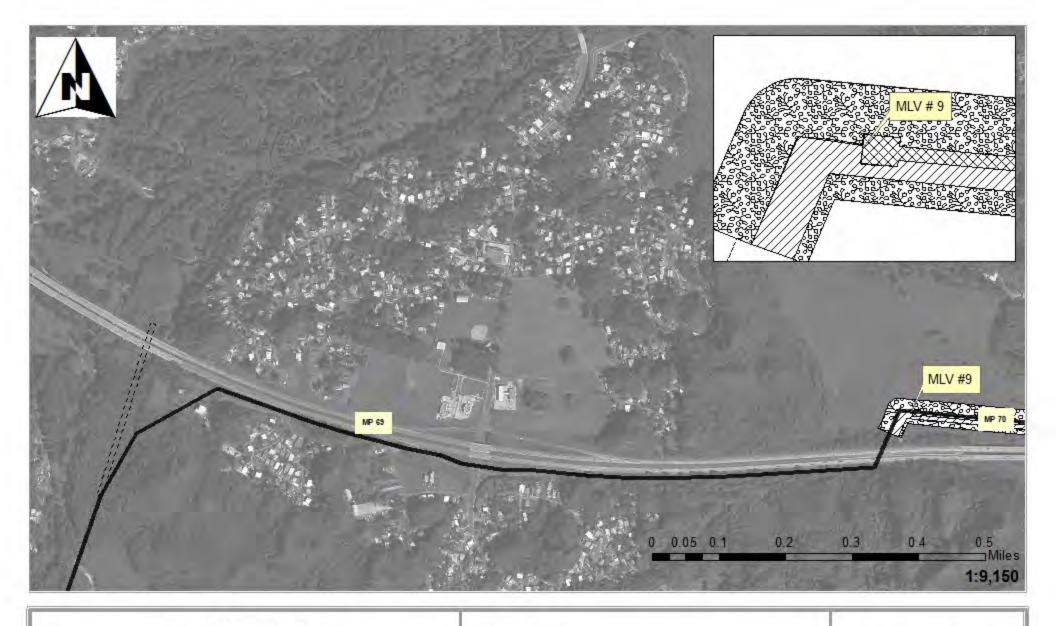
Wetland Impacts Acres

Temporary Fill 0.00 Permanent Fill 0.00









## **Impact Maps** Sheet #66

Vía Verde Project (SAJ-2010-02881(IP-EWG))

Source: 2011. Coll Rivera Environmental Via Verde JD. 1957-82. USGS. Topo graphic Maps of the Puerto Rico Quadrangles. 1987. USFWS. National Wetland Inventory Maps. 2010. Puerto Rico Planning Board. Aerial Photographs.

## Legend

- 24" Pipe Workspace

Wetlands/ Waters No Fill Wetland Impacts

Acres

HDD Crossing

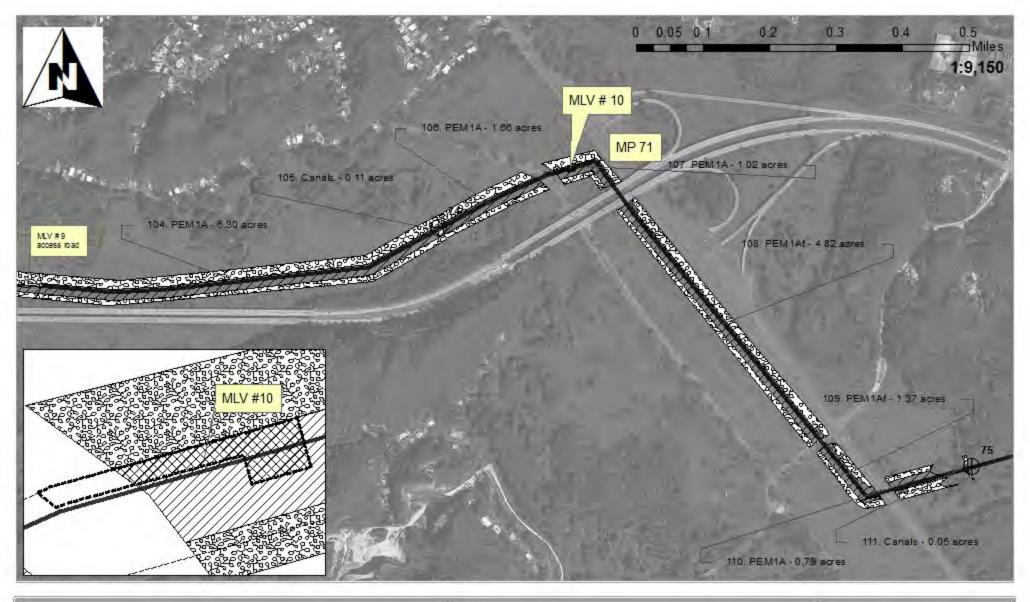
Temporary Fill 1.36

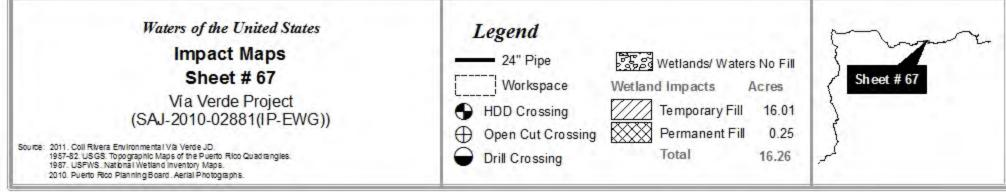
Open Cut Crossing Permanent Fill 0.55


Drill Crossing

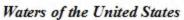
Total 1.91












Vía Verde Project (SAJ-2010-02881(IP-EWG))

Source: 2011. Coll Rivera Environmental Via Verde JD. 1957-82. USGS. Topo graphic Maps of the Puerto Rico Quadrangles. 1987. USFWS. National Wetland Inventory Maps. 2010. Puerto Rico Planning Board. Aerial Photographs.

## Legend



Workspace

HDD Crossing Open Cut Crossing

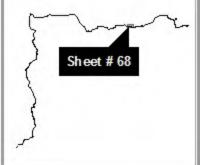
Drill Crossing



Wetlands/ Waters No Fill

Wetland Impacts Acres







## **Impact Maps** Sheet #69

Vía Verde Project (SAJ-2010-02881(IP-EWG))

Source: 2011. Coll Rivera Environmental Via Verde JD. 1957-82. USGS. Topo graphic Maps of the Puerto Rico Quadrangles. 1987. USFWS. National Wetland Inventory Mapas. 2010. Puerto Rico Planning Board. Aerial Photographs.

## Legend

24" Pipe

Workspace

HDD Crossing

Open Cut Crossing

**Drill Crossing** 

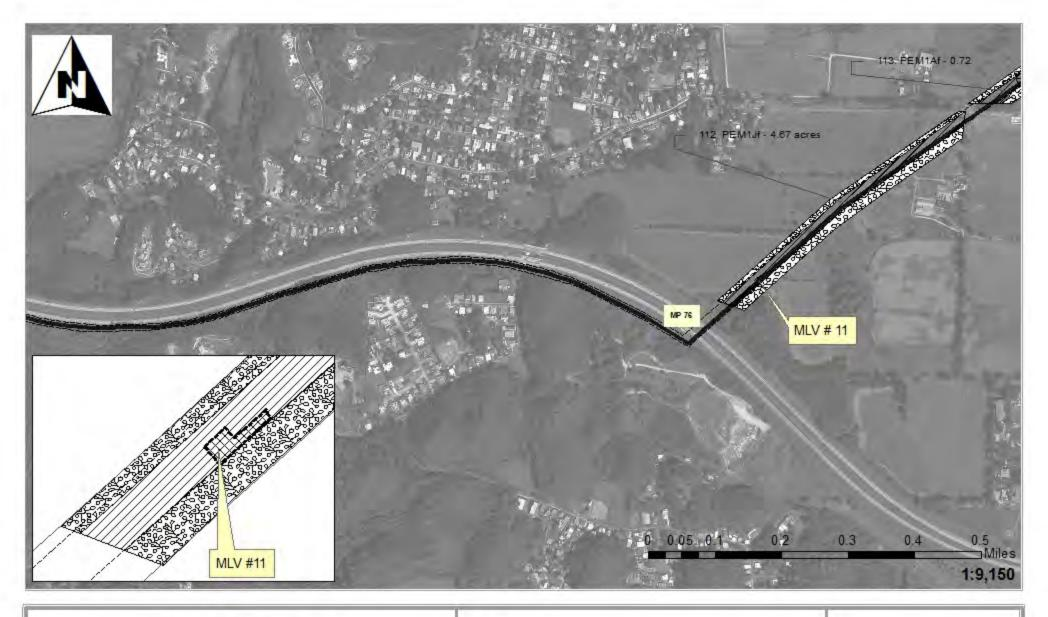


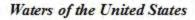
Wetlands/ Waters No Fill

Wetland Impacts Acres

Temporary Fill 0.00 Permanent Fill 0.00







Vía Verde Project (SAJ-2010-02881(IP-EWG))

Source: 2011. Coll Rivera Environmental V/a Verde JD. 1957-82. USGS. Topo graphic Maps of the Puerto Rico Quadrangles. 1987. USFWS. National Wetland Inventory Maps. 2010. Puerto Rico Planning Board. Aerial Photographs.

## Legend

- 24" Pipe

Workspace

HDD Crossing

Open Cut Crossing

Drill Crossing

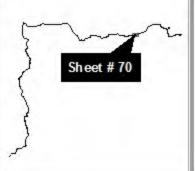


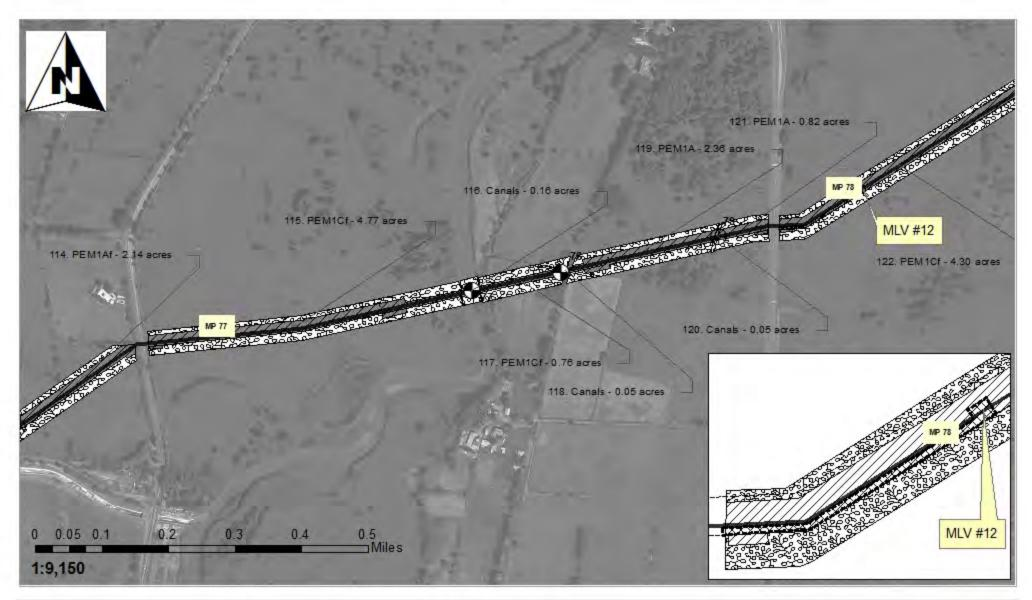
Wetlands/ Waters No Fill

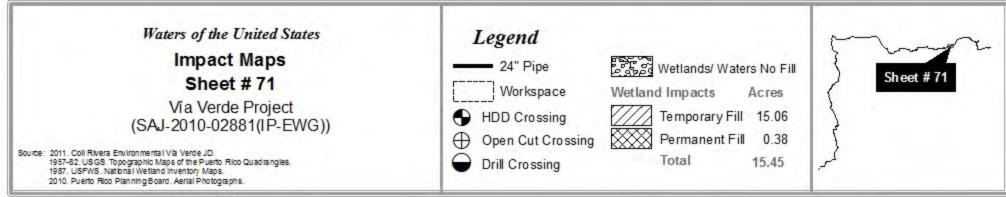
Wetland Impacts Acres

Temporary Fill 5.19 Permanent Fill 0.10

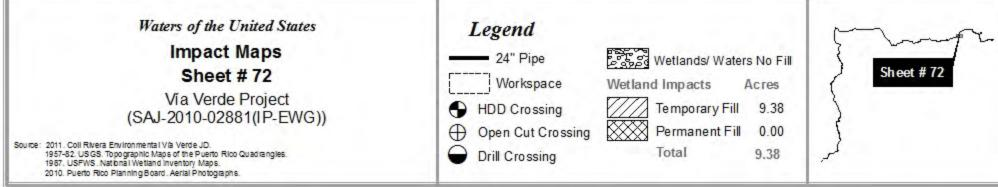
Total 5.29

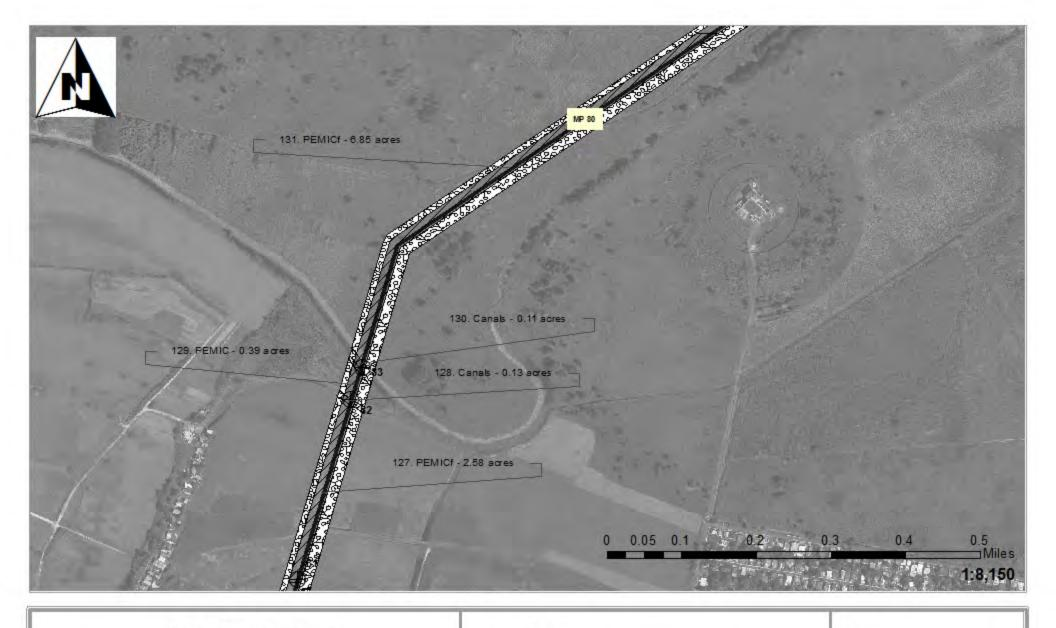


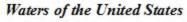












Via Verde Project (SAJ-2010-02881(IP-EWG))

Source: 2011. Coll Rivera Environmental V (a Verde JD. 1957-82. USGS. Topographic Maps of the Puerto Rico Quadrangles. 1987. USFWS. Nat bna! Wetland inventory Maps. 2010. Puerto Rico Planning Board. Aerial Photographs.

# Legend

24" Pipe

Workspace

HDD Crossing

Open Cut Crossing

Drill Crossing

Wetlands/ Waters No Fill

Wetland Impacts Acres

Temporary Fill 10.06
Permanent Fill 0.00

Total 10.06

Sheet # 73



#### Impact Maps Sheet # 74

Via Verde Project (SAJ-2010-02881(IP-EWG))

Source: 2011. Coll Rivera Environmental VIa Verde JD. 1957–82. US GS. Topo graphic Maps of the Puerto Rico Quadrangles. 1987. USFWS. Nat bina I Wetland Inventory Maps. 2010. Puerto Rico Planning Board. Aerial Photographs.

# Legend

24" Pipe

Workspace

HDD Crossing

Open Cut Crossing

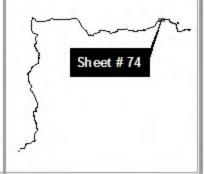
Drill Crossing

Wetlands/ Waters No Fill

Wetland Impacts Acres

Temporary Fill 11.69
Permanent Fill 0.00

Total 11.69





### Impact Maps Sheet # 75

Vía Verde Project (SAJ-2010-02881(IP-EWG))

Source: 2011. Coll Rivera Environmental Via Verde JD. 1957-82. USGS. Topographic Maps of the Puerto Rico Quadrangles. 1987. USFWS. Nat bnal Wetland Inventory Maps. 2010. Puerto Rico Planning Board. Aerial Photographs.

# Legend

24" Pipe

Workspace

HDD Crossing

Open Cut Crossing

Drill Crossing

Wetlands/ Waters No Fill

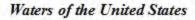
Wetland Impacts Acres

Temporary Fill 0.00
Permanent Fill 0.00

Total 0.00







Via Verde Project (SAJ-2010-02881(IP-EWG))

Source: 2011. Coll Rivera Environmental VIa Verde JD. 1957-82. USGS. Topographic Maps of the Puerto Rico Quadrangles. 1987. USFWS. National Wetland Inventory Maps. 2010. Puerto Rico Planning Board. Aerial Photographs.

# Legend

24" Pipe

Workspace

HDD Crossing

Open Cut Crossing

Drill Crossing

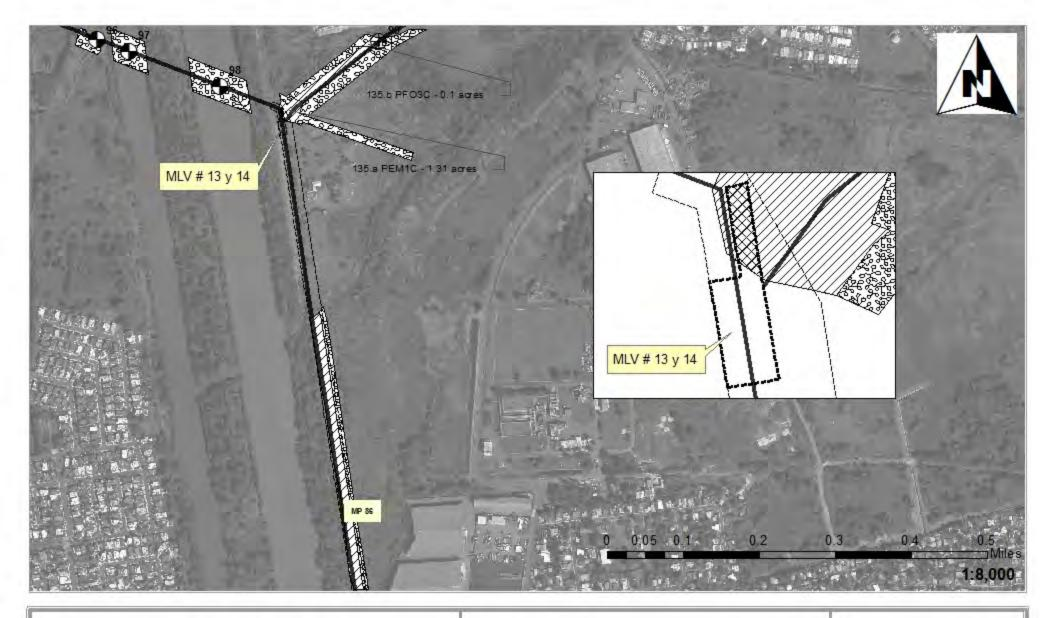
Wetlands/ Waters No Fill

Wetland Impacts Acres

Temporary Fill 0.00
Permanent Fill 0.00

Total 0.00







Vía Verde Project (SAJ-2010-02881(IP-EWG))

Source: 2011. Coll Rivera Environmental IV(a Verde JD. 1957-82. USGS. Topographic Maps of the Puerto Rico Quadrangles. 1987. USFWS. National Wetland Inventory Maps. 2010. Puerto Rico Planning Board. Aertal Photographs.

# Legend

24" Pipe

Workspace

HDD Crossing

Open Cut Crossing

Drill Crossing

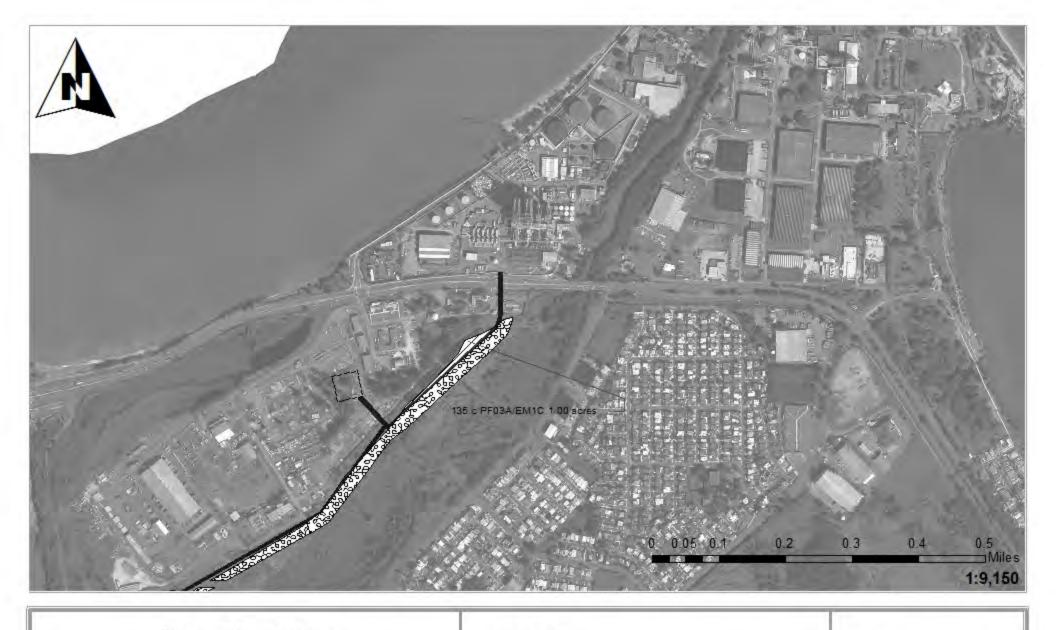
Wetlands/ Waters No Fill

Wetland Impacts Acres

Temporary Fill 4.35
Permanent Fill 0.04

Total 4.39





### **Impact Maps Sheet #78**

Vía Verde Project (SAJ-2010-02881(IP-EWG))

Source: 2011. Coll Rivera Environmental Via Verde JD. 1957-82. USGS. Topo graphic Maps of the Puerto Rico Quadrangles. 1987. USFWS. National Wetland Inventory Maps. 2010. Puerto Rico Planning Board. Aerial Photographs.

# Legend

- 24" Pipe

Wetland No Fill

Workspace

Wetland Impacts

Acres

HDD Crossing

Permanent Fill

Temporary Fill 1.00 0.00

Open Cut Crossing Drill Crossing

Total 1.00 Sheet # 78



### Impact Maps Sheet # 79

Via Verde Project (SAJ-2010-02881(IP-EWG))

Source: 2011. Coll Rivera Environmental Via Verde JD. 1957-82. USGS. Topographic Maps of the Puerto Rico Quadrangles. 1987. USFWS. Nat bna! Wetland Inventory Mapas. 2010. Puerto Rico Planning Board. Aerial Photographs.

# Legend

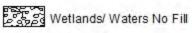
24" Pipe

Workspace

♣ HDD Crossing

Open Cut Crossing

Drill Crossing

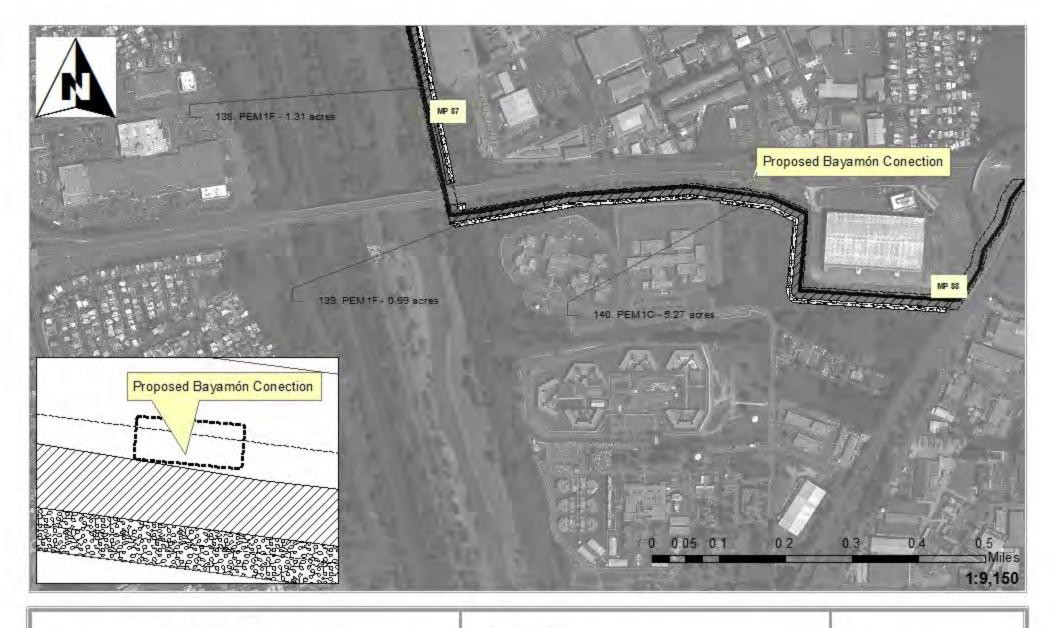


Wetland Impacts Acres

Temporary Fill 6.06
Permanent Fill 0.00

Total 6.06







Vía Verde Project (SAJ-2010-02881(IP-EWG))

Source: 2011. Coll Rivera Environmental VIa Verde JD. 1957-82. USGS. Topographic Maps of the Puerto Rico Quadrangles. 1987. USFWS. Nat bna I Wetland Inventory Maps. 2010. Puerto Rico Planning Board. Aerial Photographs.

# Legend

24" Pipe

Workspace

HDD Crossing

Open Cut Crossing

Drill Crossing

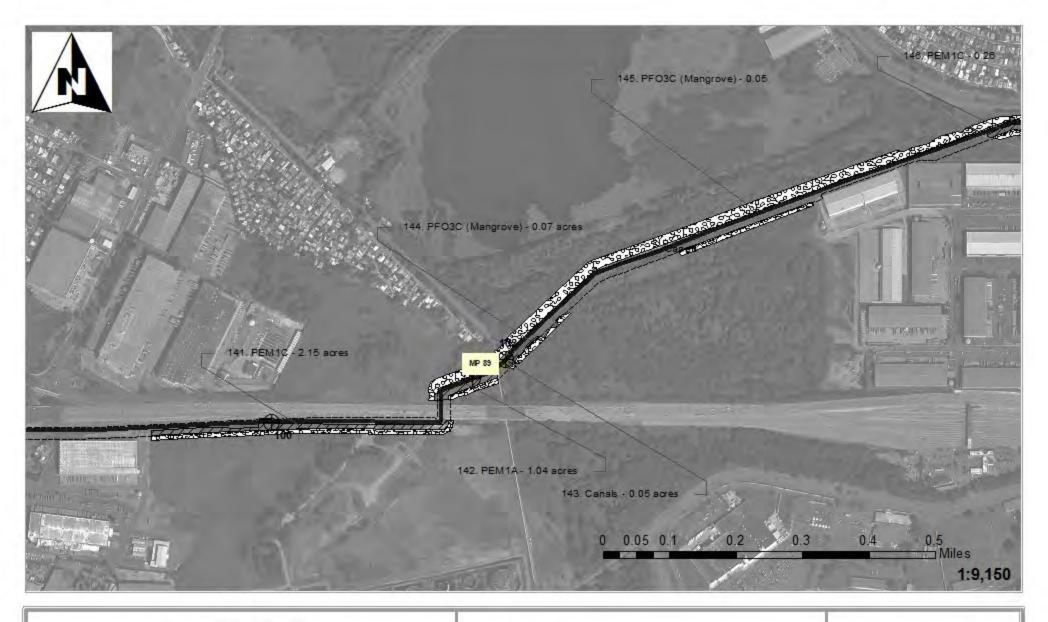
Wetlands/ Waters No Fill

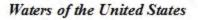
Wetland Impacts Acres

Temporary Fill 7.51
Permanent Fill 0.00

Total 7.51







Vía Verde Project (SAJ-2010-02881(IP-EWG))

Source: 2011. Coll Rivera Environmental Via Verde JD. 1957-82. USGS. Topo graphic Maps of the Puerto Rico Quadrangles. 1987. USFWS. Nat bnal Wetland Inventory Maps. 2010. Puerto Rico Planning Board. Aerial Photographs.

### Legend

24" Pipe

Workspace

HDD Crossing

Open Cut Crossing

Drill Crossing

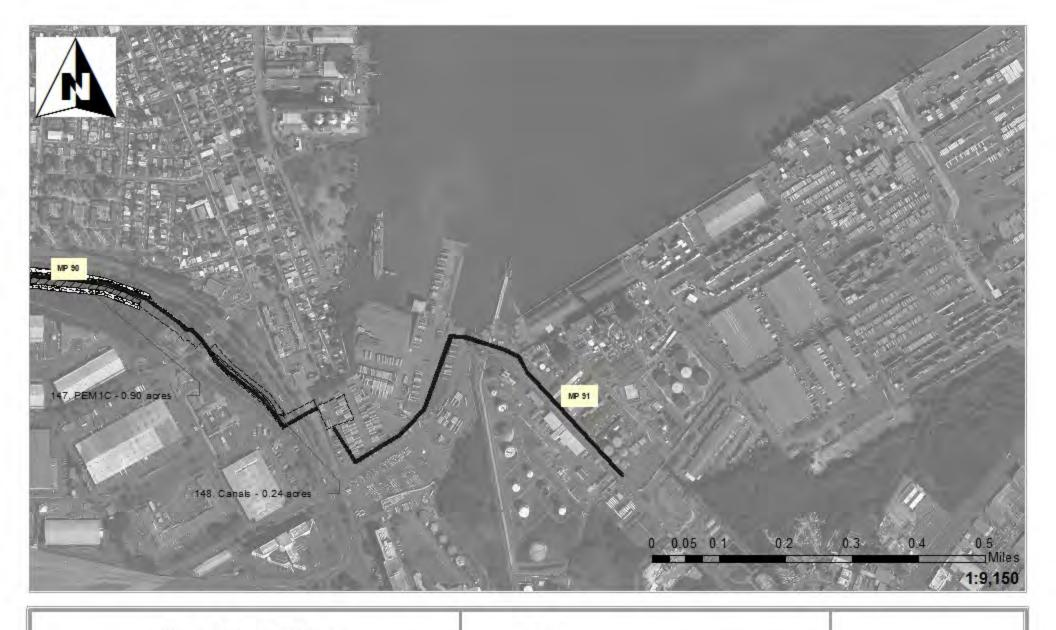
Wetlands/ Waters No Fill

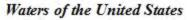
Wetland Impacts Acres

Temporary Fill 3.63
Permanent Fill 0.00

Total 3.63







Vía Verde Project (SAJ-2010-02881(IP-EWG))

Source: 2011. Coll Rivera Environmental V/a Verde JD. 1957-82. USGS. Topo graphic Maps of the Puerto Rico Quadrangles. 1987. USFWS. National Wetland Inventory Maps. 2010. Puerto Rico Planning Board. Aerial Photographs.

# Legend

24" Pipe

Workspace

HDD Crossing

Open Cut Crossing

**Drill Crossing** 

Wetlands/ Waters No Fill

Wetland Impacts Acres

Temporary Fill 1.14 Permanent Fill 0.00

> Total 1.14

Sheet #82