UNITED STATES MARINE CORPS Marine Corps Base Camp Lejeune, North Carolina 28542-5001

11 JUL 1986 c5420/28C FAC 1 1 JUL 1986

From: Chairman, Environmental Enhancement/Impact Review Board

Subj: MEETING OF ENVIRONMENTAL ENHANCEMENT/IMPACT REVIEW BOARD

(a) BO 11015.2G Ref: (b) BO 11000.1B

FAC har

(1) Proposed Expansion of G-10 Impact Area Encl: (2) Detailed Concept Plan for Mechanized Maneuver Course (MMC)

1. In accordance with the provisions of references (a) and (b), a meeting of the subject Board is scheduled in the Conference Room of Building 1 at 1400, 17 July 1986. Advisors to the Board are also invited to attend.

The Board will review the enclosures and provide guidance to 2. 2d Marine Division as the action sponsor. Enclosure (1) describes numerous environmental issues to be addressed in the proposed G-10 expansion, which requires preparation of an Environmental Assessment (EA). Further, enclosure (2) provides a detailed MMC plan as requested by the Board at the 30 January meeting. The MMC plan also requires an EA.


At the Board meeting, preparation of an EA for both projects by a team of Base and 2d Marine Division personnel will be discussed. Members and advisors knowing of other agenda items should notify the Chairman at extension 3034 as soon as possible prior to the meeting.

DISTRIBUTION: (Members) Rep, 2d MarDiv (G-4) Rep, 2d FSSG (G-4) Rep, 6th MAB (G-4) Rep, MCAS, NR (S-4) TF-ACO MAIN PWO

(Advisors) Dir, NREA SupvEcologist BWildlifeMgr BGame Protector, PMO SAFD SJA DRMO Ch, VetMed Svc, NH Ch, Occup/PrevMed, NH









UNITED STATES MARINE CORPS 10th Marines, 2d Marine Division, FMF Camp Lejeune, North Carolina 28542-5515

IN REPLY REFER TO 11020 CO 29 May 86

From: Commanding Officer, 10th Marines To: Commanding General, 2d Marine Division, FMF (Attn: DivEngr)

- Subj: REQUEST FOR ENVIRONMENTAL IMPACT REVIEW: G-10 EXPANSION/MOBILE OBSERVATION CIRCUIT COURSE
- Ref: (a) PhonCon 10th Marines (Capt Matthews)/2d Marine Division (LtCol Marapoti) of 23 May 86
 - (b) Base Order 11000.1B
 - (c) CO, 10th Mar 1tr 11102 CO 28 Feb 86
 - (d) Meeting of 4 Feb 86 between 10th Marines, Range Control Off, EOD Off, and Base Environmental Engineer
 - (e) CO, 10th Mar 1tr 11019 CO of 15 Jan 86

Encl: (1) Proposed Expansion of G-10 Impact Area

- (2) Mobile OP Circuit Course
- (3) Initial Rough Environmental Disturbance of Affected Area Expansion
- (4) Factors for Enlargement of G-10 Impact Area

1. Pursuant to references (a) and (b) this request is submitted to commence the Environmental Impact Review of the G-ID Expansion/OP Circuit Course as initially proposed in enclosures (1) and (2).

2. The expansion of the G-10 Impact Area_is considered necessary to enhance the capabilities of the G-10 Range, (references (c) and (e)), with respect to absorption of the effects from current and future fragmenting munitions. The proposed expansion of G-10 will afford greater flexibility for artillery, as the long axis of the G-10 Impact Area will be along the trajectories for a significant number of gun positions to the South and North. The Mobile OP Circuit Course will lend realism to F.O. training vice the static positioning that is currently used.


3. The parameters of future expansion of G-10 to the South towards the junction of Sneads Ferry Road and Highway 172 has several environmental factors to consider that are beyond the expertise of this command. Enclosure (3) graphically displays the area and by color outlines the natural vegetation/habitat that will be affected.

4. The Potential Environmental Impact/Considerations that must be addressed as required by reference (b) are as follows:

a. <u>Air Quality</u>: Will there be any open burning associated with the project/action? <u>UNKNOWN</u>. Will there be any new boilers, incinerators or fuel storage tanks (larger than 1,000 gallons) provided? <u>NO</u>. Will there be any paint booths, solvent vats, degreasers or other vapor-producing industrial processes involved? <u>NO</u> Will project cause dust problems? <u>UNKNOWN</u>.

b. Land Quality: Will the action require use of significant amount of earthen fill material? NO. Will there be an increase in level of soil disturbance/damage to vegetation? YES. Will there be one acre or more of land cleared/disturbed? YES.







c. <u>Groundwater Quality</u>: Does the project involve use of herbicides, insecticides or other pesticides in significant amounts? YES. Does the project involve installation/use of septic tanks, or any other on-site disposal of sanitary waste? <u>NO</u>. Will there be any wells dug or any excavations deeper than twenty feet? <u>NO</u>. Will any toxic or hazardous material/waste requiring disposal be used or generated by the project <u>UNKNOWN</u>. Will the project or action be carried out within 200 feet of a drinking supply well? <u>UNKNOWN</u>.

d. Surface Water Quality: Is the project located on or in a water body or adjacent to a 100-year flood plain? UNKNOWN. Will the project involve construction of drainage ditches/underground drains for purposes of lowering water table? UNKNOWN. Will all water waste be connected to sanitary sewer? UNKNOWN. Will there be an increase in erosion/siltation from soil disturbing activity? UNKNOWN. Will petroleum oil and lubricants be routinely stored or used at the site? NO. Will the project increase rates of surface/storm water run-off? UNKNOWN.


e. <u>Natural Resources</u>: Will there be a loss of forest land? <u>YES</u>. Will public access for hunting, boating, fishing, etc., be restricted? <u>YES</u>. Is there a change in land use from what is presently shown in Base Master Plan? <u>YES</u>. Will removal of existing vegetation be required? <u>YES</u>. Are there any known effects on any endangered species? <u>YES</u>. Does the project involve the purchase or sale of any real estate? NO.

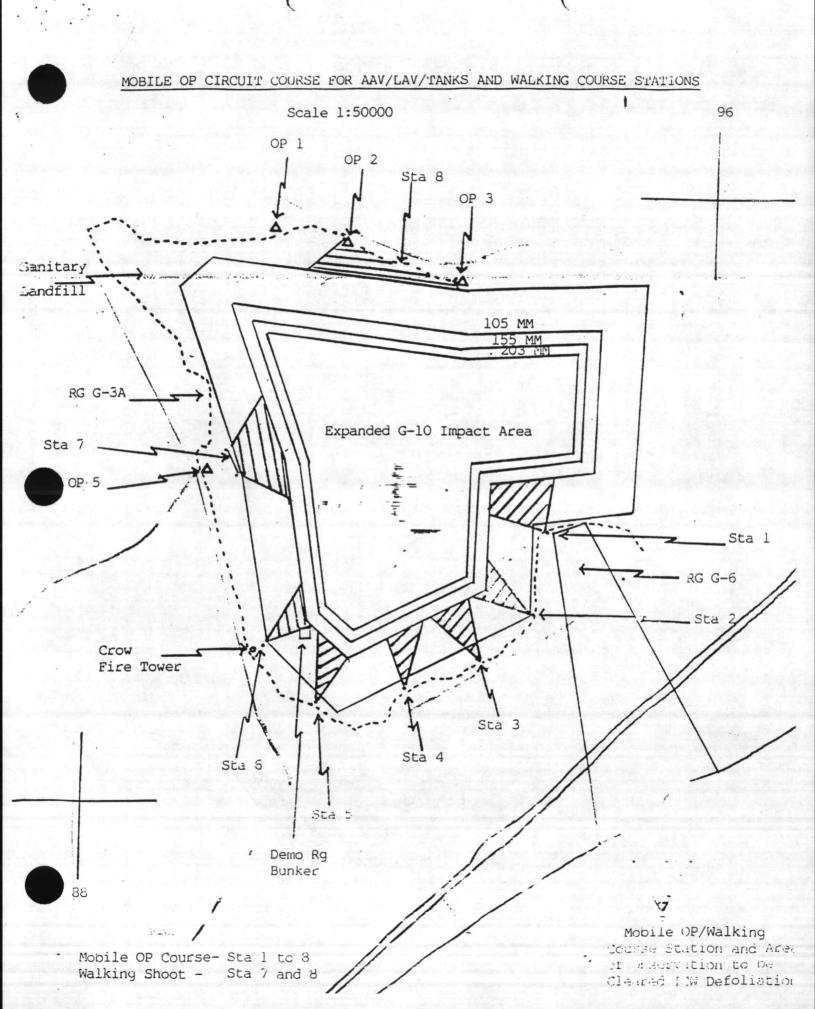
f. <u>Socio-Economic Considerations</u>: Will the project cause an increase/decrease in on or off-base military population? <u>NO</u>. Will there be any increased demand on a local or state government to provide services? <u>NO</u>. Will there be any changes to traffic flow and patterns on or off-base? <u>NO</u>. Will any noise, traffic, dust, etc., be generated which may affect off-base persons or property? <u>YES</u>. Is there any known controversy associated with the type of project or action proposed? <u>UNKNOWN</u>. Are there any mistorical or archaeological sites affected by project/action? NO.


5. Reference (d) identified a myraid of factors that must be considered to bring this project on line. These factors are submitted as enclosure (4) and were used to answer many of the questions addressed in paragraph 4 above.

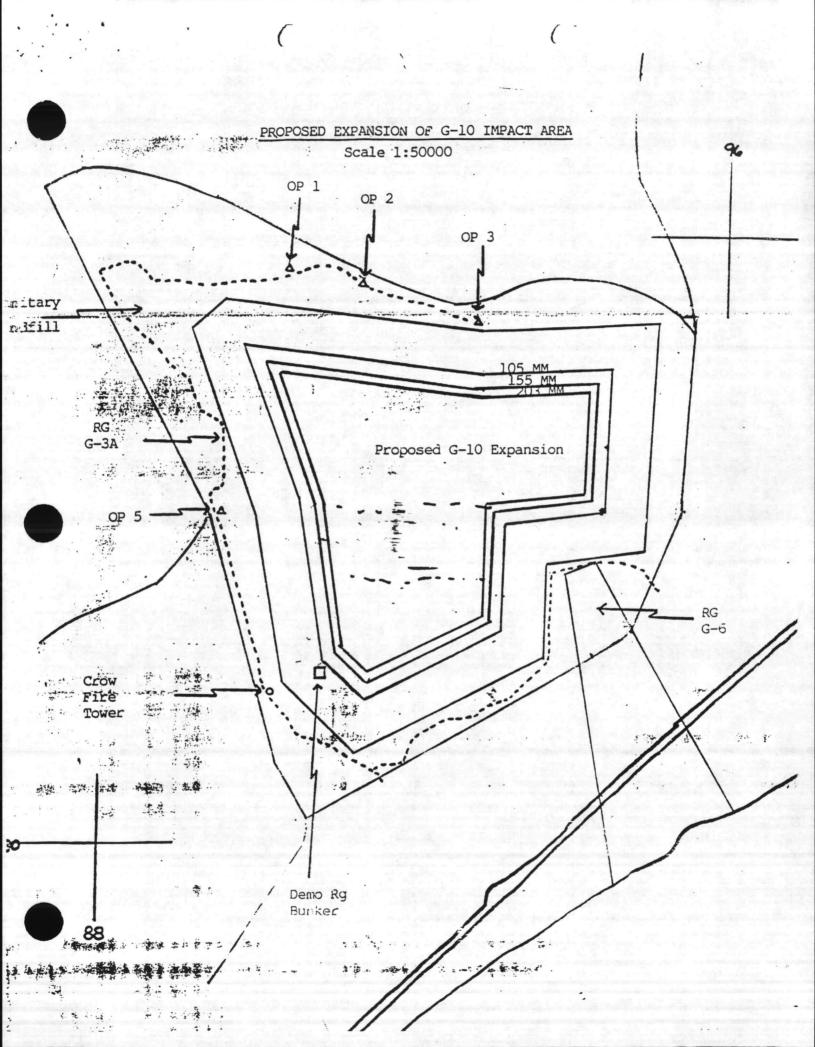
6. Based on the significant environmental issues addressed in enclosure (4), it is obvious that many issues remain to be resolved that require expertise external to this command's capabilities. The scope of impact on the environment will require the mustering of resources from Division, Base and outside experts to bring this project to its full completion.


7. Captain P.J. Matthews is the point of contact for this subject and may be reached at either 5527 or 1640.

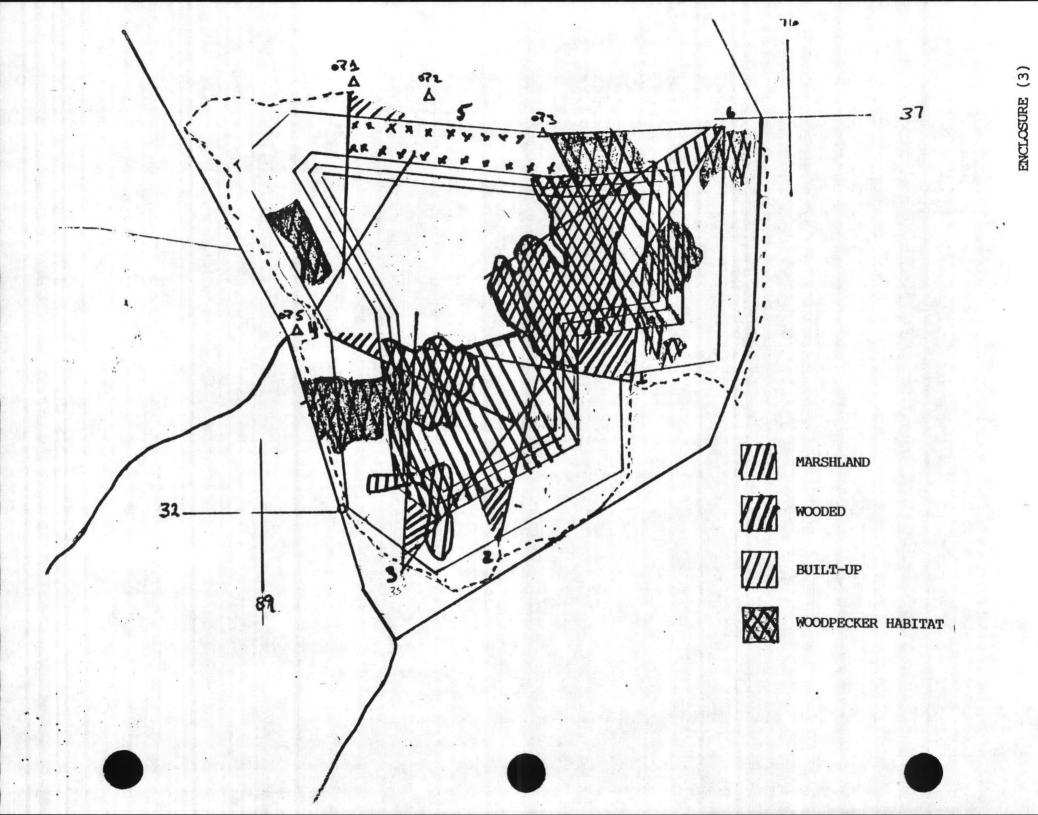















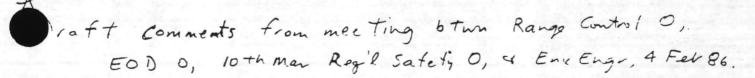
PROPOSED ENLARGEMENT OF G-10 IMPACT AREA

×


I. Factors to consider

- Personnel safety during artillery firing is a major concern driving the expansion.
- Encroachment on G-10 periphery by maneuver units and activities on firing ranges causes reduction by arty units of calculated boundary of target area.
- Firing certain types of arty ammunition (i.e., ICM) is currently prohibited due to inadequate size of impact area.
- Alignment of long axis of impact area with the direction of firing is needed to reduce restricted size of target area.
- Concurrent use of live firing ranges located on the periphery (G-3,G-3A,G-6) must be retained during arty firing into G-10.
- Relocated "F" ranges must also be compatible with use of G-10 as enlarged.
- Unrestricted use of Engineer Demo range vic TLZ Crow must be assured for firing line charge and cratering charges.
- Location of infantry mortal positions along G-10 periphery remains a requirement.
- Long-range arty trajectories in to G-10 from GP's west of New River are impeded by airspace restrictions and prohibitions on firing over inhabited areas and ammo dump.
- Maneuver warfare doctrine using mobile FO's in AAV's, LAV's and tanks can't be currently employed at MCB due to lack of visibility into G-10 from the periphery.
- Combined arms training using FO's with infantry can't be employed at MCB to dismount and conduct a "walking shoot" due to lack of visibility. of new 6P's and improvements to

The amount of off-base arty training, is not reduced by only enlarging the G-10 IA; construction, existing GP,'s would be needed to conduct all required arty training these, such as Regimental Firex's (using 27 GP's), vice Ft. Bragg.



ENCLOSURE (4)



PROPOSED ENLARGEMENT OF G-10 IMPACT AREA (c'd)

I. Factors to consider (ed)

- "Shoot-and-Scoot" arty training is not affected by the size of IA.
 - inert
- MLRS (next round) can't be fired here now because of small size of impact area (requires 7-8km-wide IA).
- Existing roads are adequate for target emplacement & maintenance.
- Obtaining visibility in some portions which can't be mechanically cleared may require use of chemical defoilants.
- II. Environmental Issues Associated with Proposed Enlargement
 - 1) Blast Noise: increased levels require documenting before-and after-levels affecting both on-base and off-base properties.
 - 2) Endangered Species/Red-cockaded Woodpecker:
 - requires consultation with USFWS
 - addresses newly-found colony vic G-4
 - addresses impacts of clearing on existing colonies
 - uses data from 1985/86 population study
 - 3) Wetlands

- -
- assumes minimal drainage improvements for area requiring maintenance by prescribed burning
- uses data mapped by US Fish & Wildlife Service
- clearing (and drainage improvements, if any) requires approval by USCOEngrs:
- 4) Forest Management: of
 - requires mapping, areas to be .harvested/cleared
 - needs estimate of volume of marketable timber affected - estimated long-term loss of revenue due to conversion to

- needs estimated schedule of harvesting program


5) Wildlife Management:

- define impact on Black Bear population

6) Coastal Management:

- increased runoff into Freeman's Creek due to land clearing should be addressed

7) Arch/Historical Sites: - no known sites of significance



PROPOSED ENLARGEMENT OF G-10 IMPACT AREA

III. National Environmental Policy Act/MCO 11000.8B

- require Environmental Assessment (EA) for submission to the HQMC EIS Board per MCO - recommend request LANTDIV develop EA

