PERMIT NO. 67-03

DATE ISSUED 7/20/82

to

STATE OF NORTH CAROLINA

DEPARTMENT OF HUMAN RESOURCES

Division of Health Services

P.O. Box 2091 Raleigh 27602

SOLID WASTE PERMIT

CAMP LEJEUNE MARINE CORPS BA	SE is hereby issued a permit
operate aSANITARY LA	
located ON SNEADS FERRY ROAD	(ONSLOW COUNTY)
in accordance with Article 13B of the G	eneral Statutes of North Carolina and
rules promulgated thereunder and subjec	t to the conditions set forth in this
permit. The facility is located on the	below described property.
BEGINNING at a point 332,151.5691/2,508 thance N 28° 22' 46" W 3,100 feet;	793.014:
thence N 61° 37' 14" E 1,950 feet; thence S 28° 22' 46" E 3,100 feet;	Area = 138.77 acres
thence S 61° 37' 14" W 1,950 feet; to the point of beginning. The above co	cordinates are relative to the
N.C. Coordinate System.	are relative to the




O. W. Strickland, Head

Solid & Hazardous Waste Management

Branch

Environmental Health Section

DHS Form 2371 (Rev. 1/82)



PERMIT N	0.	67-03	
DATE ISS	UED	7/20/82	

SOLID WASTE PERMIT


Conditions of Permit:

POSTA PRINCES POSTA POST


- This permit may be subject to review at an administrative hearing upon petition of anyone whose legal rights, privileges and duties may have been affected by the issuance thereof.
- This permit shall not be effective unless the certified copy is filed in the register of deeds' office, in the grantor index under the name of the owner of the land in the county or counties in which the land is located.
- 3. The "Certification of Recordation of Solid Waste Permit" returned to the Solid & Hazardous Waste Management Branch prior to receiving solid waste at the site.
- 4. This solid waste disposal site is permitted to receive solid waste as defined in 10 NCAC 10G, .0101(31), except that hazardous waste, liquid waste and any other wastes that may pose a threat to the environment or the public health are prohibited from disposal at this site unless prior authorization is obtained from the Division of Health Services.
- 5. This permit is for construction according to plans by McDowell-Jones, P.A., dated March, 1982. Any modification or deviation from the approved plans shall be approved by the N.C. Solid & Hazardous Waste Management Branch.
- 6. The fly ash area is operated so as to provide cover on the horizontal surface daily. The working slope of the area will not require daily cover if the fly ash does not become airborne. The fly ash should be graded and compacted daily, when disposed. Top cover for the fly ash may be other demolition material.
- 7. The grease holding pond is not part of this permit.

The state of the s

- 8. Ground-water monitoring wells are installed as shown in red on pages 1 and 2 of the plans per the enclosed specification.
- 9. Water quality monitoring will be the responsibility of Camp Lejeune Marine Corps Base. Parameters and sampling procedures will be outlined and forwarded Results of water quality tests shall be forwarded to this office annually.



Ronald H. Levine, M.D., M. STATE HEALTH DIREC



DIVISION OF HEALTH SERVICES P.O. Box 2091 Raleigh, N.C. 27602-2091

July 20, 1982

Commanding General United States Marine Corps Marine Corps Base Camp Lejeune, NC 28542 Attn: Asst. Chief of Staff-Facilities

Re: Permit #67-03 Camp Lejeune, Onslow County

Dear Sir:

少一点。**第**350年代

The enclosed plan is approved in accordance with G.S. 130-166. Permit No. 67-03 is issued under conditions provided for on the permit.


If you have any questions, please advise.

. Respectfully ...

J. Gordon Layton, Environmental Engineer Solid & Hazardous Waste Management Branch Environmental Health Section

JGL:ns Enclosure

cc: R. E. Carlson Raymond L. Church Pat McDowell Eris L. Rouse




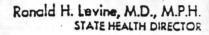
SANITARY LANDFILL OPERATING REQUIREMENTS (See Note 1)


- 1. The following actions should be initiated by Director, Operations Division:
- a. Effect the design and installation of four state approved monitoring wells (See Note 1) at the sanitary landfill.
- b. Develop a job order to construct a sediment basin at the north west end of the sanitary landfill. Plans and specifications for the existing basin at the south east end of the landfill should be used as a guide. At the same time, stabilize any inactive areas of the landfill.
- c. Provide ongoing engineering support required to ensure that slopes/grades/elevations of cuts and fills at landfill are consistent with state requirements (See Note 1).
- 2. The following action should be initiated by Director, M&R Division (See Note 1):
- a. Review the state permit/operating plan carefully with personnel operating the landfill.
 - b. Provide a gate attendant at all times when the landfill is open.
 - c. Ensure that flyash is leveled and covered with dirt daily.
- d. Reduce active working surfaces (areas) to a minimum and stabilize inactive surfaces (areas) with vegetation, mulch or other erosion control materials.
- 3. It is suggested that representatives of the M&R Branch and Natural Resources Branch conduct joint periodic inspections of the landfill operation utilizing state inspection format.
- 4. It is recommended that as soon as sediment basin/drainage outlet is provided at north west end of the landfill the tank trail through landfill be realigned, straightened and routed along the location where putrecible and non-putrecible waste cells join (See Note 1). Construction debris should be used as fill to bring road bed up to existing elevation of top of landfill and normal ground.

Note 1: The above requirements were developed based on information contained in North Carolina Division of Health Services Permit #67-03 issued on 7/20/82 and related operation plans prepared by McDowell-Jones, PA, Elizabeth City, North Carolina.

*3








DIVISION OF HEALTH SERVICES P.O. Box 2091 Raleigh, N.C. 27602-2091

CERTIFIED COPY OF SOLID WASTE PERMIT

I do hereby certify that the attached PERMIT is an exact and true copy of Permit No. 67-63.

O. W. Strickland, Head
Solid & Hazardous Waste Management Bran
Environmental Health Section

4 Jak	l ina Q	County			
		_ County			
I,	heli 2	Seller		a Notary P	iblic for said
	To Committee the			1:1 -1/4	1001
County and	State, do he	ereby certify	y that	1-10- XI42	the due
personally	appeared be	fore me this oing instrum	ent	knowreaged	the due
execution (of the forego	orny macram			el
Witne	ss my hand ar	nd official	seal, this	the 2	day of
			30 (-)		
-	le	M. M. H. J. M. S.	19 1		
- Chr			19.7-		
1. Signific	ial seal)				
1. 3 Gffi	ial seal)		\ \	2007	8.00,11
1.3 (255)	cial seal)		5	oll)	Sellers
1.3 (Fff)	cial seal)		5	oll). Notary	
1, 1, 1, 1, 1, 1, 1, 1, 1, 1, 1, 1, 1, 1	ial seal)		5)	oll). Notary	
1, 3, 6, 7, 10, 10, 10, 10, 10, 10, 10, 10, 10, 10	cial seal)		5	oll). Notary	
My octobaliss		Oule	S)		



PROCEDURES FOR INSTALLATION OF CROUND-WATER MONITORING WELLS.

The location of monitoring wells at the proposed landfill site is the most critical phase of the site development. Placement of the monitoring wells will be based on ground-water gradients established during the preliminary site investigation. The selection of monitoring well locations must be coordinated with the geologist for the Solid and Hazardous Waste Management Branch. This is to assure uniformity of installation procedures and conformance with EPA regulations.


The procedure for drilling through the unsaturated soil mantle to the water bearing formation is a standard procedure with most consulting and well drilling firms. The only precaution in this stage of the installation is minimizing the use of drilling fluid (bentonite-gel mixture), flocculants (mixtures of sodium pyrophosphate) and excessive use of lubricants. If any of these or relating products are used in the drilling process, the hole should be flushed to remove as much of the contaminants as possible.

Installation of the monitoring well and placement of the well screen is critical to assure the ground-water sample represents the uppermost layer of the water-bearing material where hydrocarbons and toxic organics may accumulate. A minimum well screen length of ten feet is required. In most cases an additional five-foot section of well screen above the ground-water level at the time of boring will be required. This is to account for a possible rise in the static ground-water level due to stabilization after boring and seasonal fluctuations.

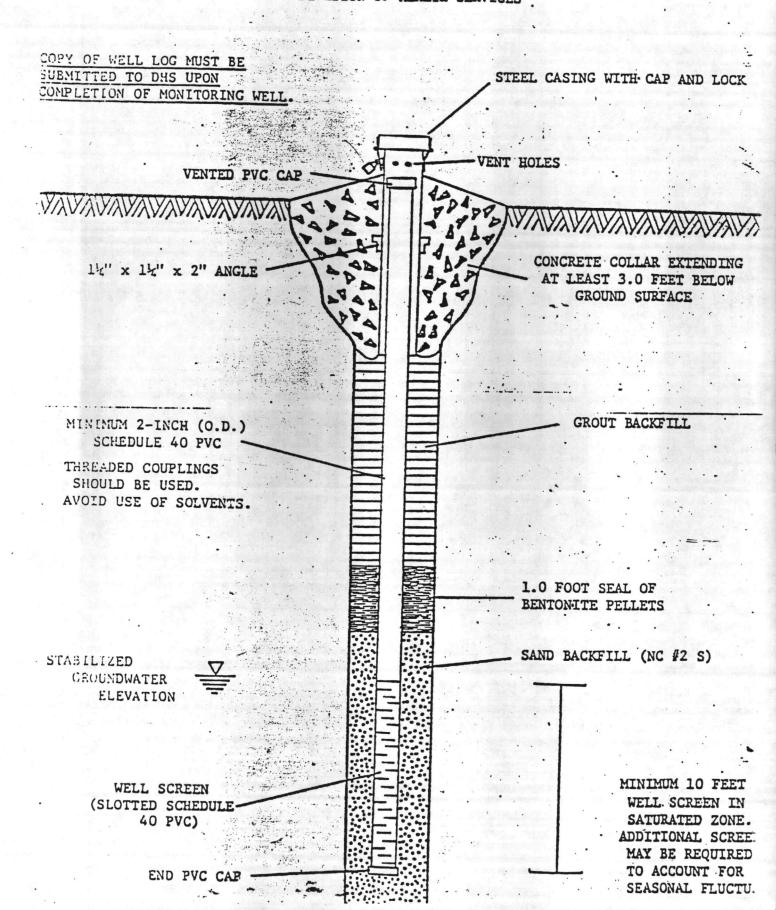
In connecting sections of PVC pipe, clamps or threaded fittings of pipe is preferred over epcxy cement as the latter may contaminate ground-water samples.


Sand, used as a pre-screening of influent ground-water, should be washed to remove all fines and prevent clogging of the well screen.

The remainder of materials used in the installation of the monitoring wells are fairly self-explanatory. Should questions arise as to the type of the Solid and Hazardous Waste Management Branch in Raleigh, N.C., at (919) 733-2178.



TYPICAL GROUNDWATER MONITORING WELL INSTALLATION SOLID & HAZARDOUS WASTE MANAGEMENT BRANCH DIVISION OF HEALTH SERVICES





Ronald H. Levine, M.D., M.P.H.
STATE HEALTH DIRECTOR



DIVISION OF HEALTH SERVICES P.O. Box 2091 Raleigh, N.C. 27602-2091

CERTIFICATION OF RECORDATION OF SOLID WASTE PERMIT

The Certified Copy of Permit #_		was recorded		
on Page	, Book	; on this		
da	y of	, 1	9	
			<u> </u>	
	Regist	er of Deeds		

----- (seal)

To Landfill Owner/Operator:

In order for this permit to be valid it must be recorded as specified in the Permit. This certification of recordation must be received by the Solid & Hazardous Waste Management Branch, Division of Health Services, P.O. Box 2091, Raleigh, NC 27602, prior to receiving solid waste at the disposal site.

