80 74M

DEPARTMENT OF THE NAVY

Memorandum

4280 MAIN

DATE: 2 0 JUL 1987

FROM: Base Maintenance Officer, Marine Corps Base, Camp Lejeune

TO: Public Works Officer, Marine Corps Base, Camp Lejeune

SUBJ: GRASS CUTTING AND RELATED MAINTENANCE, BASEWIDE, CONTRACT #N62470-87-9231

Ref: (a) Meeting between G. Johnson, (FSCM), PWO, and Greg Shoemaker, BMaint on 9 Jul 87

Encl: (1) Work Order #4, Additional Grass Cutting Requirements for Parcels 62 and 57A (Indefinite Quantity Portion) Level IV

- (2) Change Order #5, Request for Additional Grass Cutting Requirements for Parcels 53A, 55, 14 and 34 for Level I & II Cutting
- Per the reference, it is requested that enclosures (1) and (2), be added to the subject contract.
- 2. M1 Funds will be provided.

3. Point of contact is Greg Shoemaker, Contracts Manager, x5794.

rection

Copy to:

MCAS, NR, S-4 (Attn: Capt Smith)

CLIVE STA

Tabr Ur e

Base Maintename Officer, Marine Corps Base, Camp Lejeune
Poblic Works Officer, Marine Corps Base, Camp Lejeune

GRASS CUTTING AND RELATED MAINTENANCE, BASEWIDE, CONTRACT # N62470-487-9231

- of (1) Meeting between G. Johnson, (FSCM), PWO, and Greg Shoemaker, BMaint on 9 Jul 87
- Loss (1) Work Order #4, Additional Grass Cutting Requirements
 for Parcels 62 and 57A (Indefinite Quantity Portion)
 - (2) Change Order #5, Request for Additional Grass Cutting Requirements for Parcels 53A, 55, 14 and 34 for Level I & II Cutting
- Fer the reference, it is requested that enclosures (1) and (2), be added to the subject contract.
 - 2 Mt Funds will be provided.
- Point of contact is Greg Shoemaker, Contracts Manager, x5794.

c. o. POWELL By direction

Copy to:

MCAS, NR., S-4 (Attn: Capt Smith)

WORK ORDER #4 INDEFINITE QUANTITY

GENERAL MOWING 0002AP

LEVEL III CUTTING

LEVEL IV CUTTING

1. Parcel #62 63 acres \times 25.00 = \$1.575.00 Additional Remaining 3 cuts \times 1.575.00 = TOTAL \$4.725.00

TOTAL INDEFINITE QUANTITY \$9,450.00

*SEE ATTACHED SKETCH FOR LOCATIONS

WORM ORDER #4. INDEFINITE QUANTITY

GENERAL MOWING COORE

LEVEL III CUTTING

Percel 57A 22 agres x 25.00 = 5675.00 Additional Remaining 2 2 575.00 = 707AL 54.725.00

LEVEL TV CUTTING

1. Paicel #62 63 acras x 29.00 = 61.575.00 Additional Remaining 3 cuts x 4.575.00 TOTAL \$41725.00

TOTAL INDEFINITE QUANTITY 69,850,00 /

*SEE ATTACHED SKETCH FOR LOGATIONS

CHANGE ORDER #5 ADDITIONAL REQUIREMENTS

- 1. LEVEL I cutting for Parcel #14 around BOQ AS-705
 1.75 acres hand cutting mowing
 75 obstacles
 1.025 LF trimming
- 2. LEVEL II cutting for Parcel #34 7.32 acres mowing
- LEVEL III cutting for Parcels 55 (4.38 acres) and 53A (2.04 acres)

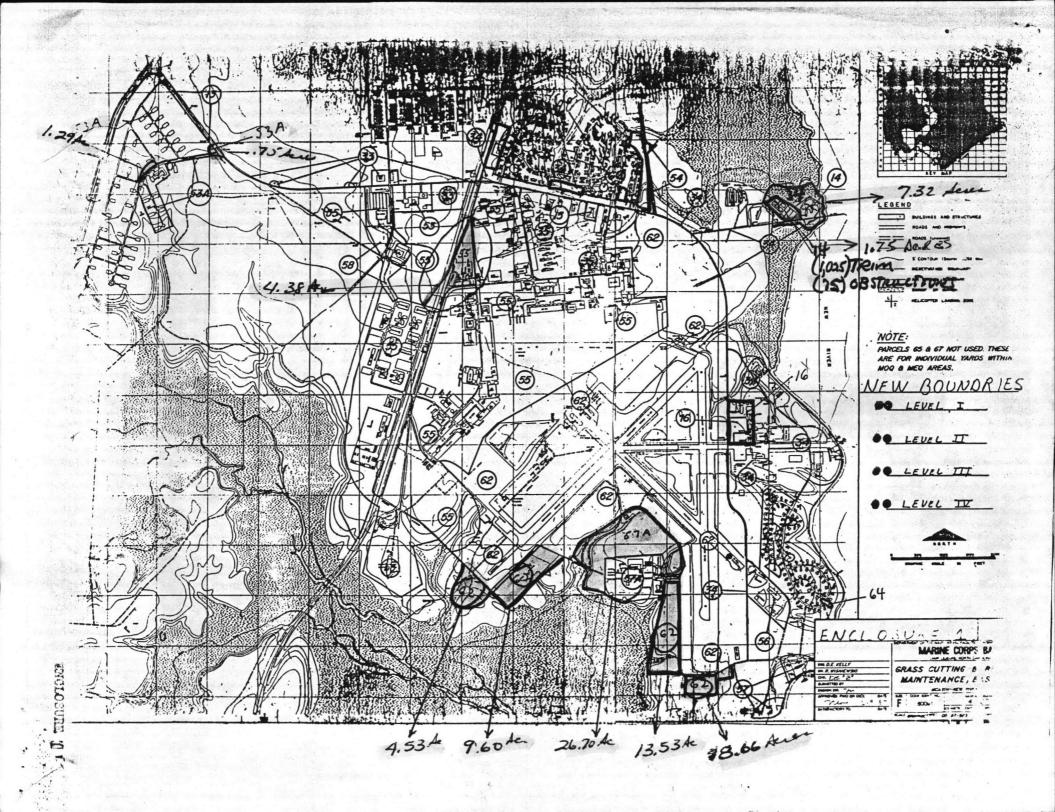
*SEE ATTACHED SKETCH FOR LOCATIONS


CHANGE ORDER #5 ADDITIONAL REQUIREMENTS

All the Art I have


- LEVEL I cutting for Parcel #14 around BOQ AS-705 1.75 acres hand cutting mowing 75 obstacles 1.025 LF trimping
 - 2. LEVEL II cutting for Parcel #34
 7.32 acres moving
- 3. LEVEL III outting for Parcels 55 (4.36 agres) and 53A (2.04 acres)

*BEE ATTACHED BKEIGH CUR GOCATIONS






The state of the s	100 100	Mowing	Trim	Fence Trin
Beach ARea: 1	Parcel 46 (Level III)	3.2 Acres		
Riflo Dange :				4
Riflo Dange : Parcel 9 (Level I)		1.6 Acres	1072 LF	O L
Parcel (Level #1)		5.5 Acres	1458LF	\$ 200LF
AIR STATION Parcel 14 (Level) #)		1.75 Aines	1025 LF	-
Parcel 34 (level I)	Declirt	1.75 Acres	1025 LF	-
(1600 2)	Add	7.3 Acres	285LF	11545
Parcel 53A		2 Acaes	300LF	_
Paral 55 (F	war rakm)	44 Acres ≈	200LF	2 2000 LF
		OR Just Say 3-5		
		그 그 그 그리는 이번에 되면 되었습니다. 그렇게 되었습니다. 그렇게	Acres M	




PARCEL NO. PRESENT ACRUMOS

14


PARCEL	SIZE	MAINT	TRIMMING	NUMBER OF
NUMBER	ACRE	LEVEL	L.F.	OBSTRUCTIONS
IAA	1.75	工	1,025	75
9 A	1.55	T	1,072	680




PARCEL	SIZE	MAINT	DESCRIPTION
NUMBER	ACRE	LEUKL	
34A	7-32	T	SEE SKRTCH # 1
29 A	6.45	I	
29 B	5.08	正	
35 A	5.51	正	
34 B	3.27	IL	

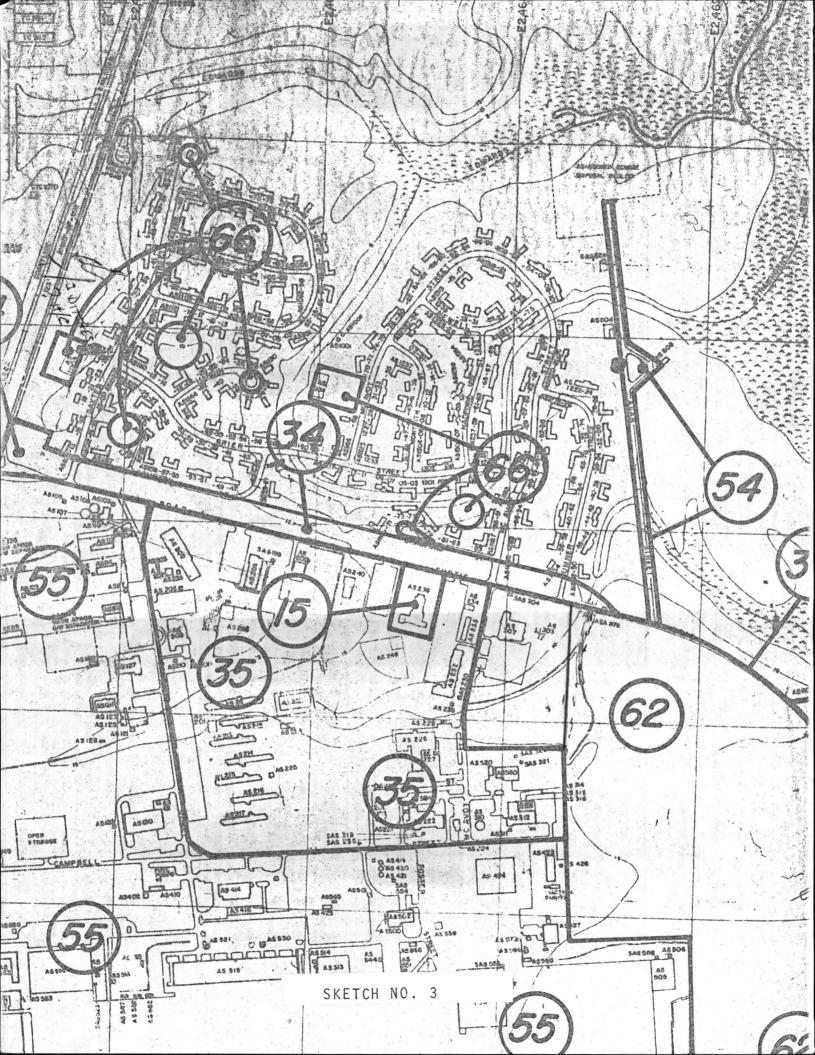



PARCEL	SIZE	MAINT	
NUMBER	ACRE	LEUKL	DESCRIPTION
53B	2.04	TIL.	
46 A	3-17	TIL	

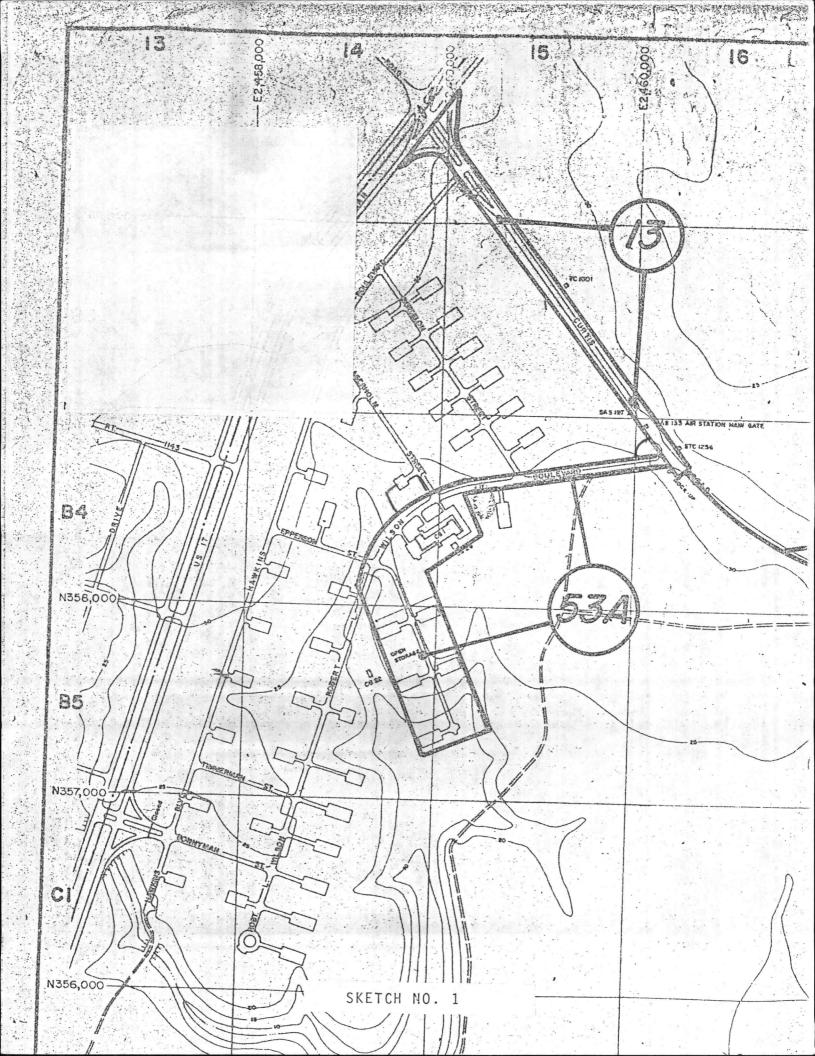





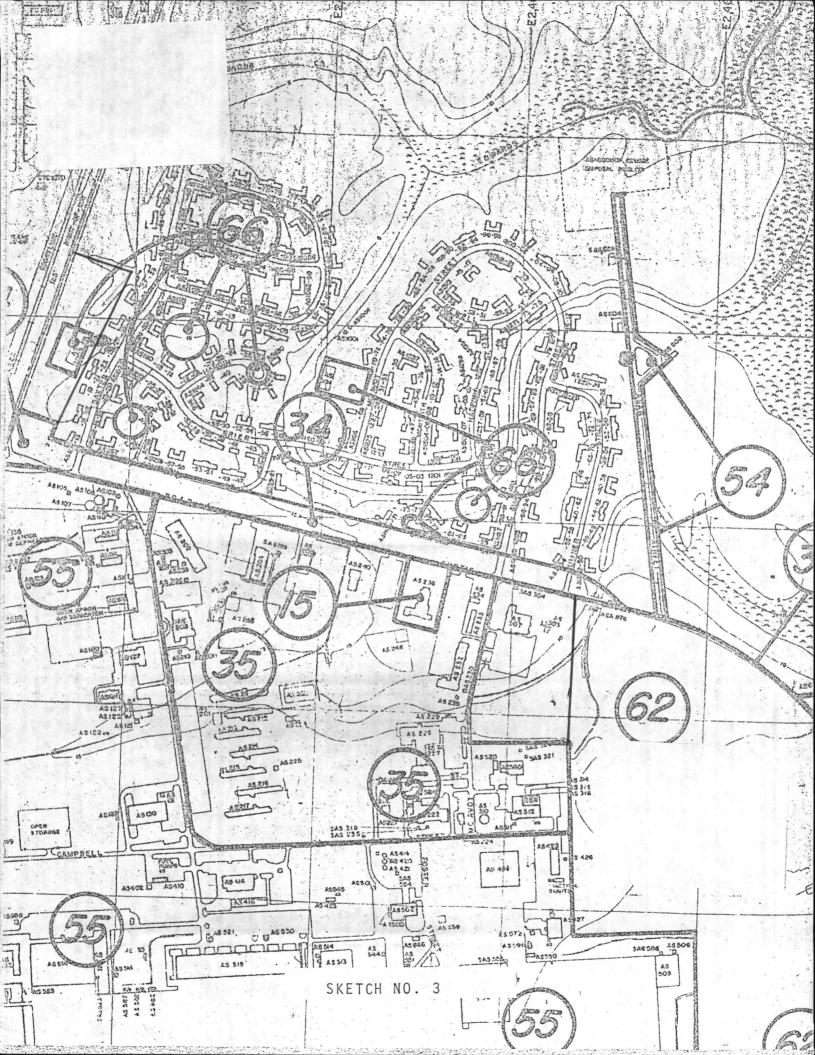





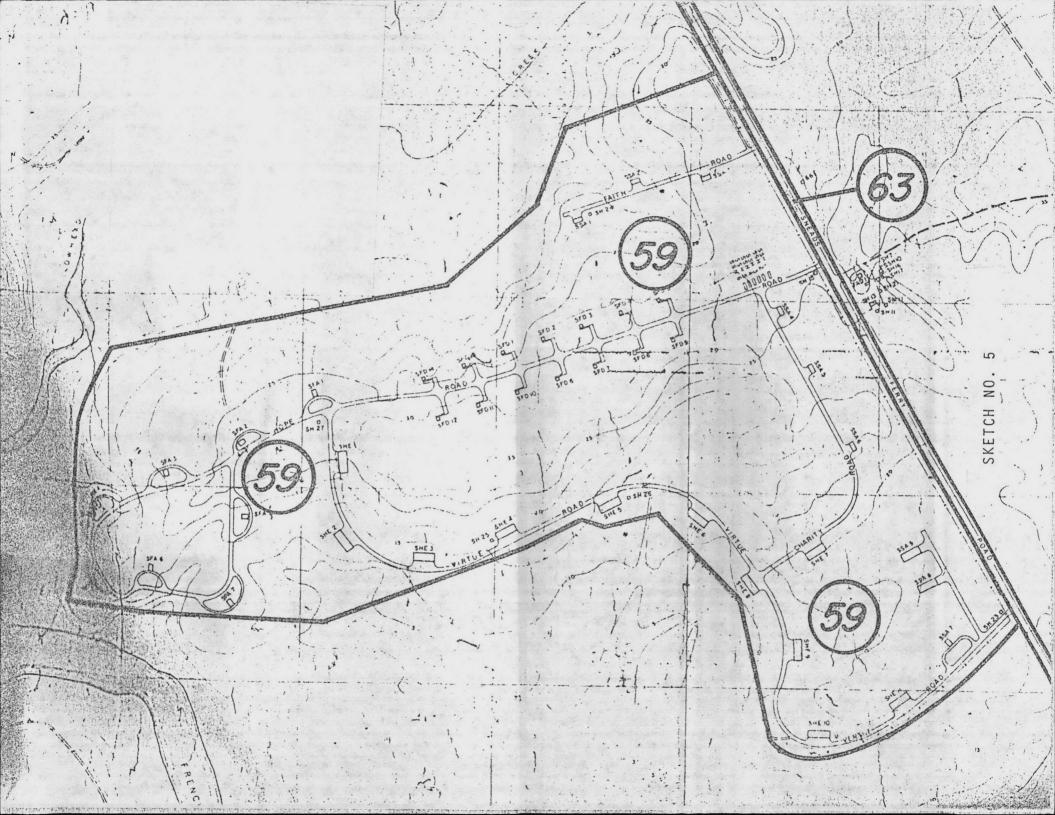




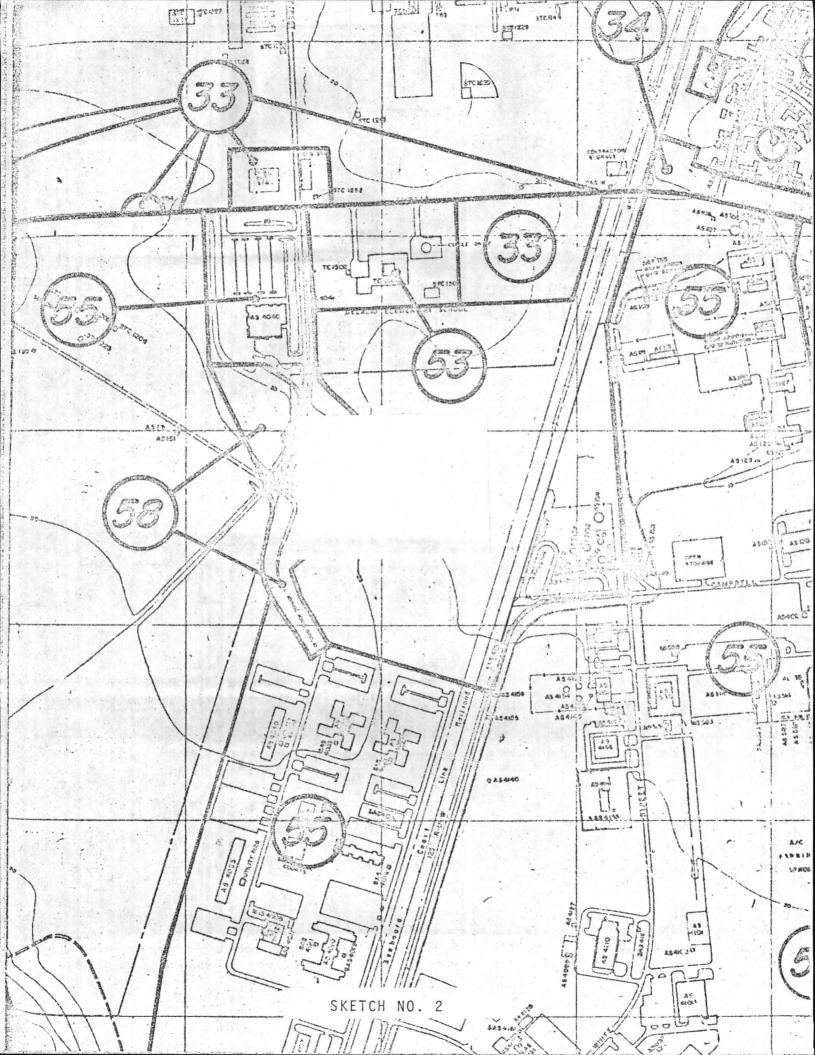





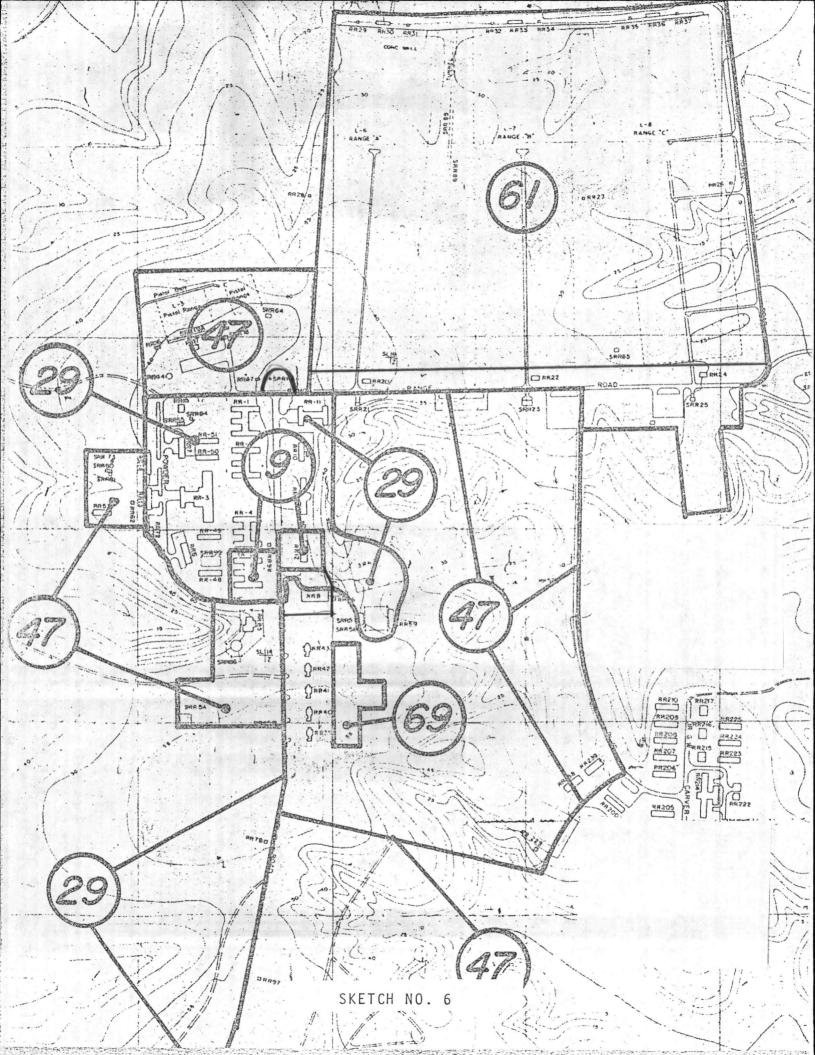

















UNITED STATES MARINE CORPS BASE MAINTENANCE DIVISION MARINE CORPS BASE CAMP LEJEUNE, NORTH CAROLINA 28542-5000

ESC inversed.

IN REPLY REFER TO:

4280 MAIN

2 3 JUN 1987

FIRST ENDORSEMENT on CO MCAS 1tr 11000 S-4 of 16 Jun 87

From: Base Maintenance Officer, Base Maintenance Division,

Marine Corps Base, Camp Lejeune

To: Public Works Officer, Marine Corps Base, Camp Lejeune

Subj: CONTRACT N62470-87-B-9231 (GRASS CUTTING)

1. Readdressed and forwarded.

2. The Maintenance Division has no objections to the requested changes, except for paragraphs 1.h and 1.i. These paragraphs identify parcels within the Family Housing areas. Accordingly, by copy of this endorsement, the Commanding Officer, Marine Corps Air Station, New River, is requested to coordinate these changes with the Director, Family Housing Division.

3. If there will be any appreciable delay in modifying the existing contract, please notify the Base Maintenance Division so that a solution can be worked out with personnel at the Air Station to perform this work.

M. G. LILLEY

Copy to: AC/S, Fac CO, MCAS Dir, FamHsg en y a samula amilia arrang om my ADER OF PROBABILITY OF STATES

1.504 .3 33

TATES WASH

UNITED STATES MARINE CORPS

MARINE CORPS AIR STATION NEW RIVER, JACKSONVILLE NORTH CAROLINA 28545-5001

IN REPLY REFER TO: 11000 S-4 JUN 1 6 1987

From: Commanding Officer, Marine Corps Air Station, New River

To: Commanding General, Marine Corps Base, Camp Lejeune (Attn: Base

Maintenance Office)

Subj: CONTRACT N62470-87-B-9231 (GRASS CUTTING)

Encl: (1) Map of MCAS, New River (Grass Cutting)

- 1. It is requested that the following modifications be made to the subject contract:
- a. Parcel 16 should be made rectangular in shape as depicted in enclosure (1). Page J-7 of the contract states that Parcel 16 includes AS-820, 822 and 843. However, the map only includes AS-820.
- b. Parcel 14 should include the main BOQ building and surrounding area as shown in enclosure (1). At the present time, the BOQ is included with Parcel 34. Our VIP Quarters are located in this building.
- c. Parcel 34 should be expanded to include grass areas not shown on the contract map. See enclosure (1) for the additional area.
- d. The Fuel Farm and surrounding area should be included in Parcel 55. See enclosure (1).
- e. Parcel 53 should be expanded to include all grass areas on both sides of Wilson Street. See enclosure (1).
- f. Parcel 57A should be expanded so that grass is cut to treeline. See enclosure (1).
- g. Parcel 62 should be expanded to include both sides of Perimeter Road. See enclosure (1) for specific grass areas requiring inclusion.
- h. Parcel 66 should be expanded to include all common grass areas noted in enclosure (1). These areas must be kept moved to prevent snakes and other pests from being attracted to the Family Housing area.
 - i. Parcel 64 should include the vacant areas depicted on enclosure (1).
- j. A new Level III Parcel should be made to include the Rapid Refuel area and the grass within 15 feet of hard-stand areas and around the runway/taxiway lights. This area must be kept moved/trimmed for safety reasons well in excess of the number of times the remaining Parcel 62 requires cutting. The use of herbicide around taxiway lights is encouraged to prevent damage during trimming operations.

Trigo, twitten date of the series

000010 A-a UUR 1 1 NOO

> > THE CONT. ACT A 620 70-87-8-9231 (CRASS CUIT ME)

Recky (1) has of the Mar Parer (Crass Cubring)

15. It is requested what the following rediffications he made to the subject contract:

a. Parc' 'fo should' is madel retrangular in shape as depicted in enclosura (1). Felc is of the contract states that Percent includes AS-870, 822 and 843. Rewever, the ren __ly_lncludes AS-820.

b. Tarcel 14 show define and noting 100 haifeding and surrounding sich as shown in analogues (1). At the present tire, the 500 is included with Parcel 34. Our VIP Cuarters are located in this building.

e. Parcel 34 should be expanded to include grass great not shown on the fourtrart map. See e closure (1) for the additional area.

d. The Fuel Farm and retrouncing area should be included in Parcel 35.
Ser enclosure (1).

The Parcel 53 should be exhanded to include all grans areas on both sides of Wilson Street. See enclosure (1).

f. Larcel 57A should be appended so that grass is cur to true inc. See enciosure (1).

F. Parcel '2 should be exhauded to include both a 'es of Perimeter Road.' ee enclosure (1) for apening gives areas requiring inclusion.

a. Parcel 66 should be expanded to include all common grees areas noted in anciesure (1). These areas must be kept proved to prevent snakes and other pests from being attacked to the Pantly Housing attack.

1. Local 64 should include the vacant areas dericted on enclosure (1).

if A rew Livel III Parer! should be made to include the Ropid Refuel area and the grass within 15 root, or bor-stand areas and around the runway/taxiway dishts. This area must be lept nowed! itmed for salar reasons well in excess of the number of three the remaining Parcel of requires curring. The use of herbicide around laying lights is encouraged to prevent damage during transing operations.

Subj: CONTRACT N62470-87-B-9231 (GRASS CUTTING)

- 2. It is requested that Parcel 15 (Station Chapel) be cut on Thursdays or Fridays in order to present a neat appearance for weekend services.
- 3. If there will be an appreciable delay in including the areas specified above into the contract or on-call as special cuts, it is requested that Base maintenance provide these services.
- 3. Point of contact is Capt. E. J. Smith, extension 6506 or 6518.

W. L. DRYER By direction

Subj: CONTINUT NG2470-37-0-9231 (CRASS CONTINUT)

- 2. It is requested that Parcel is (Station Chapel) be cut on Thursdays of Fridays in order to present a mest appearance for weekend services.
- i. If there will be an appropriate delay in including the areas specified above into the contract or operall as special cuts, it is requested that hase maintenance provide these services.
 - 3. Point of contact is Cape. E. J. Smith, extension 6506 or 6518.

W. L. HRYEK By direction

Memorandum

4280 MAIN

DATE: 8 JUN 1987

FROM: Base Maintenance Officer, Marine Corps Base, Camp Lejeune

TO: Public Works Officer, Marine Corps Base, Camp Lejeune

SUBJ: GROUNDS MAINTENANCE CONTRACT, BASEWIDE, CONTRACT N62470-87-9231

Ref: (a) Meeting between G. Johnson, PWO and Greg Shoemaker, BMaint on 2 Jun 87

Encl: (1) Additional Grass Cutting Requirements for the Rifle Range Areas

 Per the reference, it is requested that the additional requirements outlined in the enclosure be added to the subject contract by change order.

 Point of contact is Greg Shoemaker, Contracts Manager, x5794.

> T. D. JEWELL By direction

tal Minting between a shipper, PWO and Gred Shipmaker
Beaunt on 2 Jul 67

Dance G.T.

ADDITIONAL GRASS CUTTING REQUIREMENTS RIFLE RANGE AREA

- A. Range A, B and C (Level II Cutting) Include the area from the 600 yard line to the Range Road. 5.45 acres, 950 LF hand cutting.
- B. Flag Pole Area (Level I Cutting) .32 acres, with 23 obstructions.
- C. Range C Include the 1,000 yard range (Level II Cutting) in front of "C" Range.

5.08 Hand cut

D. RR-8 (Level I Cutting) - Include area around RR-8. 1.23 acres with 45 obstructions.

NOTE: Joint inspection and measuring was performed by QAE Larry Ellison, PWO and P&E George Turner, BMaint.

JR.

PARCEL 9 ADDITIONAT

PARCEL 9 ADDITIONAT

RIFLE RANGE.

771 LF SIDEWALK TRIMM.

771 LF BUILDING TRIM.

301 LF BUILDING

LARRY

LARRY

ADDITIONAL SEASE CUTITMS REQUIREMENTS RIPLE RANGE AREA

- A RANJE A. B and C. (Level TI Cutting) Include the area from the congenies to the Range Road B is acres, 900 LF hand cutting.
 - E Flag Pole Area Wievel I Cutting) .32. acres, with Party obstructions.
- 2. Bange G Include the 1,000 yard range (Level II Cutting) in

5.06 Hand cut

D. FR-E (Level) I cutting) - Implude area around RR B 1 25 1 25 2 acres with 45 opatructions.

NOIE. Utint inspection and measuring was performed by GAE Laffy Ellison, PWO and P&E George Turner, BMaint

ADDITIONAL GRASS CUTTING REQUIREMENTS RIFLE RANGE AREA

- A. Range A. B and C (Level II Cutting) Include the area from the 600 yard line to the Range Road. 5.45 acres, 950 LF hand cutting.
- B. Flag Pole Area (Level I Cutting) .32 acres, with 23 obstructions.
- C. Range C Include the 1,000 yard range (Level II Cutting) in front of "C" Range.

5.08 Hand cut

D. RR-8 (Level I Cutting) - Include area around RR-8. 1.23 acres with 45 obstructions.

NOTE: Joint inspection and measuring was performed by QAE Larry Ellison, PWO and P&E George Turner, BMaint.

ADDITIONAL GRASS CUTIZNO REQUIRENCE RIFLE RANGE AREA

- A. RANGE A. B. and C. (Level TI Cutting) Include the ards from the RANGE Road 3 45 and Cutting
 - 5 <u>Flag Pole Area Klevel I Outkings .32 acres, with Fig.</u>
- C. Hange G include the 1,000 yard range (Level It Outling) if

5.06 Hand cut

D. <u>CATE</u> (Level) I cutting: - Include area around RA: 8 1 23 0 acres with 45 opatructions.

NOTE: Ucint inapedtion and measuring was performed by CAE Laffy elitison, FWO and P&E George Turner, SMaint

DEPARTMENT OF THE NAVY

Memorandum

4280 MAIN

DATE: 12 AUG 1987

FROM: Base Maintenance Officer, Marine Corps Base, Camp Lejeune

TO: Public Works Officer, Marine Corps Base, Camp Lejeune

SUBJ: CONTRACT #N62470-87-9231, GROUNDS MAINTENANCE SERVICE CONTRACT

Ref: (a) PHONCON between G. Johnson (FSCM) PWO and Greg Shoemaker, BMaint on 7 Aug 87

Encl: (1) Change Order Request #6 Additional Grass Cutting MCAS, New River, for Parcels 34 and 35

- 1. Per the reference, it is requested the enclosure be added to the subject contract by change order.
- M1 Funds will be provided.
- Point of contact is Greg Shoemaker, Contracts Manager, X5794.

T. D. JEWELL By direction

Copy to: MCAS, NR S-4 (Attn: Capt Smith) WALW

Base Maintenance Officer, Marine Corps Base, Camp Lejeune

Public Works Officer, Marine Corps Base, Camp Lejeune

CONTRACT #N62470-87-9231, GROUNDS MAINTENANCE SERVICE CONTRACT

- Ref: (a) PHONCON between G. Johnson (FSCM) PWG and Greg Shoemaker, BMaint on 7 Aug 87
- Encl: (1) Change Order Request #6 Additional Grass Cutting MCAS, New River, for Parcels 34 and 35
 - Per the reference, it is requested the enclosure be added to the subject contract by change order.
 - 2. Mi Funds will be provided.
- Point of contact is Greg Shoemaker, Contracts Manager, x5794.

T. D. JEWELL By direction

> Copy to: MCAS,NR S-4 (Attn: Capt Smith)

LINEAR FEET OF TRIMMING 448'
Number of OBSTRUCTION, TREES, whility Poles etc. 70EACH.
Number of Shrubbers 24 EACH.

TO FAL ACRES OF GRASS TO BE CUT, (INCLEASE LEVEL OF MAINT), 5. SIACRES BY NEW BOUNDARY.

PARKING LOT DRAWHGE DITCH BOWDARY OF PRESENT 3

= = RUNNING TRACK

LONELY PINE

NOT TO SCALE


Glad

435 178 41 AUG 176 41 WIDK LARGE DRAINAGE DITCH DREEP WIDE GARDEN PLot JONE ST. 518 ROAD BAXTENE STREET UNFAVED HEDGE ROW 144' 1.07 nes GRIER ST 1101 325 curtis ROAD

75 34. MM

TOTAL ACREAGE
3.27

Not regle



Pte

7/30

2. REQUEST NO.

WORK REQUEST (MAINTENANCE MANAGEMENT)
NAVFAC 9-11014/20 REV. 2-68) S/N 0105-LF-002-7510
Supersedes NAVDOCKS 2351

1. FROM

PECETYED

PERATIONS DIVISION

BASE MAINTENANCE

MOSE


(AOO1 (9) (PW Department see Instructions in NAVFAC MO-221)

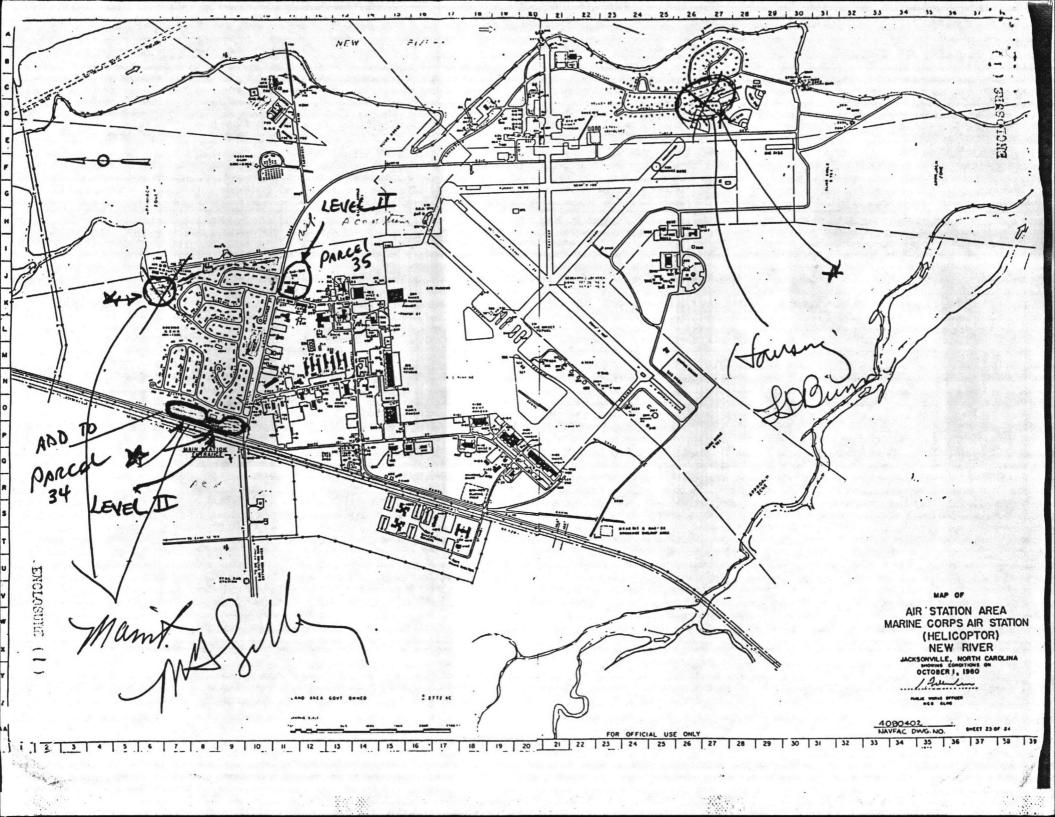
Shoemaker

Requestor See Thatructions on Reverse Side

PART I-REQUEST (Filled out by Requestor)

d. Equipment	CO, MCAS, NE	EW RIVER (S-	.4)		2183-87
SOURCE FOR THE STANDE Sour		(5.0)			
COST ESTIMATE S-1/ASS31	CG, MCB, CLI	IC (BMO) AT	TN: GREG SHOEMAKE	R)	
RATE IL—COST ESTIMATE 1. SMITCH ANTIAGED PART II—COST ESTIMATE 1. SMITCH IS SMITCH IN THE SMITCH					
Capt. E. J. Smith, FacOpsO, Ext. 6506 DESCRIPTION OF WORK AND ASTINCATION (Including location, Open, size, quantity, etc.) It is requested that the areas outlined in Enclosure (1) be cut as indefinite quantity protions of Contract No. N62470-87-B-9231. E. J. SMITH FART II—COST ESTIMATE [Filled out by Mointenance Control Division if estimate requested] 1. TO. 12. COST ESTIMATE 14. METCH/PLAN ATTACRED 15. DAMECTIAL 16. METCH/PLAN ATTACRED 17. DATE 18. DOVERhead 19. DAPPROVED. 19. DAPPROVED. 19. DAPPROVED. 10. MATCHARDE TSTRICAT AND PART III—ACTION (Filled out by Requestor) 19. AND PART III—ACTION (Filled out by Requestor) 19. AND PART III—ACTION (Filled out by Requestor) 19. ANTHORIZATION TO PROCEED IS ATLACRED [And Rev July Plants are issocket) 19. ANTHORIZATION TO PROCEED IS ATLACRED [Check one if other than PIW funds are issocket) 19. ANTHORIZATION TO PROCEED IS ATLACRED [Check one if other than PIW funds are issocket) 19. ANTHORIZATION [Filled out by Requestor) 19. ANTHORIZATION [Filled out by Workers [Index Street] [Index Stree		MATE	A PERFORMANCE OF WORK		
Capt. E. J. Smith, FacOpsO, Ext. 6506 RECORTION OF WORK AND ASTRICATION (Including location, type, size, quantity, etc.) It is requested that the areas outlined in Enclosure (1) be cut as indefinite quantity protions of Contract No. N62470-87-B-9231. E. J. SMITH PART II—COST ESTIMATE (Filled out by Maintenance Control Division if estimate requested) 1. TO. 13. COST ESTIMATE [Filled out by Maintenance Control Division if estimate requested) 1. Labor 13. Labor 14. METCH/PAN ATTACHED APPROVED. APPROVED. APPROVED. MASE ON PRESENT WORKLOAD, THIS DOE CAN BE PROCESSING AND PART III—ACTION (Filled out by Requestor) E. TO. PART III—ACTION (Filled out by Requestor) PART IIII—ACTION (Filled out by Requestor) PART IIII—ACTION (Filled out	. FOR PORTHER INFORMATION CALL	G 11 (A	G024		7. SKETCH/PLAN ATTACHED
This requested that the areas outlined in Enclosure (1) be cut as indefinite quantity protions of Contract No. N62470-87-B-9231. Finds Charles	C D T C				Edward Class
It is requested that the areas outlined in Enclosure (1) be cut as indefinite quantity protions of Contract No. N62470-87-B-9231. PART Contingency					Ω(1E3 □NO
FINDS CHARCEABLE PLOST ESTIMATE [Filled out by Mointenance Control Division if estimate requested] 1. TO. 13. COST ESTIMATE [Filled out by Mointenance Control Division if estimate requested] 1. TO. 13. COST ESTIMATE 14. SKETCH/PLAN ATTACHED 15. 16. Material 17. DATE 18. Coverhead 19. APPROVED. 19. Material 19. Overhead 19. APPROVED. 19. Material 19. Overhead 19. APPROVED. 1					
E. J. SMITH PART II—COST ESTIMATE [Filled out by Mointenance Control Division if estimate requested] 1. TO: 13. COST ESTIMATE [Filled out by Mointenance Control Division if estimate requested] 1. TO: 13. COST ESTIMATE 14. SKETCH/PAN ATTACHED 15. APPROVED. PROGRAMMING TO START IN APPROVED. MASED ON PESSINT WORKLOAD, THIS JOB CAN BE PROGRAMMING TO START IN APPROVED. MASED ON PESSINT WORKLOAD, THIS JOB CAN BE PROGRAMMING TO START IN AND RINE B. Courtingency 8. Contingency 8					
F. FURIOS CHARGEABLE F. J. SMITH	It is request	ed that th	e areas outlined in	Enclosure (1) be cut as
PART III—COST ESTIMATE (Filled out by Mointenance Control Division if estimate requested) 1. IO. 13. COST ESTIMATE (Filled out by Mointenance Control Division if estimate requested) 1. IO. 13. COST ESTIMATE 14. SKETCH/PARN ATTACHED 15. APPROVED. APPROVED. PROGRAMMING TO START IN APPROVED. APPROVED. ARE MADE ANALABLE. AND FINE ALTHORIZED BY 2STR-OF AND FINE AND FINE AND FINE B. COntingency \$ 16. SIGNATURE 17. DATE 18. IO. PART III—ACTION (Filled out by Requestor) 18. IO. PART III—ACTION (Filled out by Requestor) 19. ALTHORIZATION TO PROCEED IS ATTACHED (Cherk one if other blan PW funds are insolved) 10. WORK RECUESTED MADE MADE SEED. WILL REPRESONED WILL REPRESONE					
PART III—COST ESTIMATE (Filled out by Maintenance Control Division if estimate requested) 1. TO: 13. COST ESTIMATE 14. SKETCH/PLAN ATTACHED 15. A Material A PPROVED. PROGRAMMING TO START IN A PPROVED. BASED ON PRESENT WORKLOAD, THIS JOB CAN BE PROGRAMMED TO START IN LEquipment Rental/Usage A UTHORIZED BY 25TH-OF ARE MADE AVAILABLE. Contingency A UTHORIZED BY 25TH-OF ARE MADE AVAILABLE. PART III—ACTION (Filled out by Requestor) 8. TO: PART III—ACTION (Filled out by Requestor) 10. WORK REQUESTED AND HAS BEEN WILL BE PERFORMED BY OTHERS WILL BE PERFORMED BY OTHERS WILL BE PERFORMED BY OTHERS WILL BE PERFORMED					
PART III—COST ESTIMATE (Filled out by Maintenance Control Division if estimate requested) 1. TO: 13. COST ESTIMATE 14. SKETCH/PLAN ATTACHED 15. A Material A PPROVED. PROGRAMMING TO START IN A PPROVED. BASED ON PRESENT WORKLOAD, THIS JOB CAN BE PROGRAMMED TO START IN LEquipment Rental/Usage A UTHORIZED BY 25TH-OF ARE MADE AVAILABLE. Contingency A UTHORIZED BY 25TH-OF ARE MADE AVAILABLE. PART III—ACTION (Filled out by Requestor) 8. TO: PART III—ACTION (Filled out by Requestor) 10. WORK REQUESTED AND HAS BEEN WILL BE PERFORMED BY OTHERS WILL BE PERFORMED BY OTHERS WILL BE PERFORMED BY OTHERS WILL BE PERFORMED					
PART III—COST ESTIMATE (Filled out by Maintenance Control Division if estimate requested) 1. TO: 12. ESTIMATE NO. 13. COST ESTIMATE 14. SKETCH/PAN ATTACHED YES NO 15. APPROVED. PROGRAMMING TO START IN APPROVED. BASED ON PRESENT WORKLOAD, THIS JOB CAN BE PROGRAMMED TO START IN AUTHORIZED BY 25TH-OF ARE MADE AVAILABLE 2. Contingency \$ DISAPPROVED. (See Reverse Side) 17. DATE PART III—ACTION (Filled out by Requestor) 8. TO: PART III—ACTION (Filled out by Requestor) 10. WORK REQUESTED NAVCOMPT 140 OTHERS				1	프라마를 마당하다 그 그 등
PART III—COST ESTIMATE			5/	11-5	
PART III—COST ESTIMATE (Filled out by Mointenance Control Division if estimate requested) 11. TO: 12. ESTIMATE NO. 13. COST ESTIMATE 14. SKETCH/PLAN ATTACHED YES NO 15. APPROVED. PROGRAMMING TO START IN APPROVED. BASED ON PRESENT WORKLOAD, THIS JOB CAN BE PROGRAMMED TO START IN AUTHORIZED BY 2STHADF ARE MADE AVAILABLE. 8. COntingency \$ DISAPPROVED. (See Reverse Side) 16. SIGNATURE 17. DATE PART III—ACTION (Filled out by Requestor) 18. TO: 19. AUTHORIZATION TO PROCEED IS ATLACHED (Check one if other than PW funds are involved) NAVCOMPT 140 OTHERS WILL BE PERFORMED			/-//-		
PART III—ACTION (Filled out by Requestor) PART III—ALTHORIZATION TO PROCEED IS ATTACHED (Check one if other than PW funds are involved) PART III—ACTION (Filled out by Requestor)			E./J. S	SMITH	
PART III—COST ESTIMATE (Filled out by Mointenance Control Division if estimate requested) 11. TO: 12. ESTIMATE NO. 13. COST ESTIMATE 14. SKETCH/PLAN ATTACHED YES NO 15. APPROVED. PROGRAMMING TO START IN APPROVED. BASED ON PRESENT WORKLOAD, THIS JOB CAN BE PROGRAMMED TO START IN AUTHORIZED BY 2STHADF ARE MADE AVAILABLE. 8. COntingency \$ DISAPPROVED. (See Reverse Side) 16. SIGNATURE 17. DATE PART III—ACTION (Filled out by Requestor) 18. TO: 19. AUTHORIZATION TO PROCEED IS ATLACHED (Check one if other than PW funds are involved) NAVCOMPT 140 OTHERS WILL BE PERFORMED					
PART III—COST ESTIMATE (Filled out by Mointenance Control Division if estimate requested) 11. TO. 12. ESTIMATE NO. 13. COST ESTIMATE 14. SKETCH/PLAN ATTACHED YES NO 15. APPROVED. PROGRAMMING TO START IN		_ 1			
PART III—COST ESTIMATE		UV			
PART III—COST ESTIMATE		411	10 大型 化二甲基甲基甲基甲基甲基甲基甲基甲基甲基甲基甲基甲基甲基甲基甲基甲基甲基甲基甲基		
PART III—COST ESTIMATE					
PART III—COST ESTIMATE		10			
PART III—COST ESTIMATE			. 0	man 12 1	
PART III—COST ESTIMATE			11	West willes	
PART III—COST ESTIMATE (Filled out by Maintenance Control Division if estimate requested) 12. ESTIMATE NO. 12. ESTIMATE NO. 13. COST ESTIMATE NO. 14. SKETCH/PLAN ATTACHED	9. FUNDS CHARGEABLE		/o. s	IGNATURE Requesting Official	
PART III—COST ESTIMATE (Filled out by Maintenance Control Division if estimate requested) 11. TO: 12. COST ESTIMATE 14. SKETCH/PLAN ATTACHED YES			M	. G. BRILEY By	direction
13. COST ESTIMATE 14. SKETCH/PLAN ATTACHED 12. ESTIMATE NO. 12. ESTIMATE NO. 13. COST ESTIMATE 14. SKETCH/PLAN ATTACHED YES NO NO NO NO NO NO NO N					
13. COST ESTIMATE 14. SKETCH/PLAN ATTACHED VES NO 15. 16. Material 17. DATE 18. TOTAL 19. AUTHORIZATION TO PROCEED IS ATTACHED (Check one if other than PW funds are involved) 19. AUTHORIZATION TO PROCEED IS ATTACHED (Check one if other than PW funds are involved) 10. SKETCH/PLAN ATTACHED VES NO 10. APPROVED. PROGRAMMING TO START IN APPROVED. BASED ON PRESENT WORKLOAD, THIS JOB CAN BE PROGRAMMED TO START IN AUTHORIZED BY 25TH-OF ARE MADE AVAILABLE. 17. DATE 17. DATE 18. TOTAL 19. AUTHORIZATION TO PROCEED IS ATTACHED (Check one if other than PW funds are involved) 19. AUTHORIZATION TO PROCEED IS ATTACHED (Check one if other than PW funds are involved) 10. WORK REQUESTED MAYCOMPT 140 OTHER 14. SKETCH/PLAN ATTACHED VES NO 15. 16. SIGNATURE 17. DATE 17. DATE 17. DATE 18. AUTHORIZATION TO PROCEED IS ATTACHED (Check one if other than PW funds are involved) 19. AUTHORIZATION TO PROCEED IS ATTACHED (Check one if other than PW funds are involved) 19. AUTHORIZATION TO PROCEED IS ATTACHED (Check one if other than PW funds are involved) 19. AUTHORIZATION TO PROCEED IS ATTACHED (Check one if other than PW funds are involved) 19. AUTHORIZATION TO PROCEED IS ATTACHED (Check one if other than PW funds are involved) 19. AUTHORIZATION TO PROCEED IS ATTACHED (Check one if other than PW funds are involved) 19. AUTHORIZATION TO PROCEED IS ATTACHED (Check one if other than PW funds are involved) 19. AUTHORIZATION TO PROCEED IS ATTACHED (Check one if other than PW funds are involved) 19. AUTHORIZATION TO PROCEED IS ATTACHED (Check one if other than PW funds are involved) 19. AUTHORIZATION TO PROCEED IS ATTACHED (Check one if other than PW funds are involved) 19. AUTHORIZATION TO PROCEED IS ATTACHED (Check one if other than PW funds are involved) 19. AUTHORIZATION TO PROCEED IS ATTACHED (Check one if other than PW funds are involved) 19. AUTHORIZATION TO PROCEED IS ATTACHED (Check one if other than PW funds are involved) 19. AUTHORIZATION TO PROCEED IS ATTACHED (Check one if other than PW fu		(Filled	d out by Maintenance Control Division if est	imate requested)	
YES NO	1. TO:			To you have a second of	12. ESTIMATE NO.
YES NO	Maria Kili - Kalanda				
B. Labor \$ 13. APPROVED. PROGRAMMING TO START IN	13. COST ES	TIMATE	14. SKETCH/PLAN ATTACHED		
B. Labor \$ 13. APPROVED. PROGRAMMING TO START IN		Acres as the	□ VES	Пио	
APPROVED. PROGRAMMING TO START IN D. Material C. Overhead and/or Surcharge \$ APPROVED. BASED ON PRESENT WORKLOAD, THIS JOB CAN BE PROGRAMMED TO START IN AUTHORIZED BY 25TH-OF ARE MADE AVAILABLE. C. Contingency \$ DISAPPROVED. (See Reverse Side) 16. SIGNATURE 17. DATE 18. TO: PART III—ACTION (Filled out by Requestor) 18. TO: 19. AUTHORIZATION TO PROCEED IS ATTACHED (Check one if other than PW funds are involved) NAVCOMPT 140 OTHER AS BEEN HAS BEEN HAS BEEN STY OTHERS WILL BE PERFORMED		H			
b. Material c. Overhead and/or Surcharge d. Equipment Rental/Usage \$ AUTHORIZED BY 25TH OF	L Labor				
APPROVED. BASED ON PRESENT WORKLOAD, THIS JOB CAN BE and/or Surcharge \$ PROGRAMMED TO START IN			APPROVED. PRO	OGRAMMING TO START IN	
and/or Surcharge \$ PROGRAMMED TO START IN	b. Material	•			
d. Equipment Rental/Usage \$ AUTHORIZED BY 25TH-OF			APPROVED. BAS	SED ON PRESENT WORKLOAD, T	HIS JOB CAN BE
Rental/Usage \$ AUTHORIZED BY 25TH-OF	and/or Surcharge	\$	PRO	OGRAMMED TO START IN	
ARE MADE AVAILABLE. e. Contingency \$ DISAPPROVED. (See Reverse Side) 16. SIGNATURE 17. DATE PART III—ACTION (Filled out by Requestor) 18. TO: 19. AUTHORIZATION TO PROCEED IS ATTACHED (Check one if other than PW funds are involved) 20. WORK REQUESTED HAS BEEN HAS BEEN WILL BE PERFORMED BY OTHERS WILL BE PERFORMED BY OTHERS	d. Equipment		(16)美国国际基础最高等等。1911		
e. Contingency \$ DISAPPROVED. (See Reverse Side) 16. SIGNATURE 17. DATE PART III—ACTION (Filled out by Requestor) 18. TO: 19. AUTHORIZATION TO PROCEED IS ATTACHED (Check one if other than PW funds are involved) NAYCOMPT 140 OTHER OTHERS WILL BE PERFORMED BY OTHERS	Rental/Usage	\$			AND FUND
f. TOTAL \$ PART III—ACTION (Filled out by Requestor) 18. TO: 19. AUTHORIZATION TO PROCEED IS ATTACHED (Check one if other than PW funds are involved) NAVCOMPT 140 OTHER 17. DATE 17. DATE 17. DATE 17. DATE 18. TO: 19. AUTHORIZATION TO PROCEED IS ATTACHED (Check one if other than PW funds are involved) NAVCOMPT 140 OTHERS OTHERS OTHERS 17. DATE				E MADE AVAILABLE.	
f. TOTAL \$ 16. SIGNATURE 17. DATE PART III—ACTION (Filled out by Requestor) 18. TO: 19. AUTHORIZATION TO PROCEED IS ATTACHED (Check one if other than PW funds are involved) NAVCOMPT 140 OTHER 17. DATE 17. DATE 17. DATE 17. DATE	e. Contingency	\$	DISAPPROVED. (See	e Reverse Side)	
PART III—ACTION (Filled out by Requestor) 18. TO: 19. AUTHORIZATION TO PROCEED IS ATTACHED (Check one if other than PW funds are involved) NAVCOMPT 140 OTHER OTHER PART III—ACTION (Filled out by Requestor) 20. WORK REQUESTED HAS BEEN CANCELLED DEFERRED BY OTHERS			16. SIGNATURE		17. DATE
19. AUTHORIZATION TO PROCEED IS ATTACHED (Check one if other than PW funds are involved) NAVCOMPT 140 OTHER 20. WORK REQUESTED HAS BEEN HAS BEEN CANCELLED DEFERRED BY OTHERS	f. TOTAL	3			
19. AUTHORIZATION TO PROCEED IS ATTACHED (Check one if other than PW funds are involved) NAVCOMPT 140 OTHER 20. WORK REQUESTED HAS BEEN HAS BEEN CANCELLED DEFERRED BY OTHERS			PART III ACTION (5:IIIad and but B	ausstar)	
19. AUTHORIZATION TO PROCEED IS ATTACHED (Check one if other than PW funds are involved) 20. WORK REQUESTED HAS BEEN HAS BEEN WILL BE PERFORMED CANCELLED DEFERRED BY OTHERS	18. TO:		FART III—ACTION (Filled out by Ke	equestory	
NAVCOMPT 140 OTHER HAS BEEN HAS BEEN WILL BE PERFORMED BY OTHERS					
NAVCOMPT 140 OTHER HAS BEEN HAS BEEN WILL BE PERFORMED BY OTHERS	AUTHORITANOLI TO TROOT	ATT. CHES. (C) 1	L. d DW 4 - J - J - J - J	Want Market	
E CARCELLO E DEFICIENCE	(C. 1847 - 1848 - 1879) - 1871 - 1871 - 1872 - 1872				HAS BEEN THE WILL BE DEDECABLED
21. SIGNATURE 22. DATE		VCOMPT 140		L CARCELED L	DEFERRED LI BY OTHERS
그리에 빠른하여 그렇지? [2012년 다시 : 10.10년 이 : 1.10년 이 : 1.10년 이 : 1.10년 시간 시간 시간 시간 시간 1.10년 시간 1.10년 시간 1.10년 시간 1.10년	ZI. SIGNATURE		22	2. DATE	







M DEPARTMENT OF THE NAVY

lemorandum

4280

2 0 JUL 1987 DATE:

Base Maintenance Officer, Marine Corps Base, Camp Lejeune

TO:

Public Works Officer, Marine Corps Base, Camp Lejeune

SUBJ:

GRASS CUTTING AND RELATED MAINTENANCE, BASEWIDE, CONTRACT N62470-87-9231

Ref:

(a) Meeting between G. Johnson, (FSCM), PWO and Greg Shoemaker, BMaint on 9 Jul 87

- Encl: (1) Work Order #3, Grass Cutting Requirements Runways/Taxiways, MCAS, NR, Parcel #62 (with Drawing)
 - 1. Per the reference, it is requested that the enclosure be accomplished on the indefinite portion of the subject contract.
 - Estimate cost is \$1,364.80. 2.

Point of contact is Greg Shoemaker, Contracts Manager, x5794.

Copy to:

MCAS, NR S-4 (Attn: Capt Smith)

1987

SKASS CUTTING AND RELATED MAINTENANCE, BASEWIDE, CONTRACT.

a) Meeting between G. Johnson, (FSOM), PWD and Greg Snoemaket, 8Maint on 9 Jul By

as work Order #3, Grass Cutting Requirements Runs ways Taxiways, MCAS, NR. Percel #62 (with Drawing)

Per the reference, it is requested that the enclosure be decomplished on the indefinite portion of the subjec

Point of contact is Greg Shoemakar, Contracts Manager,

MCASINE Sea (Attm: Capt Smith)

WORK ORDER #3

Cut the grass twice during the month of July, maintaining a maximum height of 2 1/2" to 15' wide along the runways, taxiways, rapid refueling area and the approach lights areas.

Maintenance Level II - Less than 50 areas (0002AP)

25 acres × \$25.00 = 625.00 × 2 = \$1.250.00

Trimming around lights on runways/taxiways. (Handcutting) (574 lights) 2 LF each light

1148 LF x _10 = \$114.80 TOTAL \$1,364.80

WORK ORDER #5

Qut the grass twice during the month of July, maintaining a maxraum helpht of 2 1/2" to 15" wide along the runways, taxiways, tapid refueling area and the approach lights areas.

Massitenance Level 11 - Less than 50 aceas (0002AP)

001025 LE = 5 x 00.250 = 00.250 x 38186.25

Following acound lights on runways/taxiways, (Handoutting) (574)

BERGLIE DATOT BERLE QL X HI BELL

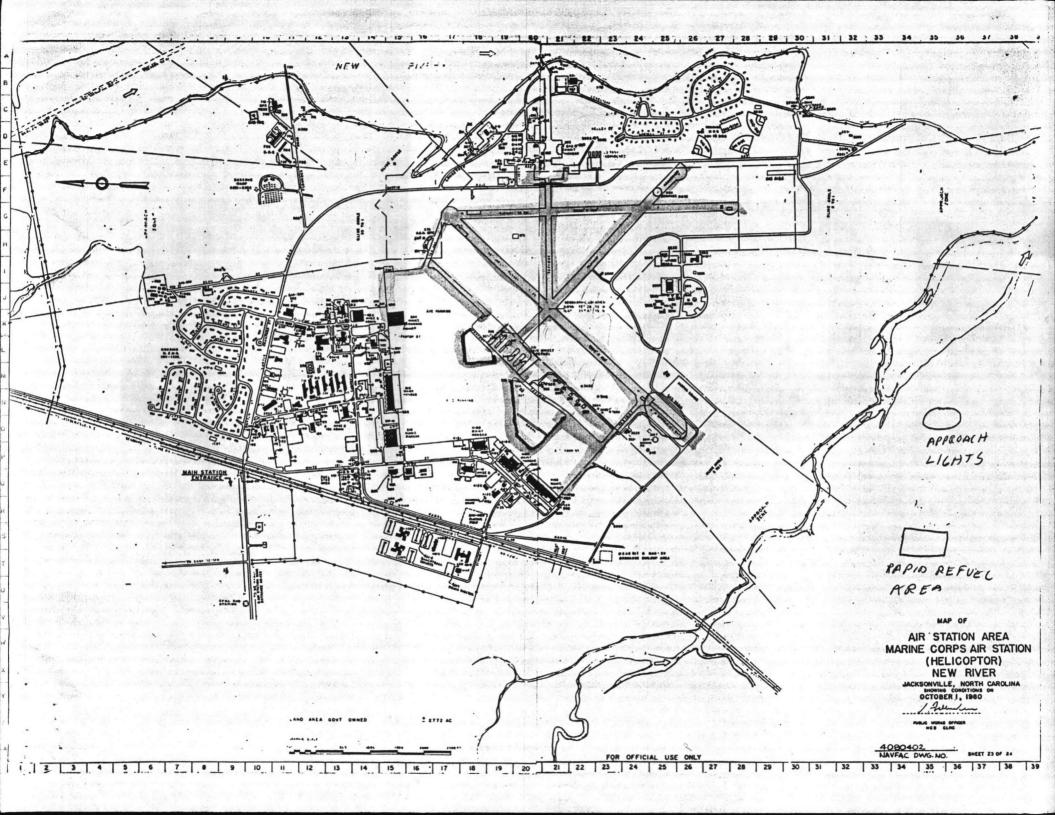
WORK REQUEST_(MAINTENANCE MANAGEMENT)
NAVFAC 9-11014/20 REV. 2-68) S/N 0105-LF-002-7510
Supersedes NAVDOCKS 2351


BASE MAINTENANCE (PW Department see In CL NO, NAVEAC MO-321)

		Requestor see Instructions on Reverse Side PART I—REQUEST (Filled out by Requestor)	。[19] A. E. E. E. R. A.
FROM		1 1 1 1 1 1 1 1 1 1 1 1 1 1 1 1 1 1 1	2. REQUEST NO.
CO, MCI	AS, NEW RIVE	CR (S-4)	1911-87 4. DATE OF REQUEST
	B, CLNC (BMO		1 JULY 87
REQUEST FOR			5a. REQUEST WORK START
FOR FURTHER INFORMATION	DST ESTIMATE	PERFORMA*ICE OF WORK	ASAP
123 1 22 3	for the state of		
		t. 6506/6518 STATION S-4, AS83	31 \ \(\tilde{\
This should Runway No. 2. It is herbicide	d include th 5. further required in order to	ne areas be cut in accordance we he rapil refuel areas and approximately approximately areas areas be lessen the frequency of require of the areas.	e sprayed with a ed cuts.
2/13/1	ights There	79.72 Aue 5./j. SMI	49 12 14
4 10 10 10 10 10 10 10 10 10 10 10 10 10	lights	10. SIGNATURE (Requesting Of M. G. BRILE PART II—COST ESTIMATE	49 12 14
FUNDS CHARGEABLE		10. SIGNATURE (Requesting O	Buly Briling
FUNDS CHARGEABLE		10. SIGNATURE (Requesting Company) M. G. BRILE PART II—COST ESTIMATE [Filled out by Maintenance Control Division if estimate requested)	My Buly EY By direction
P. FUNDS CHARGEABLE 1. TO:		PART II—COST ESTIMATE Filled out by Maintenance Control Division if estimate requested) 14. SKETCH/PLAN ATTACHED	My Buly EY By direction
I. TO:		10. SIGNATURE (Requesting Company) M. G. BRILE PART II—COST ESTIMATE [Filled out by Maintenance Control Division if estimate requested)	My Buly EY By direction
FUNDS CHARGEABLE 1. TO:	COST ESTIMATE	PART II—COST ESTIMATE Filled out by Maintenance Control Division if estimate requested) 14. SKETCH/PLAN ATTACHED YES NO	EY By direction 12. ESTIMATE NO.
FUNDS CHARGEABLE 1. TO: 13. Labor Material	COST ESTIMATE 8	PART II—COST ESTIMATE Filled out by Mointenance Control Division if estimate requested) 14. SKETCH/PLAN ATTACHED YES NO APPROVED. PROGRAMMING TO START IN	Sy By direction 12. ESTIMATE NO.
FUNDS CHARGEABLE 1. TO: 13. Labor Material	COST ESTIMATE \$	PART II—COST ESTIMATE [Filled out by Maintenance Control Division if estimate requested] 14. SKETCH/PLAN ATTACHED 15. APPROVED. PROGRAMMING TO START R	EY By direction 12. ESTIMATE NO.
I. IO: Labor Material Overhead and/or Surcharge	COST ESTIMATE \$	10. SIGNATURE (Requesting C M	EY By direction 12. ESTIMATE NO.
I. TO: 1. TO: 1. Material Overhead and/or Surcharge Equipment Rental/Usage	COST ESTIMATE	10. SIGNATURE (Requesting C M	Difficial) EY By direction 12. ESTIMATE NO.
I. IO: 1. IO: 1. Labor Material Overhead and/or Surcharge L. Equipment Rental/Usage	COST ESTIMATE	PART II—COST ESTIMATE [Filled out by Mointenance Control Division if estimate requested] 14. SKETCH/PLAN ATTACHED 15. APPROVED. PROGRAMMING TO START IN APPROVED. BASED ON PRESENT WORKLE PROGRAMMED TO START IN AUTHORIZED BY 25TH-OF—ARE MADE AVAILABLE. DISAPPROVED. (See Reverse Side)	Difficial) EY By direction 12. ESTIMATE NO. DAD, THIS JOB CAN BE
1. IO: 13. Labor Material Overhead and/or Surcharge Lequipment Rental/Usage	COST ESTIMATE * * * * * * * * * * * * * * * * * *	10. SIGNATURE (Requesting C M	DAD, THIS JOB CAN BE AN 17. DATE
1. IO: 13. a. Labor b. Material c. Overhead and/or Surcharge d. Equipment Rental/Usage e. Contingency f.	COST ESTIMATE S COST ESTIMATE TOTAL S COST ESTIMATE	PART II—COST ESTIMATE Filled out by Maintenance Control Division if estimate requested) 14. SKETCH/PLAN ATTACHED YES NO 15. APPROVED. PROGRAMMING TO START IN APPROVED. BASED ON PRESENT WORKLE PROGRAMMED TO START IN AUTHORIZED BY 25TH OF ARE MADE AVAILABLE. DISAPPROVED. (See Reverse Side) 16. SIGNATURE PART III—ACTION (Filled out by Requestor)	Difficial) EY By direction 12. ESTIMATE NO.
D. FUNDS CHARGEABLE 11. 10: 13. a. Labor b. Material c. Overhead and/or Surcharge d. Equipment Rental/Usage e. Contingency f.	COST ESTIMATE TOTAL	PART II—COST ESTIMATE Filled out by Maintenance Control Division if estimate requested) 14. SKETCH/PLAN ATTACHED YES NO 15. APPROVED. PROGRAMMING TO START IN APPROVED. BASED ON PRESENT WORKLE PROGRAMMED TO START IN AUTHORIZED BY 25TH OF ARE MADE AVAILABLE. DISAPPROVED. (See Reverse Side) 16. SIGNATURE PART III—ACTION (Filled out by Requestor)	DALLY BY DIRECTION 12. ESTIMATE NO. 17. DATE

(See Part IV on Reverse Side)

			•





OPNAV 5216/144A (Rev. 8-81) 5/N 0107-LF-052-2320

DEPARTMENT OF THE NAVY

Memorandum

4280 MAIN

DATE: 2 9 JUN 1987

FROM: Base Maintenance Officer, Marine Corps Base, Camp Lejeune

TO: Public Works Officer, Marine Corps Base, Camp Lejeune

SUBJ: CONTRACT N62470-87-9231, GROUNDS MAINTENANCE CONTRACT, MARINE CORPS BASE, MARINE CORPS AIR STATION, NEW RIVER

Encl: (1) Additional Grass Cutting Requirements BA-104, BA-105 and the Repelling Tower in Parcel #46

- It is requested that the enclosure be added to the subject contract by change order. Level of cutting to be the same as the rest of Parcel #46. Include the necessary trimming around buildings and obstructions.
- Point of contact is Greg Shoemaker, Contracts Manager, x5794.

M. G. LILLEY

Copy to:

RECON S4 (Attn: Capt Florez)

P&E (Attn: G. Turner)

2,176 LK FRANNING 3.2 Acres Mowing

ra lle richemie Wi

Cath Mini

NO Ease Mainterance Diffice. Haring Corps Base, Comp Lajeure

p. Bibils Works Dilicer, Writhe Corps Ease, Cimp Lejaune

CONTRACT MESTID-ST-9231, ORDUNDS MAINTENANCE CONTRACT.
MARINE CORRS BASE, MAILINE CORRS ATA STATION, NEW RIVER

Coult (1) Additional Grass Curting Requirements 8A-104, 8A-105 and the Repelling Tower in Parcel 846

1. It is requested that the enclosure be added to the subject contract by the upstored as the cutting to be the same as the rest of Parcel 546. Include the necessary inteming around buildings and obstructions.

2 Point of contact is Greg Shoesaker, Contracts Hanager, x3/94.

PALIKE O H

Copy (b) RECOR SA (Rtin: Capt Flores) PAE (Atin: 6 Turner)

160.1

Area & Facility		Sheet #	of	Sheets
Work Urgency	DEFICIENCIES: Include Size, Sketches, and/or Special Information		ESTIMATE	
Center Code *	regarding needed corrections.	* Taken	Man Hours	IMATE Total Cost
	Grass areas around blog BA-104, = atolat of . 993 Ac. "Between Blog 104 and 105 = ". 787 " around blog BA-105 = ". 879 " around the repelling tower = . 506			
	" Between Bldg 104 and 105 = " ". 787	3.4. 1.2.3.6		
	" " around Blag BA-105 = " ". 879		10 1 K	
	" " around the repelling tower = " 506.			
	3,103 ACUS)		
	This total of acres 3.165 is to Be added to grass cutting contract, with the same level of cut as in parcel 46. See sketch attacked			
	grass cutting contract, with the same level of cut as			
	in parcel 46.		40	
	See sketch attacked			
1 1100				
				1975
		* *		
				N. P.
25.45		o 13		X

^{*} URGENCY CODE: Enter appropriate Code as follows:

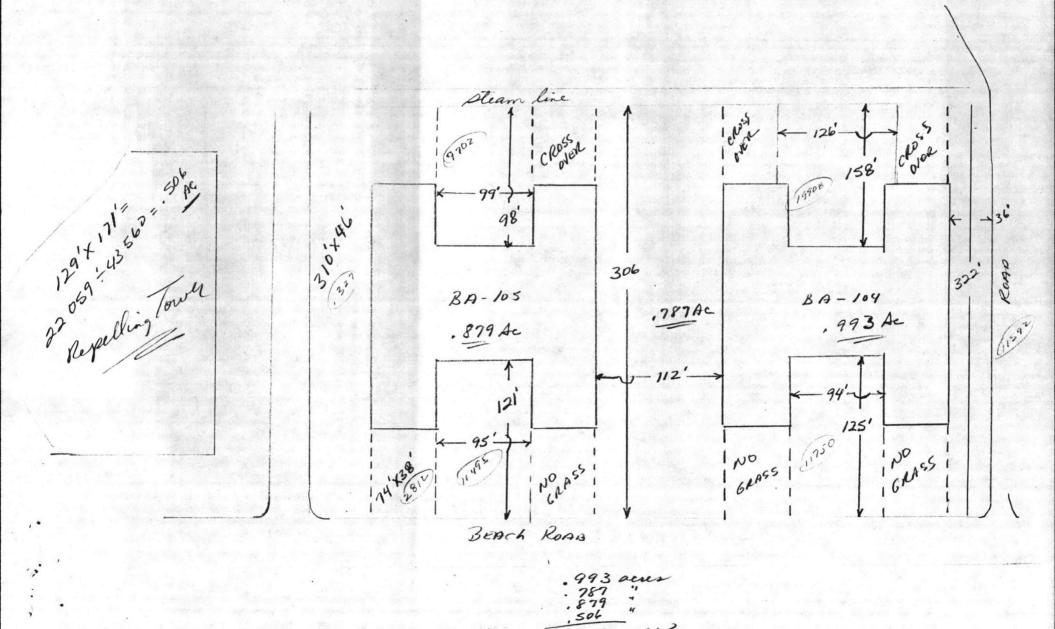
ACTION TAKEN

- 1. Emergency 2. Preventive Maint. 3. S. W. O. P.
- 4. Deferred Maintenance

A. Emergency nature, should be corrected as soon as possible.

B. Essential Maintenance, should be corrected within one (I) year.
 C. Projected Maintenance, correction can wait one or more years, Indicate # of years.





3.165 acus





UNITED STATES MARINE CORPS

BASE MAINTENANCE DIVISION
MARINE CORPS BASE
CAMP LEJEUNE. NORTH CAROLINA 28542-5000

IN REPLY REFER TO: 11017 MAIN 18 JUN 1987

FIRST ENDORSEMENT on AC/S Log 1tr 11000 LOG of 8 Jun 87

From: Base Maintenance Officer, Marine Corps Base, Camp Lejeune

To: Public Works Officer

Subj: GRASS CUTTING WITHIN THE AMMUNITION SUPPLY POINT

1. Readdressed and forwarded.

2. Request you determine if the work described in the basic letter can be accomplished within the indefinite quantities section of the existing grasscutting contract or be added by change order. If so, we would only request grass cutting when growth has reached the maximum allowable height.

M. G. LILLEY

Copy to: AC/S Log DSSC ASP

689 × \$50/ACKE

DEMONSTRUCTURE DESCRIPTION OF THE SECOND OF

the second of th

e de la companya de la co

and the white her the way offer the wat this week to



UNITED STATES MARINE CORPS BASE MAINTENANCE DIVISION

MARINE CORPS BASE
CAMP LEJEUNE, NORTH CAROLINA 28542-5000

1 1 0 1 7 MAIN 1 8 JUN 1987

FIRST ENDORSEMENT on AC/S Log 1tr 11000 LOG of 8 Jun 87

From: Base Maintenance Officer, Marine Corps Base, Camp Lejeune

To: Public Works Officer

Subj: GRASS CUTTING WITHIN THE AMMUNITION SUPPLY POINT

1. Readdressed and forwarded.

2. Request you determine if the work described in the basic letter can be accomplished within the indefinite quantities section of the existing grasscutting contract or be added by change order. If so, we would only request grass cutting when growth has reached the maximum allowable height.

M. G. LILLEY

Copy to: AC/S Log DSSC ASP APARCH LITTUM ABIATE TETALU MORNEL SHATISTAME SEC STALES MOS SHEET SE IN T 3.1 (4)

Fact flut, 3

A secretary that the property of the property

and the particular the description of the particular section.

Table 1 to the second of the

UNITED STATES MARINE CORPS Marine Corps Base Camp Lejeune, North Carolina 28542-5001

11000 LOG 8 June 1987

From: Assistant Chief of Staff, Logistics

To: Base Maintenance Officer

Via: Assistant Chief of Staff, Facilities: Bulleton 6/10/87

Subj: GRASS CUTTING WITHIN THE AMMUNITION SUPPLY POINT

Ref: (a) NAVSEA OP5, Vol 1, Chap 3, para 3-1.a.lb pages 3-9

- 1. The tops of the bunkers at the ASP were not included in the Base grass cutting contract. In the past this area was cut by Marines. Due to the tempo of operation, the ASP does not have sufficient personnel to keep the grass cut on top of the bunkers.
- 2. It is therefore requested that Base Maintenance have the following areas added to the Base grass cutting contract or take on the responsiblity for cutting the grass.

HT Type: SFD5, SFD4, SFD3, SFD2, SFD1, SFD13, SFD14, SFD9, SFD8, SFD7, SFD6, SFD10, SFD11 and SFD12. Size 85' x 55'. Sq Ft: 4,657 ea.

Single Arch: SFA1, SFA2, SFA3, SFA4, SFA5, SFA6, SFA7, SFA8 and SSA7. Size 80' x 86'. Sq Ft: 6,680 ea.

Triple Arch: SHE1, SHE2, SHE3, SHE4, SHE5, SHE6, SHE7, SHE8, SH39, SHE10 and SHE11. Size 182' x 72'. Sq Ft: 13,104 ea.

Total Acres: 6.89

- 3. According to the reference, grass will not exceed 18 inches in height within the ASP. This would require more frequent cutting. Failure to keep the grass cut poses a serious safety problem.
- 4. Point of contact regarding this matter is Capt Lowe, extension 2114.

By direction

Copy to: DSSC ASP CMITSP STITS PARING CLASSED TOURS BY SELECTION OF THE CARD STATES OF THE CARD STATES OF THE STATES O

11000 1000 8 June 198

Promit Assistant White Taket Logi tos

Subja CRASS CONTING HITTER AMMUNITION SERVEY POLYN STAND

Art. (a) Marge 125, all Jack Cole all orders 3-3

The tops of a convert at the NaP ward and tooluded in the U.S. of the NaP ward and tool tooluded in the U.S. of the Same table to the tempo of the the NaP dogs not have particient on seven the toolude to be the toolude to be the toolude to be the toolude to be the toolude to the toolude to be the toolude to be the toolude to be toolude to be the toolude to be toolude to be the toolude to be toolude to be

7. Use those fore requested that was a sint game have the following a see addition on Bead grass entitly contrast of the the reaponatoilty for cutting the grass;

Single Aron: SEAL SEAL SEAL SEAL SEAL SEAL SEAL SEAS 2011

Triple Arch: SBEL SBEZ, JEL BUEL, SHES, SHEE, SH

Faid say toA LenoT

- 4. Acopyding to the reference, grass 4:11 and raned is inches in height within the ASP. Inligable requiresmose disquent curring. Fallurt to keep life crass out poses a serious dailers morrows.
- to learn of contact the parties of Capt Lowe, extension

Marketten

September 1983 1983 1984