SJR:arc 8 October 1957

## MEMORANDUM


-

- From: Director of Design To: Public Works Attorney-Adviser
- Subj: Tracing and Description proposed Easement to City of Jacksonville across Government Property (USO)
- Ref: (a) Attorney-Adviser memo dtd 3 Oct 1957 to DD
- Encl: (1) Y&D Dwg. 765256 (9) (2) Plat apparently prepared by the City of Jacksonville

1. In accordance with reference (a), a plat and description has been prepared for the proposed easement to the City of Jacksonville on USO property.

2. Enclosure (1) is the plat and description.


3. Enclosure (2) is the tracing for the original proposal transmitted by reference (a).

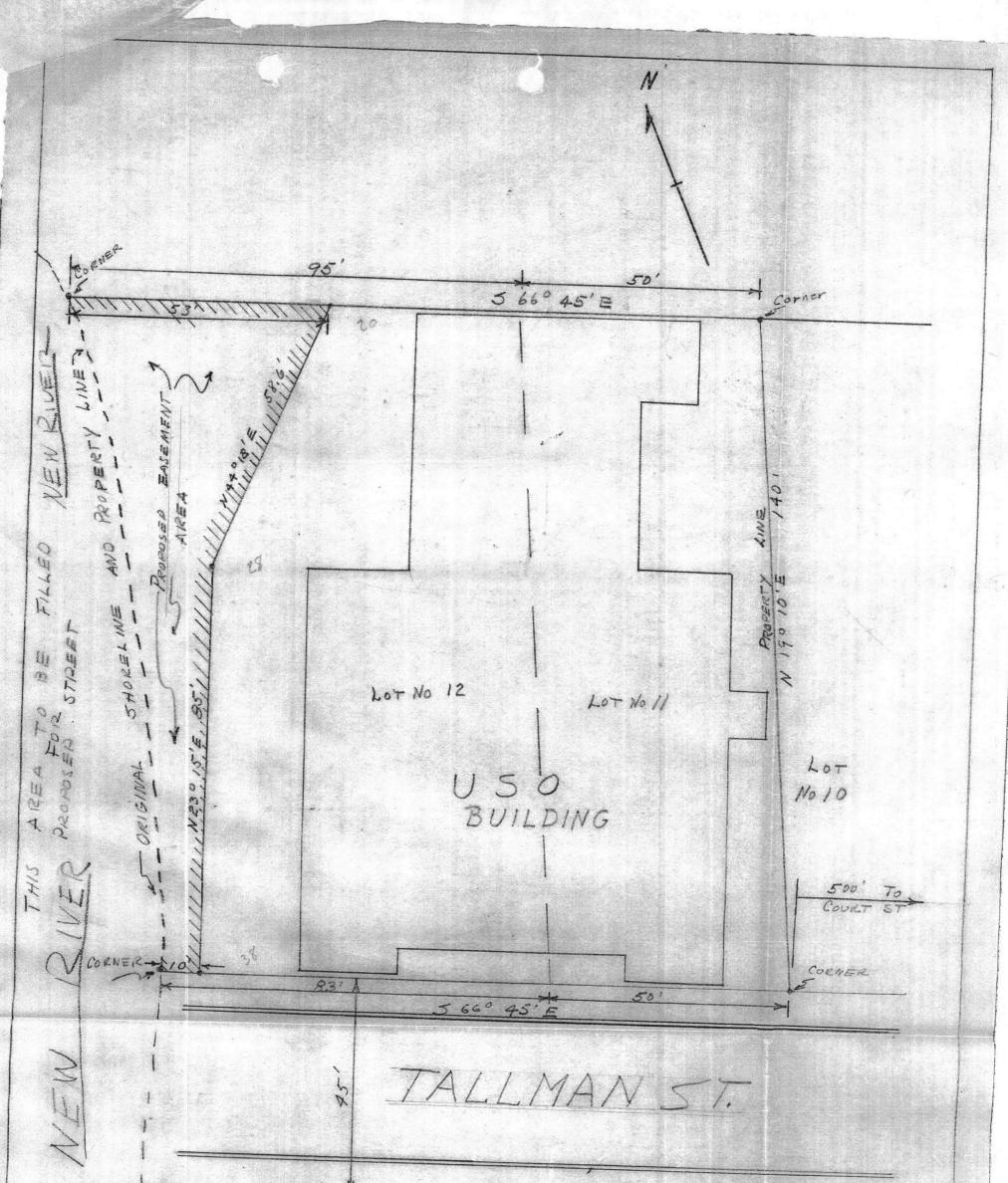


SJR:arc 8 October 1957

MINORANDAR	
From: Director of Design Public Works Attorney-Adviser To: Public Works Attorney-Adviser Subj: Tracing and Description proposed Easement to City of Jacksonville	the second se
across	
Encl: (1) YaD Dwg. 765256 (9) (2) Plat apparently prepared by the City of Jackson has been 1. In accordance with reference (a), a plat and description has been used for the proposed easement to the City of Jacksonville on USO	
property. 2. Enclosure (1) is the plat and description. 3. Enclosure (2) is the tracing for the original proposal transmitted by reference (a).	

S. J. REVER





JOALE 1=20' REF MAP PROPOSED EASEMENT SHEET 437 Book 160 ACROSS U.S.O. PROPERTY ONSLOW COUNTY LOCATED ON TALLMAN ST REGISTRY IN JACKSONVILLE N.C. TO BE USED FOR THE LOCATION OF A WATER FRONT STREET BY THE CITY OF JACKSONVILLE NC Encl P

