

.

. `•

	NORTH (CAROLINA 1:5	0,000				· · · · · · · · · · · · · · · · · · ·		SF		LOTI	CF.		
34°0	7 31 78°30′	732 733	нометроно з.4 мі. 734 180 735	736	737	738	25' 739 ¹⁸⁵	740	741	742	743	744 ¹⁹⁰	745	
		er Bays	BM B BM B H	6	G G A M A W	Hea Hea	d o`th\Forks		Good Luck Be	4 6 6 6 6 6 6 6 6 6 6 6 6 6 6 6 6 6 6 6				17 17
376					6				200 - 200 - 200 - 200 - 200 - 200 - 200 - 200 - 200 - 200 - 200 - 200 - 200 - 200 - 200 - 200 - 200 - 200 - 200 		ELahéw Katéw	Cemetery	2.2.0	
. 376	3				6	BM			Prisot		apells	As uettis Gro	veiteturen 1	
³⁷⁶⁵ 376		64 64	IAM ROAD	60			J26 JUL		erry Bridge					
		33	34 35		37	38	39 20	40 street	hallotte River					****
37{					61	EST A		F Shi C	e Cor				45	2
376	0		Minitz Cemptery	STARBOARD ROAD 45	Rustown -		BM 16		Lo Cemetery					Ž
		BM	Run 1	SIS Centetony	20 shallo	ile River		49 St Maries 6	Hat An	A Providence				7
9 375 200 8 4 8 4 8 4 8 4 8 4 8 4 8 4 8 4 8 4 8 4	9				59			Sandy Branct Church						N.
375	8 Sour Pil Su	anna Camat ar	3		58		The second secon	Variation of the second		Germalis	Ban (onterem	22 36
3760	Deta		SHA	LC D	O	TSE		ST CHERE						R. S.
			Suma State		57-			222		Village Church		Windy P		E I
375	6						Unnus Branch Onureau			Bowen Poi	nt o) - Boon	
375				20 Annya Branc	55	1.25	Brantley Isla	And South	anch Calving	Point Visit	Bowen Komi		Boones	
		×24						jobse Creek Bea	h	- Ber			Big Beach	
375	20				Gause 5.4	A Standard	SHALLO SHALLO	TTE SOUND		rear		5 22	21	
375	3	Sealide 6	34			2 And	Hales Ber		Startes	14	-18 -18 -23		29	
3755 375	*	Tubbsa	34 Journal Collar Journal Collar			38 15	39	²² 40	이 같은 것을 하는 것을 것을 수 없다.	²⁶ 42	43 35	44	³²	4(
			en current comme	4 5 18 19 19 20	2	1 gray sond	27	29	29	31			- 33	
375	1 Bold St		7 14 21		51	29	31	32	30	32		35	95	
375	0 15 11 11	13 6	16	29	50	32	32	32				36		
۰	27	25 8m 30 31	29	31		33		32	. 0	N G			7 7	
374	9	34	32	32	<u>32</u> 49 gray		33	33		3	6	groy sand	38	
37 <u>7</u>	8	33	31	34	48	31	34			5				
3750 374	32		34			34		36	groy sand	38		39	40	
	<u>, , , , , , , , , , , , , , , , , , , </u>	33		34	34	1		< <mark>6</mark>	3	1 	40.		40	
374	6	35	36	36	46	35			38	40				
374	5		38		A 45		L'	A 1	V = T	I [O	_{ээ} С	
37/		39			37	37		39	-4 1		43			
	* 32	33	34 35	36 ⁴⁰	44 37 38	3	gray sand gravel	0 4					39	
374	3	40.	40 Rrey Sond		43			0 4 43	44. 4 4	2	3 44 4	4 4!	5 4(44	5
3745 374	- 김희 가슴이 불렀다.		40.	-41	42	41				44	46			
		41	43		44		45	46		brown		4	14	
374	40.	41			41					50				
374		43	49	45	40	50		48			49		46	
	9	brown Satindle and Texastor and Add	en eutropio en	an and a state of the			4	9	enne vere sets al e		47			
					39——	52				51				
37 <u>38</u> 000m.ţ		49	44	48				54	52		48	48		
³⁷ 40 ^{000m} N. 33°4	50	经济资料 化工具的 法成本的现在分词 高度 法	1 ¹ 735	0 ^{736 1} 737	50 7 738	<u>ار ار ا</u>	25' 740	¹ 741 185	742		744	· 745	46 100 100	
	V742 Edition 1-AMS						40 1 ==	¥2	0		:50,000 1 2000	2	-90 4000 Meters	3
	Prepared by the piled in 1964 fro NE, aerial photo Chart 1236, 1963 control by USC&	Army Map Service (LU), om: North Carolina, 1:25,0 ography 1942, (original r 3. Planimetric detail revis &GS. This map complies	Corps of Engineers, U.S. Ar 00, AMS, Sheets 5351 IV NW, napping by U.S. Coast and ed by photo planimetric meth with the national standard m	my, Washington, D.C field checked 1943, ! Geodetic Survey); US ods. Horizontal and v ap accuracy require	C. Com- 5351 IV SC&GS vertical ments.		1	1000 500	0 <u>FT FT</u> 0	1000		3000 40	2	

Prepared by the Army Map Service (LU), Corps of Engineers, U.S. Army, Washington, D.C. Com-plied in 1964 from: North Carolina, 1:25,000, AMS, Sheets 5351 IV NW, field checked 1943, 5351 IV NE, aerial photography 1942, (original mapping by U.S. Coast and Geodetic Survey); USC&GS Chart 1236, 1963. Planimetric detail revised by photo-planimetric methods. Horizontal and vertical control by USC&GS. This map complies with the national standard map accuracy requirements. Map not field checked.

Buildings _____ 🖬 💼

LEGEND ROAD DATA 1963

 Hard surface, heavy duty road, four or more lanes wide
 Improved light duty road, street

 Hard surface, heavy duty road; Two lanes wide
 Improved light duty road, street

 Hard surface, medium duty road, four or more lanes wide
 Is LANES

 Hard surface, medium duty road; Two lanes wide
 Improved light duty road; Trail

 Hard surface, medium duty road; four or more lanes wide
 Is LANES

 Hard surface, medium duty road; Two lanes
 Lanesis LANES

 Wide; Three lanes wide
 Lanesis

 Hard surface, medium duty road; Two lanes
 Lanesis

 Lis LANES
 Light, lighthouse; Windmill, wind pump; Water mill

 Autor of the lanes wide
 Improved lighthouse; Windmill, wind pump; Water mill

Intermittent lake and stream

 RAILROADS
 Single
 Multiple
 BOUNDARIES
 Marsh or swamp; Dam_______

 Standard gauge_______
 track
 National_______
 Iterack
 Iterack

 Narrow gauge_______
 stale (with monument)_______

 Rapids; Falls; Pier __________

 In street ________
 County ________
 County __________
 Wrecks: Exposed; Sunken_________

 CONTOUR INTERVAL 20 FEET VERTICAL DATUN: SEA LEVEL DATUM 1929 TRANSVERSE MERCATOR PROJECTION HORIZONTAL DATUM: 1927 NORTH AMERICAN DATUM HYDROGRAPHIC DATUM: SOUNDINGS IN FEET REFERRED TO MEAN LOW WATER BLACK NUMBERED LINES INDICATE THE 1,000 METER UNIVERSAL TRANSVERSE MERCATOR GRID, ZONE 17 BLUE NUMBERED TICKS OUTSIDE THE NEATLINE INDICATE THE 1,000 METER UNIVERSAL TRANSVERSE MERCATOR GRID, ZONE 18

REFER CORRECTIONS TO THIS MAP TO COMMANDING OFFICER, ARMY MAP SERVICE, WASHINGTON, D.C. GRID ZONE DESIGNATION: 100,000 M. SQUARE IDENTIFICATION SAMPLE FOINT: VILLAGE CHURCH

 QH
 I. Read letter's lidentifying 109,000 mater square in which the point lies:
 QH

 I. Read letter's lidentifying 109,000 mater square in which the point lies:
 QH

 I. Read letter's lidentifying 109,000 mater square in which the point lies:
 QH

 I. Coate first VERTICAL grid line to LEFT of point and read LARGE figures labeling the line either in the log or boltom margin, or on the line itself:
 QH

 I.GNORE the SMALLER figures of any grid number; these are for finding the full boordinales. Use ONLY the LARGER figures of the grid number;
 57

 Estimate lenths from grid line to point: LARGER figures of the grid number;
 SAMPLE REFERENCE:
 427572

 I.RARDEL REFORMED
 SAMPLE REFERENCE:
 427572

 If reparting beyond 18° in any direction, prelix Grid Zana Designation, as: 17SQH427572

Carline_____ ---- Rocks: Sunken; Awash_____

 Spot elevations in feet:
 Corporate limits
 Soundings in feet
 42 3

 Checked
 * /68
 Millary reservation
 Depth curves in feet
 9

 Unchecked
 * /68
 Other reservation
 Foreshore flat
 9

 Woods or brushwood.
 Bench mark, monumented
 BM×792
 Limit of danger ; Reef
 9

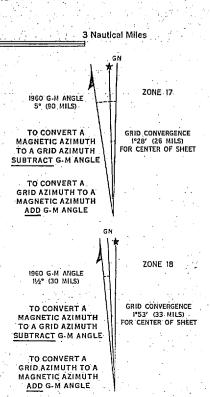
 Vineyard; Orchard
 Bench mark, non-monumented
 × 431
 Man-made shoreline
 10

*

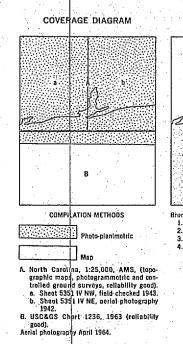
EDITION 1-AMS

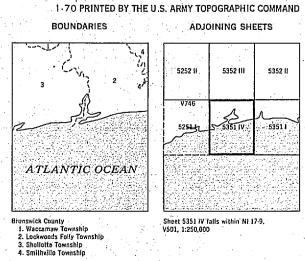
SHEET 5351 IV

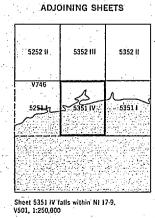
EDITION 1-AMS	SHEET 5351 IV SERIES V742
	SUPPLY 1.5 MI. 749 ¹⁹⁵ 75075175275378°15' 151 75275378°15' 34°00'
	34°00' 31 31 31 31 31 31 31 31 31 31 31 31 31
Oak Gro	Ve skill Disgen
	3764 3765
63	
Cer	a Grove School 3763
62	
46 Fulford 41	Tanulo X sand till T
Cak onve offeren	3761
Himel	Content and the second se
60	3760
	F O L I Y
	3759
583	20 - 3760 France
	Secession 3758
ch 5	40 - Church Present and A0 - Church Present A0
	A Charles Standard Standard Standard
Mag Mich Mich Mich Mich Mich Mich Mich Mich	Poloegi Ferry-
NUTRACCONSTANT WATER IN	Bréakers Holden Beach a 3 S Gable Coast Guerd Station
4 <u>-6</u> <u>55</u>	17 22 25 3755
5 23 25 24	28 29 29
28 54	28 brown sand 33 3754
33 31 50	33 brown sand sheits 32 - 3755
47 48 49	34 3753
³³ 52 ³¹	31 31 35
Sand Sand	35- 3752
33 34 5 1	38 3751
	35 38
³⁵ 50	39 Brown and
	37 39 39
	40, 3749
	40 40 3750
48	39 3748
<u>- 5560</u> -47-	42 41
shells# 43	40 41 3747 50'
44	44
$E \mid A \mid N \mid$	43 42 43
44 45	47 3745
	45
44	47 sond 3744
47 48 49	50 51 52 53 54 54 54
43	and 3743
46	44
48	49 52 3742
groy 500 47 21	
50	E0 54 3741
40	⁵² 3740
97.0579 (1999) (1997) (53 - 53 - 53 - 53 - 53 - 53 - 53 - 53 -
39	49 51 3739
45	50 50 53
38	54 3738
1747 20 748 749	
Statute Miles	1.70 PRINTED BY THE U.S. ARMY TOPOGRAPHIC COMMAND



3 Statute Miles



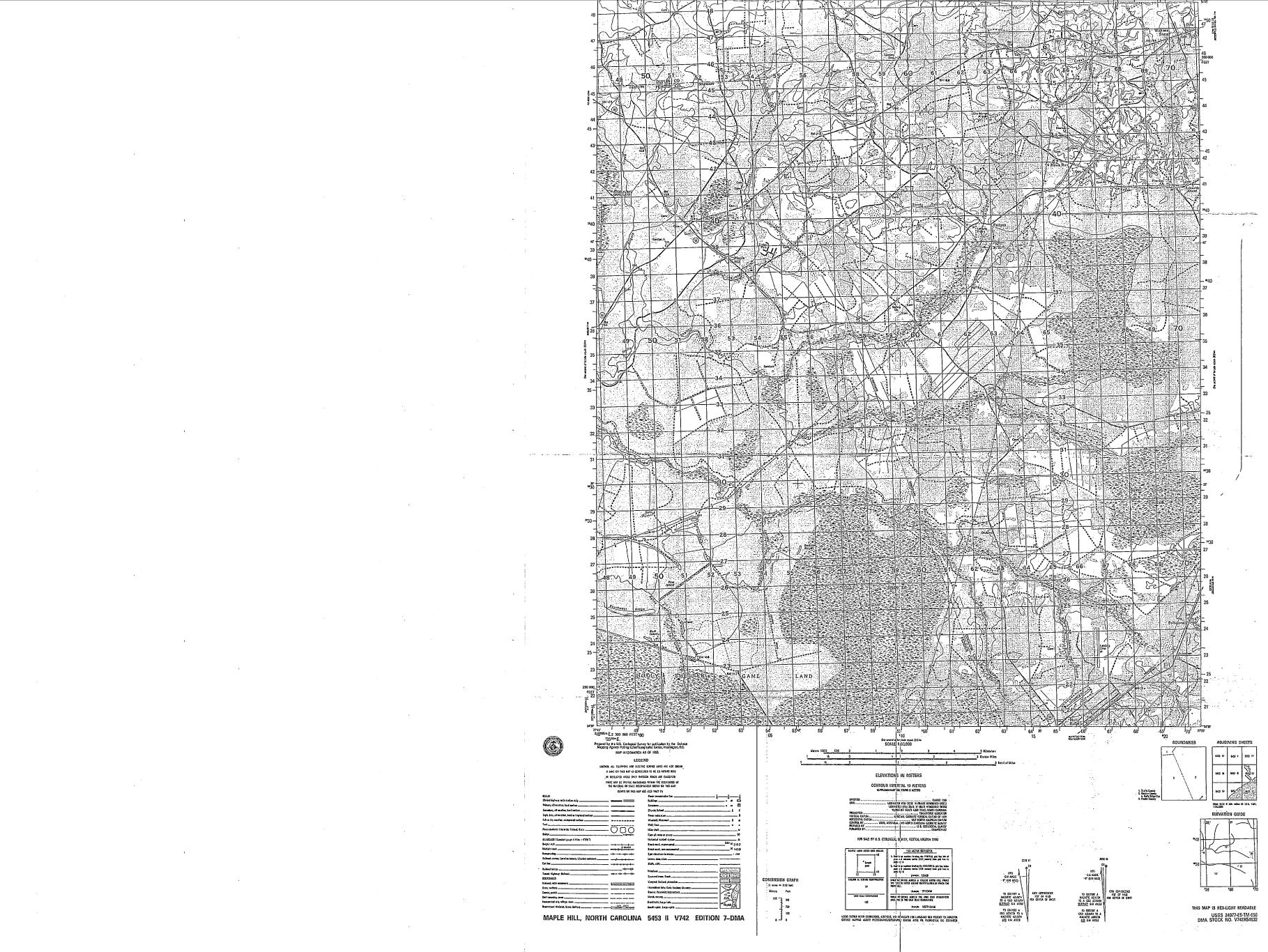




SHALLOTTE, NORTH CAROLINA BRUNSWICK COUNTY STOCK NO. V742X53514***01

`

.

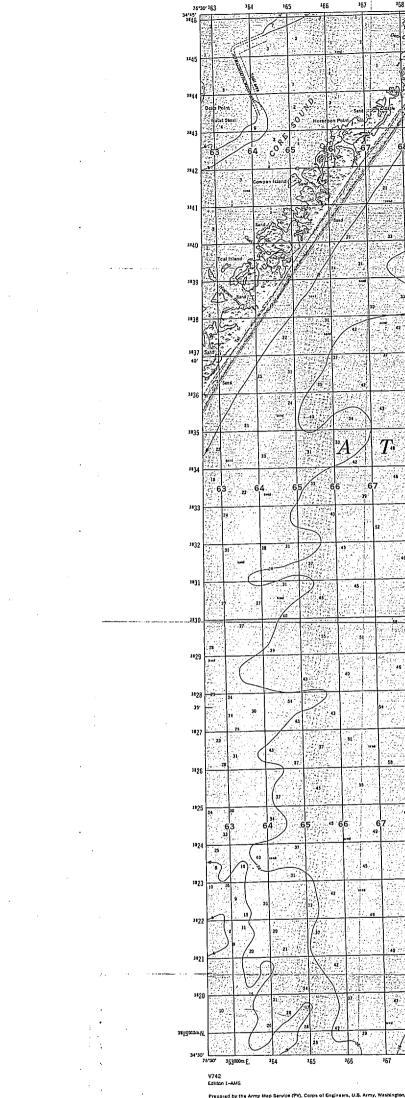


r •

T

r • .


• r



LEGEND ROAD DATA 1954

.____

NORTH CAROLINA 1:50,000



.


· · · ·

1

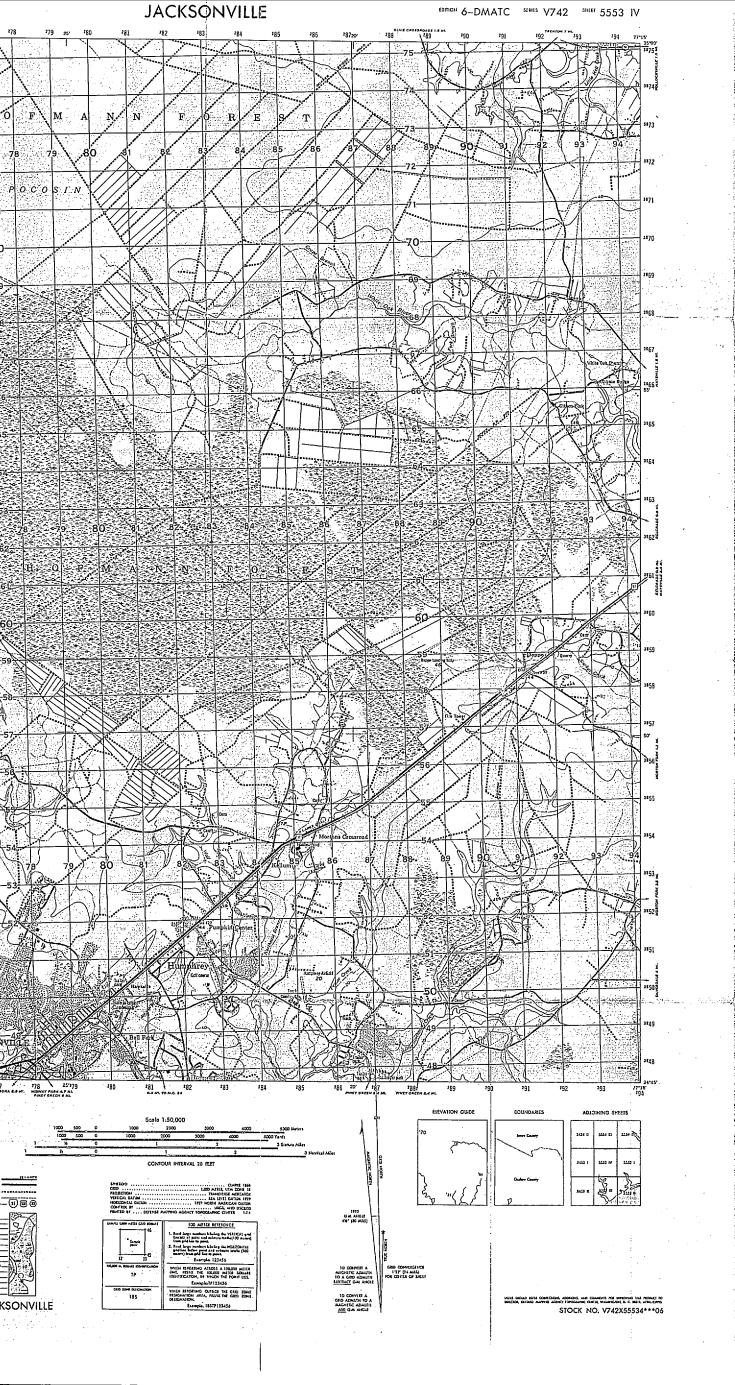
.

1


1					14 A	
					1993. 1	
	:					
					• • •	
	;					
	:					
	:					
	:				н Настания	
	:					
	:				· • • •	
	:				· • • •	
	:					
	:					
						· · ·
						· · ·



SHEET 5553 IV SERIES V742 EDITION 6-DMATC JACKSONVILLE

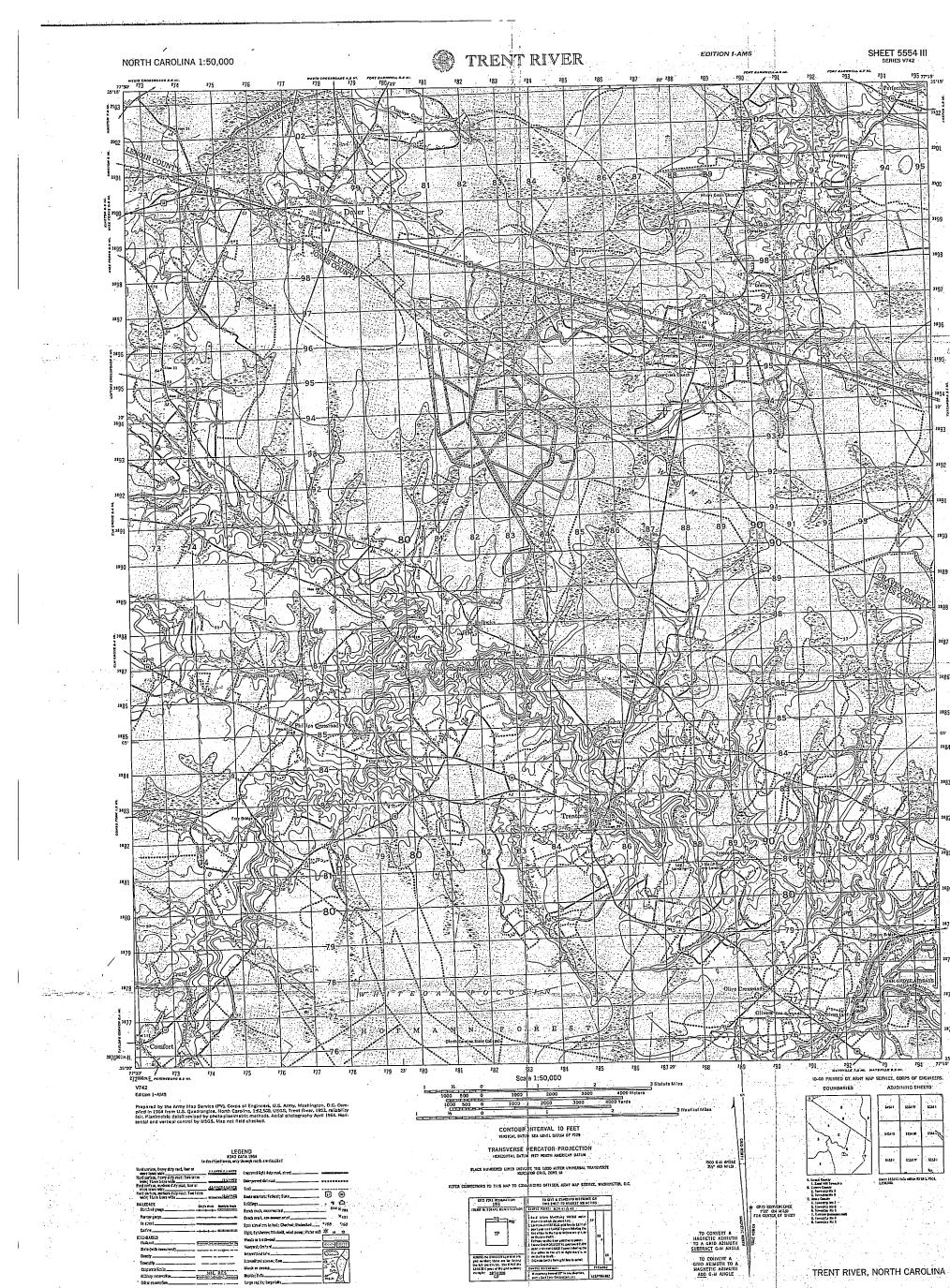


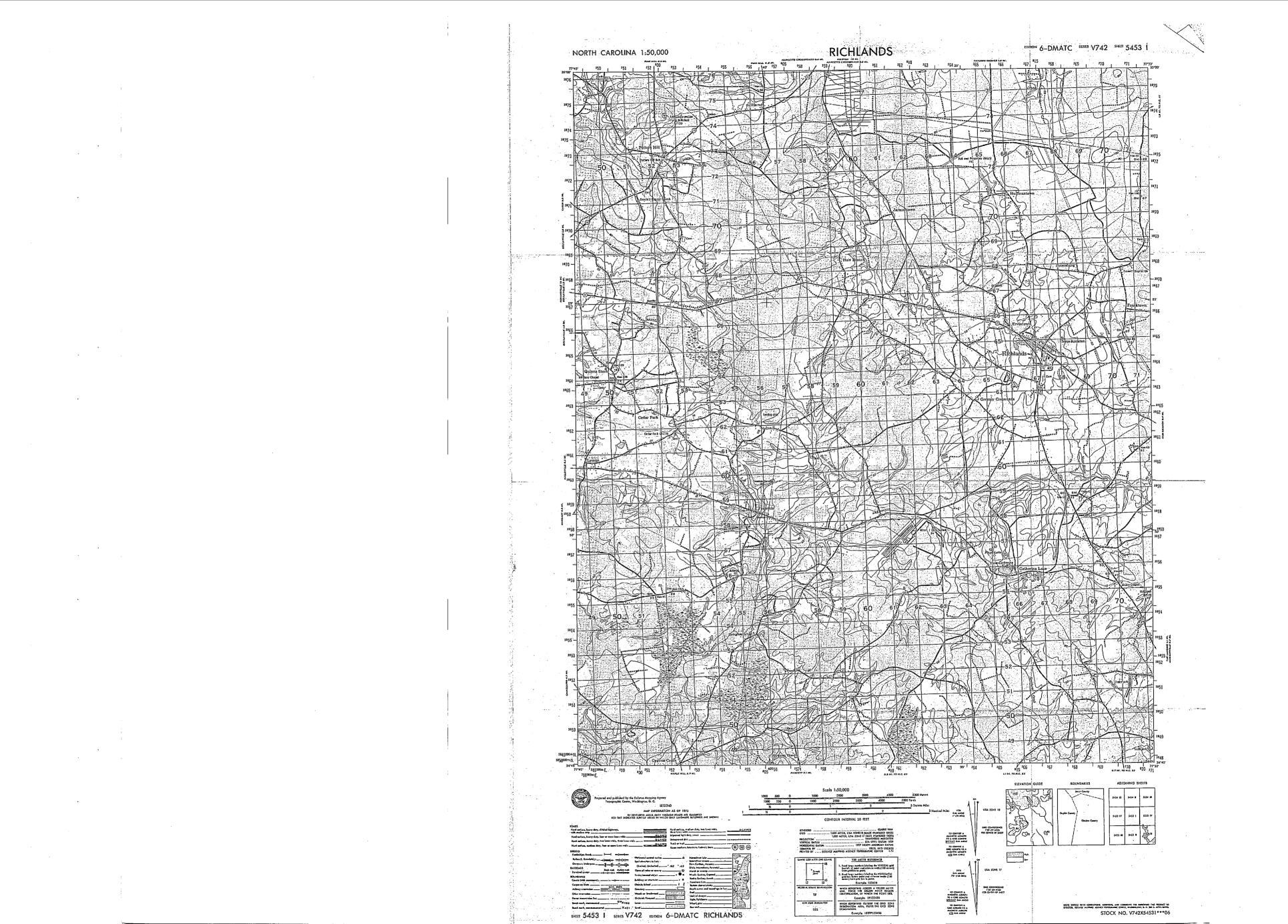
.



.

I.

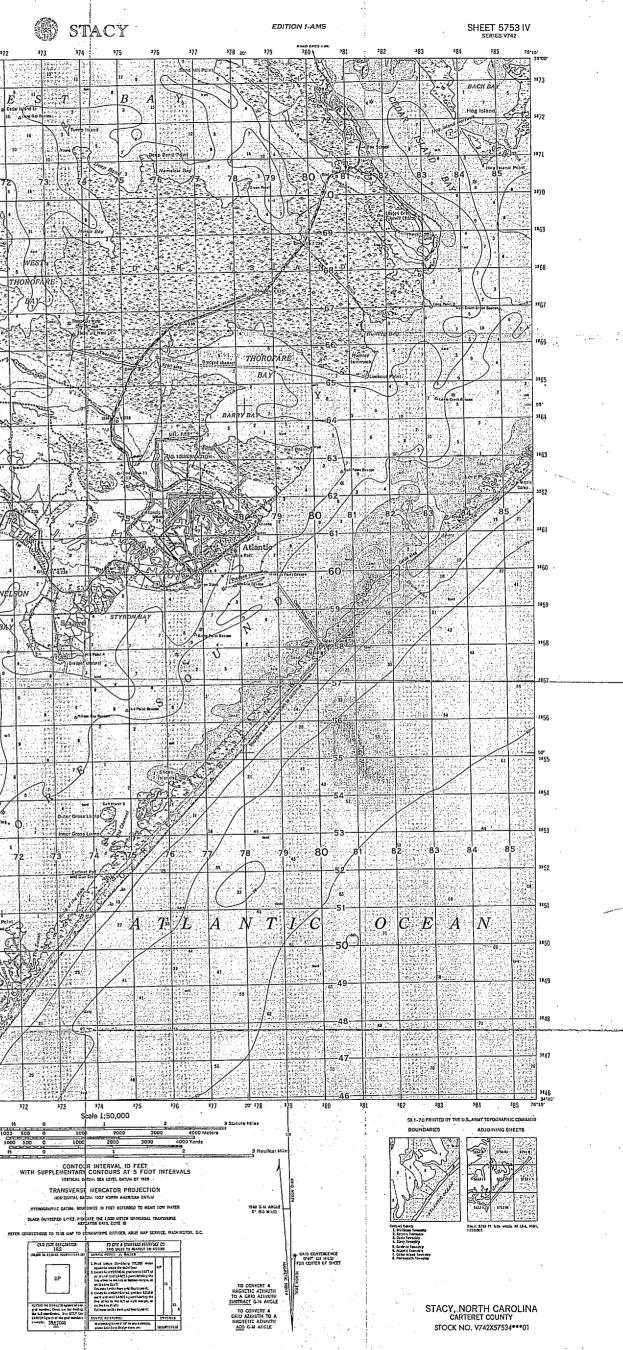




÷

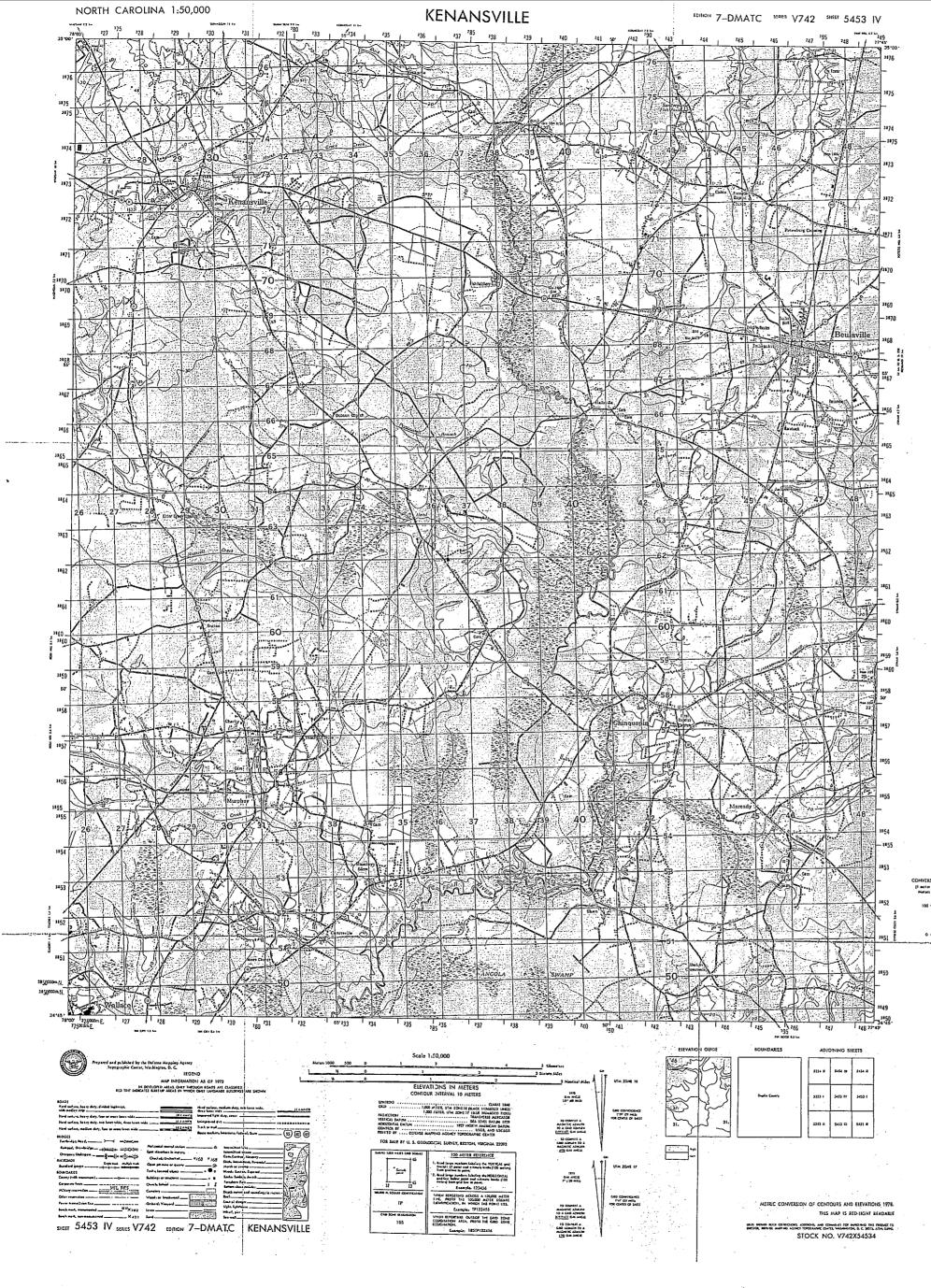
.


NORTH CAROLINA 1:50,000 372 164 368 369 170 25' 371 W A N. D. and a - 64 D. P. F. N. 60 Prepared by the Army Map Service (PV), Corps of Engineers, U.S. Army, Wathington, D.C. Compiled In 1994 from: Horth Carolina, 1::21,000, ANG, Bhetis 3751 W NV, 5751 W HL, 5751 W SV, 5751 W SC, Compiled 1497, reliability good. Coastal hydrography compiled from USCGCG Charl (22), 1963. Planineptic calls revised by oblog balanization: Enthibeta, Artil balanzaroby Andi 1964. Honcouch, and vertical coated by USCGCG and Sath Engineer On 1961 Totos Totos and composition with the na-Usch state and accurate providements. Halo nat field decked. Addition of the set of the s All calls, enfort of y rank (to y loss) (the set of the set of t . n. (65



• •

•






•

I

1



·

:

.

· · ·

.



, .

• •

.

NORTH CAROLINA GEOLOGICAL SURVEY PUBLICATION LIST



NORTH CAROLINA DEPARTMENT OF ENVIRONMENT AND NATURAL RESOURCES

DIVISION OF LAND RESOURCES Charles H. Gardner, Director and State Geologist


NEW - NCGS SALES OFFICE DIRECT LINE (919) 715-9718 USE THIS NUMBER TO ORDER TOPOGRAPHIC MAPS OR PUBLICATIONS

Street address: 512 North Salisbury St. • Raleigh, NC 27604-1148

Mailing address: P.O. Box 27687 • Raleigh, NC 27611-7687 (919) 733-2423 (Telephone) • (919) 733-0900 (Facsimile)

World Wide Web Address http://www.ehnr.state.nc.us/EHNR/DLR/ncgeology/Default.htm

April 1998



TOPOGRAPHIC MAP SALES

The North Carolina Geological Survey stocks complete North Carolina coverage of 7.5-minute (1:24,000 scale), 30-minute (1:100,000 scale), 2-degree (1:250,000 scale), and 1:500,000 scale (state-wide) topographic maps. An index showing map coverage is available. Maps may be ordered by telephone (919-715-9718), through the mail (North Carolina Geological Survey, P.O. Box 27687, Raleigh, NC 27611-7687), or at the 5th floor Archdale Building office (512 N. Salisbury Street, Raleigh). Payment may be cash, check, money order, or Visa and Mastercard. Prices are as follows:

THOSE WID US TOHOWS.
7.5-minute quadrangles (1:24,000 scale)\$4.00
30-minute quadrangles (1:100,000 scale)\$4.00
2-degree quadrangles (1:250,000 scale)\$4.00
1:500,000 scale state map
Great Smoky Mountain National Park maps
Digital Shaded Relief Map of the U.S\$4.00 (Poster), (postcard-\$0.35)

ALL IN-STATE SALES WILL BE SUBJECT TO 6% STATE SALES TAX.

A handling fee will be added to cover mailing and packaging costs as follows:

Cost of maps Handling	charge	Cost of maps	Handling charge
\$0.00 - \$4.00 \$ 1.0	00	\$100.01 - \$200.00	\$ 5.00
\$4.01 - \$15.00 \$ 2.0	00	\$200.01 - \$300.00	\$ 6.00
\$15.01 - \$25.00 \$ 2.5	50		e for handling charge.
\$25.01 - \$50.00 \$ 3.0	OX	s associate inquiti	e tor nanoning charge.
\$50.01 - \$100.00 \$ 4.0	0 Orders picked up at	the NCGS Sales Office a	avoid the handling fee.

ORTHOPHOTO QUADRANGLES AND DIGITAL PRODUCTS Diazo (Blueline) Print - Available for all North Carolina quadrangles.....\$2.50

DIGITAL ORTHOPHOTO QUADRANGLES (DOQs) produced from 1993 NAPP photography are available on compact discs for portions of North Carolina. Each disc contains all the airphotos for one county. The DOQ images are in JPEG format. Please call (919) 715-9718 for more information.

DIGITAL RASTER GRAPHICS (DRG'S) are topographic maps that have been scanned onto compact discs. Each disc contains the topographic maps covering a 1 degree by 1 degree block. The DRG images are in TIFF format. Complete state coverage (28 discs) is available. Please call (919) 715-9718 for more information.

OTHER PRODUCTS, including paper photoprints, screened positive mylars (matte or clear), continuous tone negatives, and enlargements and reductions, may be obtained through outside vendors. Call the N. C. Geological Survey for information.

MAP INFORMATION · ESIC

The N. C. Geological Survey (NCGS) is a state affiliate of the Earth Sciences Information Center (ESIC). The ESIC office provides information on cost and availability of maps, charts, aerial photography (using CD-Rom), satellite imagery, map series, such as Land Use/Land Cover maps, and other map products such as state and regional maps.

• Raleigh ESIC Office - (919) 715-9718 (voice); (919) 733-0900 (facsimile) (Open 9-5 Eastern) NCGS Sales Office and ESIC inquiries e-mail: <u>ncs1440@interpath.com</u>

Asheville Satellite ESIC Office - (828) 251-6208

A reference file of orthophotoquads and published and advance print maps is available for on-site public use. The NCGS map collection includes North Carolina geologic maps, geologic maps for neighboring and Atlantic and Gulf Coast states, and U. S. Geological Survey maps. For further information or map ordering assistance, call NC-ESIC at the N. C. Geological Survey. Out-of-Print Publications: Copies of out-of-print publications may be borrowed on inter-library loan through any college, university or public library. The State Library and libraries of the UNC system receive repository copies of NCGS publications. NCGS publications are not copyrighted and may be photocopied in their entirety. Requesters are encouraged to obtain copies in this manner.

Department Library: The Department of Environment and Natural Resources' Library (919) 715-4161 is on the 7th floor of the Archdale Building. The library is open to the public for on-site use. It contains copies of all NCGS publications, state and federal maps and documents, ground water publications, and publications from other Departmental agencies. The NCGS has a collection of theses and dissertations on North Carolina geology, general geologic reference materials, and geologic subject files.

North Carolina Geological Survey Staff Jeffrey C. Reid, Chief Geologist

Main Office-Archdale Building, 5th floor 512 N. Salisbury Street, Raleigh 27604 (919) 733-2423 Fax # - (919) 733-0900

Mailing Address, P. O. Box 27687 Raleigh, North Carolina 27611-7687 (919) 733-2423 Fax # - (919) 733-0900

e-mail:jeff_reid@mail.ehnr.state.nc.us

World Wide Web Address http://www.enr.state.nc.us/ENR/DLR/ncgeology/Default.htm

Richard M. Wooten, Senior Geologist Kathleen M. Farrell, Senior Geologist Allan G. Axon, Project Geologist Timothy (Tyler) W. Clark, Geologist Low-level Project Geologist, Vacant

Mary E. Watson, Project Geologist Tammy Hackler, Lead Secretary Paula Maynor, Secretary Michael A. Medina, Cartographic Technician Publication and Map Sales, Vacant

NCGS Sales Office and ESIC inquiries e-mail: ncs1440@interpath.com

Coastal Plain Office and Sample Library 4100-A Reedy Creek Road, Raleigh 27607-6411 (919) 733-7353 Fax # - (919) 715-3181 e-mail:ncs0527@interpath.com

Charles W. Hoffman, Coastal Plain Geologist-in-Charge John G. Nickerson, Project Geologist

Clayton Office - (919) 550-2347

e-mail:ncs1274@interpath.com P. Albert Carpenter III. Senior Geologist Robert

Robert II. Carpenter, Senior Geologist

We accept

Western Office 59 Woodfin Place. Asheville 28801 (828) 251-6208 ext. 216 Fax # - (828) 251-6098 e-mail:ballew@aro.chnr.state.nc.us

Carl E. Merschat, Mountain Geologist-in-Charge

1.4

1

Mark Carter, Project Geologist

STATE OF NORTH CAROLINA JAMES B. HUNT, JR., GOVERNOR

DEPARTMENT OF ENVIRONMENT AND NATURAL RESOURCES WAYNE MCDEVITT, SECRETARY

500 copies of this document were printed at a cost of \$189.00 or \$0.38 per copy North Carolina Department of Environment and Natural Resources



	PUBLICATION	Date	Author	Subject/Commodity	County/Region	Price
	BULLETINS				•	
97	The Sims pluton, Nash and Wilson Counties, North Carolina	1006	1 A Spage	C		
96	ocisine Strangraphic Francwork of the Inner Continental Shell: Mason Inlet to New Inlet NC	1004	Conduct 11. CC. D'	Sims granitoid		\$7.00
95	Geology of Basement Rocks Beneath the North Carolina Coastal Plain	1003	I awrence and Hoffmon	Bessinic Stratigraphy	Coastal Plain	\$15.00
*94	A Hydrogeochemical Atlas of North Carolina A Geochemical Atlas of North Carolina	1003	IC Paid	Basement rocks	Coastal Plain	\$15.00
*93	A Geochemical Atlas of North Carolina	1001	I C Paid	Hydrochemistry, NURE	State-wide	\$15.50
92			Hoffman and Callashar	Geochemistry, NURE	State-wide	\$26.50
						\$6.50
91	A Geologic Guide to North Carolina's State Parks	1000	DAG			
90	Geology of the Sandymush & Canton Quadrangles, N.C. (includes two 7.5' quad. geologic maps) Bull. 90 Sup Disc. of Geol. Non-suit. of U.S. DOE's SE-5 area for Disp. of High-layed Padigast Works	1909	P A Carpenter III (Editor)	. State Parks, recreational geol	State-wide	\$7.50
	Bull. 90 Sup Disc. of Geol. Non-suit of U.S. DOF's SE-5 area for Disp. of High lavel Padiaset Wester	1000	Werschat and Wiener	Blue Ridge, radioactive waste	Buncombe, Haywood, Mad	\$15.00
89	Fossil Collecting in North Carolina	1988	Merschat and Wiener	. Blue Ridge, radioactive waste	. Buncombe, Hay wood, Mad	\$3.00
88	Peat Deposits of North Carolina	1900	Carter, et al	. Fossil collecting	Coastal Plain	\$6.50
87	Peat Deposits of North Carolina Stratigraphy, Structure and Phosphate Deposits of the Pungo River Formation of N.C Geology and Mineral Resources of Wake Co., with geologic man(B & W) scale 1:100.000 (REPRINT)	1987	R L Ingram	. Peat	Coastal Plain	\$6.50
86	Geology and Mineral Resources of Wake Co. with geologic map(R, W) and a 1/00 000 (DEDDIATE)	1982	J A Miller	. Phosphate, stratigraphy, structure	. Coastal Plain	\$4.50
85	Geology and Mineral Resources of Wake Co., with geologic map(B & W), scale 1:100,000 (REPRINT) Buried Oyster Shell Resource Evaluation of the Eastern Region of the Albemarke Sound	19/9	J M Parker III	. Raleigh belt, Triassic sediments	Wake	\$10.00
84	Buried Oyster Shell Resource Evaluation of the Eastern Region of the Alemarte Sound	19/6	JL Sampair	Oyster shells, lime	Coast	\$3.00
83	Metallic Mineral Deposits of the Carolina Slate Belt, North Carolina	19/6	P A Carpenter III	. Gold, copper, lead, zinc, silver	Carolina slate belt	\$10.00
82	Geological Bibliography of N.C's Coastal Plain, Coastal Zone, and Continental Shelf Bibliography of North Carolina Geology (see Open File 90-2 for update)	19/5	Riggs and O'Connor	. Bibliography	Coastal Plain	OP
81	Bibliography of North Carolina Geology (see Open File 90-2 for update)	1975	W F Wilson	. Bibliography	State-wide	\$4.00
80	Geology and Mineral Resources of Orange County, North Carolina with geologic map, scale 1:62,500 Pyrophyllite Deposits in North Carolina	1968	Allen and Wilson	. Carolina slate belt	Orange	\$4.00
79	Pyrophyllite Deposits in North Carolina.	1967	J L Stuckey	. Pyrophyllite, Carolina slate belt	Piedmont	\$3.00
78	Description of the Pungo River Formation in Beaufort County, North Carolina Cretaceous Ostracoda from wells in Southeastern United States	1965	JO Kimrey	. Stratigraphy, phosphate	Beaufort	\$4.00
77	Cretaceous Ostracoda from wells in Southeastern United States	1964	P M Brown	Ostracodes, biostratigraphy	Coastal Plain	\$3.50
76	Anthophyllite asbestos in North Carolina	1964	S G Conrad, et al	Asbestos, ultramafic	Blue Ridge	\$3.50
75						\$4.00
74	Geology of the Albemarle Quadrangle, North Carolina.	1962	J F Conley	Carolina slate belt	Stanly	\$4.00
73	Crystalline Limestones of the Piedmont and Mountain Regions of North Carolina Geology and Ground Water Resources in the Greenville Area North Carolina	1960	S G Conrad	Limestone	Blue Ridge, Piedmont	\$4.00
72						
71	Well Logs from the Coastal Plain of North Carolina. Explanatory Text for Geologic Map of North Carolina (for 1958 state geologic map)	1958	P M Brown	Well logs	Coastal Plain	OP
70						\$3.00
69						
68	Ground-Water Resources in North Carolina	1954	H E LeGrand	Groundwater	State-wide	OP
67						OP
66						\$3.00
65						\$3.00
64						\$3.00
						\$3.00
63	by the oreand in the charlotte rited, inothin Carolina	1477	lefirand and Mundorff	Ground mater Charles A	P. I.	OP
62	reaspar Deposits of the Divison City District, North Carolina	1051	EN Company	E-11		\$3.00
61						\$3.00
60						\$3.00 OP
59						OP
58						State State State
57	billing billing billing billing billing billing bell (KEPKINI-1993)	1949	E C Van Horn, et al.	Barite	Cleveland Coston	\$3.00
	* The entire set (OF 93-1 to 93-34 and Bulletins 93 and 94) is available for \$150.00				Cicvelalid, Oastoli	\$5.00

* The entire set (OF 93-1 to 93-34 and Bulletins 93 and 94) is available for \$150.00 NURE Diskettes are \$25.00 with the purchase of the complete NURE set. (Diskettes are not sold separately.)

7.

1.4

	PUBLICATION	Date	Author	Subject/Commodity	County/Region	Price
	BULLETINS (continued)				County/Region	Frice
56		1	And the second second second			
55	Talc Deposits of the Murphy Marble Belt	1948	E C Van Horn	Talc	Cherokee, Graham, Macon.	\$3.00
54						
52						
51						
50						
49						
48						
47						
44						
43						
42						
41						
40				Olivine	Blue Ridge	\$5.50
38						
37	Gold Deposits in North Carolina	1936	H J Bryson			0
33						
32						
31						
29						
28		14/1	(H Cuighlin of al	. Limestone, Marl	Coastal Plain	0
27						
26	The Geology and Ore Deposits of the Virgilina District of Virginia and North Carolina	1917	F B Laney	C		
25						
22	The Cid Mining District, Davidson County, North Carolina (REPRINT-1995)	1910	J E Pogue	Gold, copper, lead, zinc, silver	Davidson	\$7.50
21						
19						
18						
14						
13						
12						
11	the subic mugnesium rocks of western routin Carolina	1846	VIANNE	Comundante	DI DI DI I	
10	Service and a service of the service	1807	Niltza and Wilkans	Cald	DI	
9						
3		1806	Nitzo and Llanna	Cald	DI DII DI I	
2						
1	Iron Ores of North Carolina	1893	H B C Nitze	Iron	State wide	0
	ECONOMIC PAPERS (This series is discontinued.)				State wilden	0
68	Mineral Industry of North Carolina from 1960 through 1967	1070	11 Stuckey	Mining industry		a gand
67	Mineral Industry of North Carolina from 1954 through 1959	1061	Stuckey and Conrad	Mining Industry	State-wide	\$3.00
66	The Mining Industry in North Carolina from 1946 through 1953	1055	Stuckey and Conrad	Mining Industry	State-wide	\$3.00
65	The Mining Industry in North Carolina from 1937 to 1945	1050	T C Murdoch		State-wide	\$3.00
64	The Mining Industry in North Carolina during 1929 to 1936	1027	U L D murdock.	Mining industry	State-wide	\$3.00
	The Mining Industry in North Carolina during 1927 and 1928	1931	n J Bryson	Mining industry	State-wide	0

Page 3

NCGS home page - http://www.enr.state.nc.us/ENR/DLR/ncgeology/Default.htm

	PUBLICATION	Date	Author	Subject/Commodity	County/Region	
	ECONOMIC PAPERS (continued)		The second second second	Subject Community	County/Region	Price
62	The Mineral Industry in North Carolina during 1926					
60	The Mineral Industry in North Carolina during 1926 The Mineral Industry in North Carolina for 1924 and 1925	1928	H J Bryson	Mining industry	State-wide	OP
59	The Mineral Industry in North Carolina for 1924 and 1925 Oil Bearing Shales of Deep River Valley	1927	H J Bryson	Mineral Industry	State-wide	OP
58	Oil Bearing Shales of Deep River Valley Oil Prospecting Well Near Havelock, North Carolina	1927	F C Vilbrandt	Oil shale, Deep River Valley	Chatham, Lee, Moore	\$3.00
55	Oil Prospecting Well Near Havelock, North Carolina. The Mineral Industry in North Carolina, 1918 to 1923, inclusive	1927	W C Mansfield	. Oil test well	Craven	OP
49	The Mineral Industry in North Carolina, 1918 to 1923, inclusive	1925	Drain and Stuckey	. Mining industry	State-wide	\$3.00
34	The Mining Industry in North Carolina during 1913 to 1917, inclusive	1919	J H Pratt and H M Berry	. Mining industry	State-wide	\$3.00
23	The Mining Industry in North Carolina during 1911 and 1912. The Mining Industry in North Carolina during 1908, 1909 and 1910	1914	J H Pratt	Mining industry	State-wide	OP
15	The Mining Industry in North Carolina during 1908, 1909 and 1910 The Mining Industry in North Carolina during 1907 and Mineral Waters	1911	J H Pratt and H M Berry	. Mining industry	State-wide	\$3.00
14	The Mining Industry in North Carolina during 1907 and Mineral Waters	1908	J H Pratt	Mining industry, mineral waters	State-wide	\$3.00
11	The Mining Industry in North Carolina during 1906	1907	J H Pratt	Mining industry	State-wide	OP
9	The Mining Industry in North Carolina during 1905. The Mining Industry in North Carolina during 1904.	1905	J H Pratt	Mining industry	State-wide	
8	The Mining Industry in North Carolina during 1904	1904	J H Pratt	. Mining industry	State-wide	OP
7	The Mining Industry in North Carolina during 1903 The Mining Industry in North Carolina during 1902.	1904	J H Pratt	. Mining industry	State-wide	\$3.00
6	The Mining Industry in North Carolina during 1902	1903	J H Pratt	. Mining industry	State-wide	OP
4	The Mining Industry in North Carolina during 1901. The Mining Industry in North Carolina during 1900.	1902	J H Pratt	. Mining industry	State-wide	OP
3	The Mining Industry in North Carolina during 1900 Talc and Pyrophyllite Deposits in North Carolina.	1901	J H Pratt	. Mining industry	State-wide	OP
	Talc and Pyrophyllite Deposits in North Carolina	1900	J H Pratt	Talc, pyrophyllite	Blue Ridge, Piedmont.	OP
	EDUCATIONAL SERIES				and the second second second	
4	North Carolina Geology and Mineral Resources: A Foundation for Progress Geology and Mineral Resources of North Carolina	1976	Wilson et al (rev. 1080)	Canada and and		
3	Geology and Mineral Resources of North Carolina. An Introduction to the Topography, Geology and Mineral Resources of North Carolina	1953	Stuckey and Steel	Concel geology	State-wide	OP
2	An Introduction to the Topography, Geology and Mineral Resources of North Carolina The Story of the Geologic Making of North Carolina	1952	Broadburst (rev 1075)	Concerd geology	State-wide	OP
1	The Story of the Geologic Making of North Carolina	1928	H I Brycon	Canaral geology	State-wide	OP
			TT 9 DT 9 SOIL	. General geology	State-wide	OP
	INFORMATION CIRCULARS					
30	Investigation of muscovite mica in greisen, Sims granitoid intrusive, Wilson Co., NC	. 1995	R H Carpenter, et al	Mica mineral resources	East of the Mark Mrs	
29	Gold in North Carolina	. 1993	P A Carpenter III	Gold	East. sit bit; Nash, Wilson	\$3.00
28						\$5.50
27						\$10.00
26						\$3.50
25						\$3.50
24						\$3.00
23						
22						\$3.00
21						\$3.00
20	The Feldspar Resources of North Carolina	1060	Pra Carpenter III	- Gold	State-wide	OP
19	Titanium Deposits in North Carolina	1064	I Williams	reidspar	Blue Ridge	\$3.00
18	The Force of Gravity at Selected Localities in North Carolina.	1063	V I Mone	Caracit	. State-wide	
17	Der fr Occurences in North Caronina	1062	W E Wilcon	Dand Land!		\$3.00
16	Mineral Localities of North Carolina	1050	LE Conley	Beryl, beryllium	Blue Ridge, Piedmont	OP
15	Lithium Resources of North Carolina	1056	S D Dreadbar	Mineral collecting, gem stones	State-wide	OP
14	Lithium Resources of North Carolina An Introduction to Radioactive Minerals in North Carolina	1936	S D Broadhurst	Lithium	State-wide	\$3.00
13	An Introduction to Radioactive Minerals in North Carolina	1933	R J Councill	. Radioactive minerals	. State-wide	OP
12	Petrography and Economic Aspects of the Misc. Commercial Rocks of N.C.	1933	R J Councill	. Building stone, crushed stone	Blue Ridge, Piedmont	\$3.00
	Commercial Rocks of the Carolina Slate Belt	. 1954	R J Councill	. Building stone, crushed stone	Piedmont, Carol.slate belt	\$3.00

Page 4

1. in

NCGS home page - http://www.enr.state.nc.us/ENR/DLR/ncgeology/Default.htm

	PUBLICATION	Date	Author	Subject/Commodity	County/Region	Price
	INFORMATION CIRCULARS (continued)					
11	High-Silica Sand Resources of North Carolina	1054	S D Broadhurst	III'-1		
10						\$3.00
9						OP
. 8						OP
7						OP
6						\$3.00
5						
4						\$3.00
3						OP
2	Production of Mica in North Carolina. Minerals for National DefenseNorth Carolina's Possible Contribution	1942	T G Murdock	Miss	Coastal Plain	OP
1	Minerals for National DefenseNorth Carolina's Possible Contribution	1940	T G Murdock	Minorala	Blue Ridge	OP
		. 1940	I G Muldock	Minerais	State-wide	OP
	REGIONAL GEOLOGY SERIES (This series is discontinued.)					
2	Geologic Map of Region G (Alamance, Caswell, Davidson, Guilford, Randolph, and Rockingham Cos)	1082	P A Corportor III	Carlasia	and the second second	1.50
1	Region J Geology: A Guide for N.C. Min. Res. Devel. & Land Use Planning w/geol. map, 1:250,000	1975	Wilson and Carpontos III	Geologic mapping, envir. geol	Region G, Piedmont	\$7.00
	Beer with the other		wison and Carpenter III	Geologic mapping, envir. geol	Region J, Piedmont	OP
	SPECIAL PUBLICATIONS (This series is discontinued.)				and the second	
8	Foraminiferal Biostratigraphy and Dep. Hist, of Middle Focene Rocks of the Coastal Plain of N.C.	1083	G D longe	Francisto da la desta		
7						\$7.00
6						
5						
4						
3						\$3.00
2						
1	Geology of the Chapel Hill Quadrangle, North Carolina	1065	Hope and Patterson III	Fossils, Triassic flora	Lee	\$3.00
		. 1903	v i Mann, et al	Geologic mapping	Orange, Chapel Hill quad	OP
	VOLUMES (This series is discontinued.)		ex desta a set a constant			
V	The Cretaceous Formations of North Carolina Parts 1 and 2. The Coastal Plain of North Carolina	1022	Charles I.B. dt			
III	Parts and 2. The Coastal Plain of North Carolina	1923	Stephenson and Rathburn.	Cretaceous formations	Coastal Plain	OP
1	Parts 1 and 2. The Coastal Plain of North Carolina.	1912	w B Clark, et al	Stratigraphy	Coastal Plain	OP
	Corundum and the Peridotites of Western North Carolina	. 1905	J H Pratt and J V Lewis	Corundum, peridotites	Blue Ridge, Piedmont	OP
	MISCELLANFOUS					
	Gold (pamphlet)	1000	NGG 1 1 15	service and the service services where the service		
	Gold (pamphlet)	1992	N C Geological Survey	Gold	State-wide	Free
						\$4.00
	Bran Brander i britagar of the Office States (posteare)	1991	Thelin and Pike	National Tongaranha	11.1. 1.0.	\$0.35
						\$50.00
	North Carolina: The Years Before Man, A Geologic History The Mineral Industry of North Carolina, 1994	1991	Beyer	Historical Geology	State-wide	\$35.00
						Free
						Free
100	ourde to occord and other ratural resources. Folins of finctest Along interstate 40 (namonier)	IUXU	N Cipological Survey	Dood quida	The faith faith a	Free
	built yo bup. Disc, of Ocol. Holl-suit. Of O S DOE'S SE-J area for DISD, of High-level Radioact Waste	IVXX	Merchat and Wioner	Dhug Didge redinesting meth	D	
	bimple bouguer orarity map of the Dairy nic-Dair River Dasin and vicinity in the WVA	IUX5	S S Johnson at al	Crowitz	D 11 1 0 1	
	Dunding Stones of North Calofina	1021	DA Corportor III	Duilding at	.	\$1.00
	much to surface and geophysical mapping 1075-1962, Fleiding Guidebooks, Groundwater Knis	1987	REnos	Man inday	Ctate wild-	\$2.00
	An Oceanographic Atlas of the Carolina Continental Margin	. 1971	I G Newton et al	Atlas	Continental margin	OP

Page 5

NCGS home page - http://www.enr.state.nc.us/ENR/DLR/ncgeology/Default.htm

PUBLICATION	Date	Author	Subject/Commodity	County/Region	1
MISCELLANEOUS (continued)		Contra Decembra de Contra de Co			
North Carolina: Its Geology and Mineral Resources	10/2				
North Carolina: Its Geology and Mineral Resources Ores of North Carolina, Chapter II of Volume II of the Geology of North Carolina	. 1965	JL Stuckey	. General geology	State-wide	
Ores of North Carolina, Chapter II of Volume II of the Geology of North Carolina	. 1887	W C Kerr and G B Hanna	. Gold, copper, lead, zinc, silver	State-wide	
The Minerals and Mineral Localities of N.C., Chapter I of Volume II of the Geology of N.C Report of the North Carolina Geological Survey: Phys. Geography. Resume' Economical Geology	. 1885	F A Genth and W C Kerr	. Mineral collecting	State-wide	
Report of the North Carolina Geological Survey: Phys. Geography, Resume', Economical Geology Report of the North Carolina Geological Survey.	1875	W C Kerr	. Mineral resources	State-wide	
Report of the North Carolina Geological Survey	1858	E Emmons	. General geology	State-wide	
Geological Report of the Midland Counties of North Carolina FIELD TRIP GUIDEBOOKS	. 1830	E Emmons	. General geology	State-wide	
S-97 Paleozoic structure, metamorphism and tectonics of the Blue Bidge of wastern Next Condition					
S-97 Paleozoic structure, metamorphism and tectonics of the Blue Ridge of western North Carolina	. 1997	Stewart, Adams & Trupe	Field trip guidebook	Blue Ridge	\$1
TRIBI: Triassic Basin Initiative Workshop and field trip in the Deep River Triassic basin, NC	. 1997	T W Clark (editor)	. Field trip guidebook	Deep River Triassic basin	\$1
 S-94 Geology & Field Trip Guide, Western Flank of the Raleigh Metamorphic Belt, North Carolina	1994	Stoddard and Blake (ed.'s)	Field trip guidebook	Eastern Piedmont	\$1
S-93 Studies of Inner Piedmont geology with a focus on the Columbus Promontory	. 1993	R D Hatcher and T L Davis	Field trip guidebook	Piedmont	\$1
A-92 Geologic Field Guides to North Carolina and Vicinity (Thirteen field trip guides for SE GSA Meeting) S-91 Studies of Precambrian and Paleozoic Stratigraphy in the Western Blue Ridge	. 1992	Dennison and Stewart (ed)	Field trip guidebook	State-wide	\$2
S-91 Studies of Precambrian and Paleozoic Stratigraphy in the Western Blue Ridge	. 1991	S A Kish (editor)	. Field trip guidebook	Blue Ridge	\$1
S-90 Geology of Grenville-Age Basement and Younger Cover Rocks in the West Central Blue Ridge, N.C.	1990	Merschat and Wiener	Field trip guidebook	Blue Ridge	5
G-90 Guidebook to the Geology of the central Blue Ridge of N.C. and the Spruce Pine Mining District	. 1990	Wiener and Merschat	Field trip guidebook	Blue Ridge	1
S-89 Campanian and Maastrichtian Depositional System of the Black Creek Group of the Carolinas	1989	J P Owens and N F Sohl	Field trip guidebook	Coastal Plain	-
S-88 Structure of the Sauratown Mountains Window, North Carolina	. 1988	Hatcher (editor)	Field trip guidebook	Piedmont	\$
S-83 Geologic Investigations in the Blue Ridge of Northwestern N.C. S-79 Field Trip Guidebook, Structural and Stratigraphic Framework for the Coastal Plain of N.C.	. 1983	S E Lewis	Field trip guidebook	Blue Ridge Piedmont	4
 Field Trip Guidebook, Structural and Stratigraphic Framework for the Coastal Plain of N.C. Field Guide to the Geology of the Durham Triassic Basin (REPRINT) 	. 1979	G R Baum, et al	. Field trip guidebook	Coastal Plain	
-77 Field Guide to the Geology of the Durham Triassic Basin (REPRINT).	1977	Bain and Harvey	. Field trip guidebook	Piedmont	
A-77 Field Guides for the GSA, Southeastern Section Meeting, Winston-Salem, N.C	1977	E R Burt (editor)	Field trip guidebook	Piedmont	
G-75 Field Guidebook to the Geol. of the Central Blue Ridge of N.C. and the Spruce Pine Mining Dist	. 1975	Wiener and Merschat	Field trip guidebook	Rive Ridge	
S-75 Guide to the Geology of the Blue Ridge South of the Great Smoky Mountains, N. C	. 1975	Kish, et al	Field trip guidebook	Rhe Didge	
5-70 Stratigraphy, Sedimentology and Economic Geology of Dan River Basin, N.C.	. 1970	P A Thaver, et al.	Field trip guidebook	Dockingham	
-67 Guide to the Geology of the Mt. Rogers Area, Virginia, North Carolina and Tennessee	. 1967	D W Rankin	Field trip guidebook	A sha	
S-66 Guidebook of Excursion in Cabarrus County, North Carolina.	. 1966	LeGrand and Bell	Field trip guidebook	Asne	
					in the second
A-59 Guidebook for Piedmont Field Trip, Featuring Metamorphic Facies in the Raleigh Area, N.C.	1050	Darker and Dreadhurst	Field trip guidebook	Blue Ridge	
A-55 Piedmont Field Trip, April 9, Southeastern Section Geological Society of America	1055	LL Stuckey and Confey	Field trip guidebook	Davidson, Stanly	
The second se	1933	J L Stuckey, et al	. Field trip guidebook	Piedmont	:
GEOLOGIC MAPS: GENERAL MAPS					
Postcard of Generalized Geologic Map of North Carolina 1991 5" x 7" Bulletin 95 map on poster paper	1004	NGGalacia			
Bulletin 95 map on poster paper	. 1994	N C Geological Survey	Geologic Map	State-wide	
Bulletin 95 map on poster paper	1993	Lawrence and Hoffman	. Geologic map	Coastal Plain	:
Geologic Map of Southwestern North Carolina Incl. Adj. SE Tenn. and Northern Ga; Scale 1:250,000 GEOLOGIC MAP OF NORTH CAROLINA, 1985, Scale 1:500,000; solor 66:44 incluses	. 1992	Wiener and Merschat	Geologic Map	Southwestern N. C	
					\$
Map of the VIRGILINA District; color 1 in = 1 mi	. 1917	F B Laney	Geologic man	Piedmont	-

	PUBLICATION	Date	Author	Subject/Commodity	County/Region	Price
GM-MR	S 7.5-MINUTE GEOLOGIC QUADRANGLE MAPS and MINERAL RESOURCE SUMMARIES		and a stange of a state		and the second second	
	Geologic Map and Mineral Resources Summary of the BARNARDSVILLE Ouad. N.C.	1993	C E Merschat	Geologic man	Buncomba Madison	\$10.00
220-NW	Ocologic wap and whiteral Resources Summary of the BALDWIN GAP Quad. N C	1083	MIRartholomouv	Carlania	4 4 414	\$3.00
133-NE	ocologic map and minicial resources summary of the PARNER Oliadrangle	1021	Morechat and Llala	Caslania	C1 1	\$3.00
LIT DL	Geologie wap and whitelat Resources Summary of the SHER WOOD Quadrangle. N.C.	1982	M I Rartholomew	Canlonio mun	Watara	\$3.00
103-112	Ocologic map and milicial Resources Summary of the ROSMAN Quadrangle, N.C.	1982	W Horton Ir	Ceologic man	Terrenterie	\$3.00
210-115	ocologic map and whiteral resources summary of the MARION NE 1/4 Quart N C	1981	Conley and Drummond	Coologiamon	M.D. II	\$3.00
17.7 1414	Coolding and Minicial Resources Summary of the SK (LAND) Quadrangle. N	1981	McDanial and Dabbach	Caalagia	15	\$3.00
107-51	Geologic map and Mineral Resources Summary of the PKEN HSS Quadrangle, N.C. (also Cowerta)	1980	R D Hatcher Ir	Contonia man		\$3.00
210 36	Geologic map and whiteral resources summary of the SE 1/4 MARION Quad., N.C.	1979	IS Whienant	Contonia man	Malland Date of 1	\$3.00
191-SE	Ocologic Map and Mineral Resources Summary of the MARS HILL Quadrangle, N.C.	1977	C E Merschat	Geologic man	Duncomba	\$3.00
130-1412	Ocologic map and minicial Resources Summary of the NOLAND CREEK Quadrangle	1975	D W Mohr	Geologic man	Casham Caula	\$3.00
202-NW	Geologic map and Mineral Resources Summary of the FRUITLAND Quad., N.C.	1973	Lemmon and Dunn	Geologic man	Duncombo Handanaa	
202-NE	Ocologic map and mineral Resources Summary of the BAT CAVE Quadrangle, N.C.	1973	Lemmon and Dunn	Geologic man	Duncomba Doll	\$3.00 \$3.00
201-SW	Ocologic map and mineral Resources Summary of the OTEEN Quadrangle, N.C.	1972	Nelson and Bundy	Geologic man	Duncomba	
201-SE	Geologic Map and Mineral Resources Summary of the BLACK MOUNTAIN Quad., N.C.	1972	I R Butler	Geologic map	Buncomba MaDawall	\$3.00
GMS	GEOLOGIC MAP SERIES					\$3.00
6	Geologic Map and Mineral Resources Summary of the Topton Quadrangle, North Carolina	1998	M P Aushum et al	Geologic man	Mason Chamber Class	
5	Actomagnetic Map of the Kaleign SO A bo-minute Quadrangie (1:100,000).	1996	R H Camenter compiler	Apromagnatic man Coonhusica	E Diad Jamas Canat DI	\$6.00
4	Simple bouguer Gravity Anomaly Map, Kaleign 30 X 60-Minute quadrangle	1996	D P Lawrence	Gravity man Coonhusias	E Diad Image Court DI	\$3.00
3	Miocene Geology of the Continental Shelf: Onslow Bay, North Carolina	1993	Snyder Hine Riggs Snyder	Mincene Goology	E. Pied., Inner Coast. Pl	\$3.00
2	Geology of the WINSTEAD 15 minute Quadrangle, North Carolina.	1975	W F Wilson	Geologic man	Cosmell Derson	\$4.00
1	Geology of the PILOT MOUNTAIN and PINNACLE Quadrangles, North Carolina	1060	Dunn and Wiegand	Geologic map	Caswell, Person	\$3.00
	NCGS OPEN-FILE REPORTS		Dunn and Wiegand	Geologic map	Stokes, Surry	\$3.00
98-4	Bedrock geologic map of the Clayton 7.5-minute quadrangle, Wake & Johnston Co, NC	1008	P A Corporter et al	Caplonia man	Water & Laboration	
98-3	Geology of the Green Level 7.5-minute quadrangle, Wake, Chatham & Durham Co., NC	1008	Mary E Watcon	Geologic map	wake & Jonnston	\$4.00
98-2	Bedrock geologic map of the Flowers 7.5-minute quadrangle, Johnston County, North Carolina	1008	P A Corportor at al	Castasia map	. wake, Chatham, Durham	\$5.00
98-1	Bedrock geologic map of the Selma 7.5-minute quadrangle, Johnston County, North Carolina	1008	P A Corportor et al	Castaria mar	Jonnston County	\$4.00
97-4	Stratigraphic and Heavy-Mineral Data Cont. Shelf Vibracores; Cape Fear Cuspate Foreland Reg., NC	1007	C W Hoffmon	Stratigraphy Heavy minerals	Jonnston County	\$4.00
97-3	Superconducting Super Collider: Appendix: Petrography and Photomicrographs	1007	H S Brown	Detrography, Heavy minerals	Continental Shell	\$20.00
97-2	Superconducting Super Collider: Location, Geology, and Road Log	1007	Wilson and Corportor	Coolean Coolean	Granv, Person, Durnam Co.	\$3.00
97-1	Permitted Active and Inactive Mining Operations in North Carolina as of November, 1996	1007	I C Deid et al	Mining	Granv, Person, Durham Co.	\$5.00
96-4	Map of surficial deposits, NE quarter of the Weaverville 7.5-minute quadrangle, NC (1:24,000)	1006		Castasis and Still I	State-wide	\$10.00
96-3	Bedrock geologic maps with fault and fracture data for portions of the Cokesbury & New Hill 7.5-minute	1004	Wester Clark & Davis	Geologic map, surficial deposits		\$4.00
	quadrangles, Deep River Triassic basin, NC	1990	woolen, Clark & Davis	Geologic map, fracture &	Deep River	Contraction of
96-2	Bedrock geol. of the Zebulon 7.5-min. qd., Frank., Johnst., Nash, & Wake Co., NC.(Scale 1:24,000)		DA Commente de la	fault data	Triassic basin	\$7.00
96-1	Bedrock geol. of Middlesex 7.5-min. qd., Frank., Johnst., Nash, & Wilson Co., NC.(Scale 1:24,000)	1990	P A Carpenter, et. al	. Geologic map	Frank, John., Nash, Wake	\$6.00
95-1	Potential feldsnar resources in North-Central North Carolina	1990	P A Carpenter, et. al	. Geologic map	Frank, John., Nash, Wils	\$6.00
94-4	Potential feldspar resources in North-Central North Carolina.	. 1995	R H Carpenter, et. al	Feldspar, Economic geology	North-Central Piedmont	\$3.00
94-3	Permitted Active & Inactive Mining Operations in NC as of June, 1994 (replaces 93-35)	1994	JC Reid, et. al	. Mining	State-wide	O
94-3	Geology of the Stancils Chapel 7.5-Min. Quad., Johnston, Nash, & Wilson Co., NC (Scale 1:24,000)	1994	P A Carpenter, et. al	. Geologic map	. Johnston, Nash, Wilson	\$5.00
	Mineralogy of Vibracore Heavy-Mineral Concentrates & Preliminary Stratigraphic Framework of the Southern Inner Continental Shelf of NC		A. S. Martin Market Market (1999) (1999)			\$3.50
94-1	Beneficiation Study of Continental Shelf Phosphorites, Onslow Bay, North Carolina	. 1994	R A Crowson, et.al	. Phosphorites	Onslow Bay	\$3.00
93-38	North Carolina Outer Banks beach nourishment sand resources study, First Interim Report: Shallow,		Contractor and Alexandre			
	high resolution seismic survey, offshore Nags Head area	1993	S W Snyder	. Seismic surveys, sand resources	Nags Head, Offshore	\$2.50
93-37	Heavy-mineral data for selected vibracores from the southern inner Continental Shelf of N. Carolina	. 1993	Nickerson, Li and Watson	Heavy minerals	Continental Shelf	\$3.50
93-36	Compilation of Analytical Data for Phosphate-rich Sediments in Onslow Bay, North Carolina	1002	C D Diana at al	Missing Co.1	0.1.0	\$6.00

	PUBLICATION	a destante a sur			
	TODERCATION	Date Author	Subject/Commodity	County/Region	Price
	NCGS OPEN-FILE REPORTS (continued)				
	* The entire set (OF 93-1 to 93-34 and Bulletins 93 and 94) is available for \$150.00	and the second se			
	NURE Diskettes are \$25.00 with the purchase of the complete NURE set. (Diskettes are not sold s	anarataly)			
93-35	Permitted Active & Inactive Mining Operations in NC as of June, 1993 (replaces 92-1)	1003 LC Daid at at			
*93-34	Listing of Concentrations of Variables of Stream Sediment, Stream Water, and Groundwater for the	1002 D Creater & D. 11	Mining	State-wide	OP
	Va. Beach, Currituck Sound, Manteo, Cape Hatteras 30 x 60 Minute Quadrangles -NURE Database	1993 K Carpenter & Reid		Currituck, Dare	\$2.50
*93-33	Listing of Concentrations of Variables of Stream Sediment, Stream Water, and Groundwater	1002 D Commenter & D. 14	34 Gr.H2O Sites, 0 Str.H2O sites		
	for the MOREHEAD CITY 30 x 60 Min. QuadNURE Database	1993 R Carpenter & Reid		Craven, Carteret, Pamlico	\$2.50
*93-32	Listing of Concentrations of Variables of Stream Sediment, Stream Water, and Groundwater	1002 0 0	68 Gr.H2O Sites, 0 Str.H2O sites		
(Revised and	for the BAYBORO 30 x 60 Minute Quadrangles -NURE Database	1993 R Carpenter & Reid		Beaufort, Crav., Hyde, Pam	\$2.50
+93-31	Listing of Concentrations of Variables of Stream Sediment, Stream Water, and Groundwater	1002 5 5	131 Gr H2O Sites, 0 Str.H2O sites		
	for the PLYMOUTH 30 x 60 Minute Quadrangles -NURE Database	1993 R Carpenter & Reid		Beau.,Bertie,Hyde,Martin,	\$2.50
+93-30	Listing of Concentrations of Variables of Stream Sediment, Stream Water, and Groundwater	1000 0 0 0 0 0 0 0	153 Gr.H2O Sites,0 Str.H2O sites	Tyrell, Washington	
	for the NORFOLK and ELIZABETH CITY 30 x 60 Minute Quadrangles -NURE Database	1993 R Carpenter & Reid		Bertie, Currituck, Camden,	\$3.50
*93-29	Listing of Concentrations of Variables of Stream Sediment Stream Water and Groundwater	1000 0 0	246 Gr.H2O Sites, 0 Str.H2O sites	Gates, Hertford	
	Listing of Concentrations of Variables of Stream Sediment, Stream Water, and Groundwater for the WILMINGTON and CAPE FEAR 30 x 60 Minute Quadrangles -NURE Database	1993 R Carpenter & Reid		Brunswick, New Hanover,	\$2.50
+93-28	Listing of Concentrations of Variables of Stream Sediment Stream With a set Concentrations		64 Gr.H2O Sites, 0 Str.H2O sites	Pender	
	Listing of Concentrations of Variables of Stream Sediment, Stream Water, and Groundwater for the NEW RIVER 30 x 60 Minute Quadrangles -NURE Database	1993 R Carpenter & Reid		Crav., Curr., Duplin,	\$3.50
*93-27	Listing of Concentrations of Variables of Stream Sediment, Stream Water, and Groundwater	1002 8 6	203 Gr.H2O Sites, 30 Str.H2O sites	Jones, Onslow, Pender	
	for the KINSTON 30 x 60 Minute Quadrangles -NURE Database	1993 R Carpenter & Reid			\$3.50
*93-26	Listing of Concentrations of Variables of Stream Sediment, Stream Water, and Groundwater	1002 0 0 0 0 0 0	287 Gr.H2O Sites, 22 Str.H2O sites	Jones, Lenoir, Pitt, Wayne	
	for the ROCKY MOUNT 30 x 60 Minute Quadrangles -NURE Database	1993 R Carpenter & Reid			\$3.50
*93-25	Listing of Concentrations of Variables of Stream Sediment Stream Water and Crown durate	1000 0 0 0 0 0 0	286 Gr.H2O Sites, 6 Str.H2O sites	Mart., Nash, Pitt, Wils., Wayne	
	Listing of Concentrations of Variables of Stream Sediment, Stream Water, and Groundwater for the EMPORIA and ROANOKE RAPIDS 30 x 60 Minute Quadrangles -NURE Database	1993 R Carpenter & Reid		Bert.,Edgcm.,Halif.,Hert.,	\$4.50
*03.24	Listing of Concentrations of Variables of Stream Sediment Stream Water and Council and	1000 0 0	324 Gr.H2O Sites, 0 Str.H2O sites	Mart., Nash, Northam., Warren	
15-24	Listing of Concentrations of Variables of Stream Sediment, Stream Water, and Groundwater for the WHITEVILLE and MYRTLE BEACH 30 x 60 Minute Quadrangles -NURE Database	1993 R Carpenter & Reid		Bladen, Brunswick,	\$3.50
+03.23	Listing of Concentrations of Variables of Stream Sediment Stream With the AG	and the second sec	270 Gr.H2O Sites, 0 Str.H2O sites	Columbus, Pender, Robeson	
15-25	Listing of Concentrations of Variables of Stream Sediment, Stream Water, and Groundwater for the ELIZABETHTOWN 30 x 60 Minute Quadrangles -NURE Database	1993 R Carpenter & Reid	173 Str. Sed. sites, 70 Supp.Sites	Bladen., Cumb., Duplin,	\$4.50
+03.22	Listing of Concentrations of Variables of Groups Gulling of Concentrations of Variables of Concentrations		334 Gr.H2O Sites, 70 Str.H2O sites	Pender, Robeson, Sampson	
73-22	Listing of Concentrations of Variables of Stream Sediment, Stream Water, and Groundwater	1993 R Carpenter & Reid		Cumb., Duplin, Harnett,	\$4.50
+02 21	for the FAYETTEVILLE 30 x 60 Minute Quadrangles -NURE Database	and the second	312 Gr.H2O Sites, 97 Str.H2O sites	Johnston, Sampson, Wayne	
93-21	Listing of Concentrations of Variables of Stream Sediment, Stream Water, and Groundwater	1993 R Carpenter & Reid		Chat., Dur., Frnkl., Harn., Lee	\$4.50
	Tor the KALEIOH JUX ou Minute Ouadrangles -NUKE Database		100 0 1100 0 0 0 0 0 0	Jones, Nash, Org., Wake, Wils., V	and the second second
+93-20	Listing of Concentrations of Variables of Stream Sediment, Stream Water, and Groundwater	1993 R Carpenter & Reid		Dur., Frnkl., Gran., Nash,	\$4.50
	TOT THE SOUTH BUSTON SUX OU MINUTE Quadrangles -NURE Database		ALL C. 1140 PL	Orange, Pers., Vance, Wake, Wa	
*93-19	Listing of Concentrations of Variables of Stream Sediment, Stream Water, and Groundwater	1993 R Carpenter & Reid	157 Str. Sed. sites, 89 Supp.Sites	Anson, Columbus, Hoke,	\$3.50
	TO THE LAUKINDUKG and FLUKENCE 30 X 60 Minute Quadrangles -NURE Database	the second second second second	220 0-1120 5%	Robeson, Richmond, Scotland	45.50
+93-18	Listing of Concentrations of Variables of Stream Sediment, Stream Water, and Groundwater	1993 R Carpenter & Reid		Anson, Col., Hoke, Harn	\$4.50
	IOF THE SUUTHERN PINES 30 x 60 Minute Quadrangles - NURE Database		100 CL 110 CL 100 CL 100 CL 100 CL	Lee, Montg., Moore, Rich., Scot.	
*93-17	Listing of Concentrations of Variables of Stream Sediment, Stream Water, and Groundwater	1993 R Carpenter & Reid		Alam., Chat., Guil., Lee,	\$4.50
	for the CHAPEL HILL 30 x 60 Minute Quadrangles -NURE Database		100 0-1100 01	Montg., Moore, Org., Rand.	4
*93-10	Listing of Concentrations of Variables of Stream Sediment, Stream Water, and Groundwater	1993 R Carpenter & Reid		Alam., Caswell, Guil.,	\$4.50
	for the DANVILLE and GREENSBORO 30 x 60 Minute Quadrangles -NURE Database		111 0-1120 64- 0.0-1120 1	Orange, Person, Rockingham	41.00
*93-15	Listing of Concentrations of Variables of Stream Sediment, Stream Water, and Groundwater	1993 R Carpenter & Reid.,		Anson,Union	\$2.50
	for the LANCASTER 30 x 60 Minute Quadrangles -NURE Database	and a state of the state of the state of the	51 C- U20 Ch 0 C- U20 h		\$2.50
*93-14	Listing of Concentrations of Variables of Stream Sediment, Stream Water, and Groundwater	1993 R Carpenter & Reid		Anson, Cabar., Gast., Linc.,	\$2.50
	for the CHARLOTTE 30 x 60 Minute Quadrangles -NURE Database		185 Gr.H2O Sites, 0 Str.H2O sites	Meck., Montg., Rich., Stan., Uni	\$3.50
		and the second second second second	100 01.1120 SHC3, 0 SU.1120 SHC5	Meek., Mong., Kich., Stah., Uni	on

NCGS home page - http://www.enr.state.nc.us/ENR/DLR/ncgeology/Default.htm

	PUBLICATION	Dat	to	Author				
			ic .	Author	5	ubject/Commodity	County/Region	Price
	NCGS OPEN-FILE REPORTS (d	continued)						
	The entire set (OF 93-1 to 93-34	and Bulletins 93 and 94) is available for \$150.00		A Standard				
+0	NUKE DISKelles are \$25.00 with t	a nurchase of the same late MITINE a cost of the	elv	1				
	gor concentrations of variab	cs of Sifcam Sediment Stream Water and Crowndawton	3	R Carpenter & R	aid a			
*0	for the SALISBURY 30 x 60 Minut	e Quadrangles -NURE Database		a curpenier & K		Str. Sed. sites, 292 Supp.Sites	Cataw., Davie, Davidson,	\$4.00
• 9.	5-12 Listing of Concentrations of Variabl	es of Stream Sediment, Stream Water, and Groundwater	3	R Corporter & D	aid th	5 Gr.H2O Sites, 0 Str.H2O sites	Ired.,Linc.,Rand.,Rowan	
*01	for the GALAX and WINSTON-SA	LEM 30 x 60 Minute Quadrangles -NURE Database		a carpenter de R	ciu	4 Str. Sed. sites, 414 Supp.Sites	Alleg., Davie, Fors., Guil.,	\$4.50
.9.	Joint Listing of Concentrations of Variab	es of Stream Sediment Stream Water and Communications	3 1	R Camenter & D	aid an	9 Gr.H2O Sites, 0 Str.H2O sites	Ire.,Rock.,Stokes,Surry,Wilke	es, Yad.
*01	for the GASTONIA 30 x 60 Minute	Quadrangles -NURE Database		carpener of R		3 Str. Sed. sites, 223 Supp.Sites	Cleveland, Gaston, Lincoln,.	\$3.50
.9.	3-10 Listing of Concentrations of Variabl	es of Stream Sediment, Stream Water, and Groundwater	1 1	Corportor & D.	13	2 Gr.H2O Sites, 0 Str.H2O sites	Polk,Rutherford	
+0	for the HICKORY 30 x 60 Minute (Quadrangles -NURE Database		a carpenier & K		0 Str. Sed. sites, 350 Supp.Sites	Alex., Avery, Burke, Cald.,	\$4.50
*9	93-9 Listing of Concentrations of Variabl	es of Stream Sediment, Stream Water, and Groundwater	3 1	Corportor & D.	18	Gr.H2() Sites, 0 Str.H2() sites	Cle., Ire., Linc., McDow., Ruth.	
+0	for the WYTHEVILLE and BOONE	30 x 60 Minute Quadrangles -NURE Database		a carpenter & R	eid 39	0 Str. Sed. sites, 389 Supp.Sites	Alex., Alleg., Ashe, Avery,	\$5.00
*9	³³⁻⁶ Listing of Concentrations of Variabl	es of Stream Sediment Stream Water and Groundwater	2 1	Companya d D	20	I Gr.H2O Sites, 0 Str.H2O sites	Caldwell, Wilkes, Watauga	
1	for the HENDERSONVILLE 30 x 6	0 Minute Quadrangles -NURE Database	5 1	arpenter & Re	eid 25	6 Str. Sed. sites, 19 Supp.Sites	Bunc., Henderson, Haywood	\$3.50
*9	3-7 Listing of Concentrations of Variable	es of Stream Sediment Stream Water and Groundwater			16	0 Gr.H2O Sites, 0 Str.H2() sites	Jack., Polk, Ruth., Transylv.	
	for the ASHEVILLE 30 x 60 Minute	Quadrangles -NURE Database	3 1	R Carpenter & Re	eid 35	5 Str. Sed. sites, 219 Supp.Sites	Avery, Bunc., Hay., McDow.	\$4.50
*9	93-6 Listing of Concentrations of Variabl	es of Stream Sediment Stream Water and Create days			24	8 Gr.H2O Sites, 0 Str.H2O sites	Madison, Mitchell, Yancey	
	for the JOHNSON CITY 30 x 60 Mi	nute Quadrangles -NURE Database	3 1	R Carpenter & Re	eid47	Str. Sed. sites, 43 Supp.Sites	Avery, Madison, Mitchell,	\$2.50
*9:	93-5 Listing of Concentrations of Variabl	es of Stream Sediment Stream Water and Groundwater			90	Gr.H2O Sites, 0 Str.H2O sites	Yancey	•=
	for the FONTANA LAKE and TOC	COA 30 x 60 Minute Quadrangles -NURE Database	3	R Carpenter & Re	eid 37	Str. Sed. sites, 5 Supp.Sites	Cherok., Clay, Graham, Hay.	\$3.50
*9:	93-4 Listing of Concentrations of Variable	es of Stream Sediment Stream Water and Groundwater			16	Gr.H2O Sites, 0 Str.H2O sites	Jack., Macon, Swain, Transylv.	4
	for the KNOXVILLE 30 x 60 Minut	e Ouadrangles -NURE Database 0 Ouadrangles -NURE Database	3 1	R Carpenter & Re	eid74	Str. Sed. sites, 0 Supp.Sites	Haywood, Jackson, Swain	\$2.50
*9.	93-3 Listing of Concentrations of Variable	es of Stream Sediment Stream Water and Groundwater		a Shaka in Ka	17	Gr.H2O Sites, 0 Str.H2O sites	San State I and States and	44
	for the CLEVELAND and DALTON	es of Stream Sediment, Stream Water, and Groundwater	3 1	R Carpenter & Re	eid51	Str. Sed. sites, 70 Supp.Sites	Cherokee	\$2.50
*93	3-2 Listing of Conc. (Gr. and Stream H2	() of Variables Which Equal or Errord Oct. Dentity		Spine 1	26	Gr.H2O Sites, 0 Str.H2O sites		42.00
	and pH and Conductivity Below the	0) of Variables Which Equal or Exceed 90th Percentile,)3 J	C Reid and R Ca	arpenter N	URE Database	State-wide	\$8.50
*93	3-1 Listing of Conc. (Stream Sediments)	of Variables Which Equal on Encoded Odd D		Contaction (1997)		Provide a construction of the second		\$0.30
	and pH and Conductivity Below the	of Variables Which Equal or Exceed 90th Percentile,	13 J	C Reid and R Ca	arpenter N	URE Database	State-wide	\$12.50
92	2-2 Mica: a listing of N C Geological St	our recentile in the NC Portion of the NURE Database		San Street St.			State wide	\$12.30
92	2-1 Permitted Active & Inactive Mining	Irvey mica mine files and a discussion of the mineral	2 S	Ballew	M	ica, mine locations	Rhue Ridge Diedmont	** 00
1.	1-3 Stratig, Framewk & Heavy-Min Re	Operations in N.C. as of May 1992	2 R	Reid and Davis	M	ining industry, permitted mines	State-wide	\$5.00
	I-2 Permitted Active & Inactive Mining	s. Potent Inner Cont. Shelf, Cape Fear Area, N. C.: 1st Prog. Rpt 1991 Operations in N.C. as of May 1991	I F	loffman, Gallagh	ner, Zarra St	ratigraphy, heavy minerals	Inner cont_shalf	O
	I-I The Dummitt-Palmer #1 coal-bed me	Operations in N.C. as of May 1991	R	Reid and Davis	M	ining industry, permitted mines	State wide	\$3.00
90	7 Bedrock Gool and Minarel Des of the	thane test well, Lee County, North Carolina	IF	loffman and Beu	telM	ethane gas	Log Triaggie heatin	OF
	0-5 Geologic Man of Sedimentary Denos	Powhatan 7.5-min. Quad., Johnston Co., N.C. (incl. text) 1:24,000 1990 its along the Fall Zone of Northhampton, Halifax, Nash Wilson Co., 1990) P	A Carpenter III.	Ge	ologic man	lobaston	\$3.00
90	Gool & Usern Minut E	its along the Fall Zone of Northhampton, Halifax, Nash, Wilson Co., 1990 ed. Dep. along Fall Zone (Northampton, Halifax, Nash, Wilson Co.) 1990) (Gallagher and Ho	ffman He	avy-minerals	(Next)	\$4.00
90	13 User Mineral Explor. of Se	ed. Dep. along Fall Zone (Northampton, Halifax, Nash, Wilson Co 1990 ed. Dep. along Fall Zone (Northampton, Halifax, Nash, Wilson Co.) 1990 Surficial Sediments on the Atlantic Continental Shelf of N.C.) (Gallagher and Ho	ffman He	avy-minerals	(Northampton, Halifax,	\$4.00
90.		Surficial Sediments on the Atlantic Continental Shelf of N.C) (irosz, et al	He	avy-minerals	Nash, Wilson)	\$2.50
	F-2 Alphabetical Listing of Theses and D	vissertations on North Carolina Geology (Revised 6/92, 4/95)) R	O Walton III		acos and discutation	Coastal Plain (Offshore)	\$4.00
90-	FI Review of Seismic Reflection Data fi	rom the N.C. Coastal Plain and adjacent Continental Shelf) [Zarra		cses and dissertations	State-wide	\$3.00
89-	Sequence Stratigraphy and Foraminif	eral Biostratigraphy, selected wells, Albermarle Embayment, N.C 1989 h Carolina in 1988) [.7arra		estrationaria	. Coastal Plain	\$3.00
89-	14 The MINERAL INDUSTRY of North	h Carolina in 1988		S Rureau of Min	Black Black	ostatigraphy	. Coastal Plain	\$6.00
89-	9-2 Geologic Map of the SOUTHWEST	DURHAM 7.5' Ouglangle North Caroling		5 Duicau OI MIII	ies MI	ning industry	. State-wide	\$3.00
89-	-1 Geologic Map of the SOUTHEAST I	NIRHAM 7 5' Quadrangle North Caroling		ionnan and Uan	lagner Ir	assic basin, geologic map	. Durham, Wake	\$3.00
	-2,f North Carolina Geological Survey Da	Itahase Mans, Sheet 6: Fastville & Mantas Ovalesala		ionnan and Gan	lagner I r	assic basin, geologic map	. Durham, Wake	\$3.00
88-2	2,e North Carolina Geological Survey Da	atabase Maps- Sheet 5: Beaufort 1° x 2° Quadrangle		lickerson and Ho	contran We	ell locations, database	35°-36°33'; 75°25'-76°	\$2.50
			NI O	ickerson and Ho	orrman We	ell locations, database	. 33°50'-35°; 76°-78°	\$2.50

* *

	PUBLICATION	Date	Author		Subject/Commodity	County/Region	D. J.
	NCGS OPEN-FILE REPORTS (continued)					County/Region	Price
88-2.d	North Carolina Geological Survey Database Mans, Sheet 4: Booky Manuel 18 - 28 Out 1						
88-2.c	North Carolina Geological Survey Database Maps- Sheet 4: Rocky Mount 1° x 2° Quadrangle North Carolina Geological Survey Database Maps- Sheet 3: Norfolk 1° x 2° Quadrangle	1988	Nickerson and I	Hoffman	. Well locations, database	Lat.35°-36°:Long.76°-78°	\$2.50
88-2,b	North Carolina Geological Survey Database Maps- Sheet 3: Norfolk 1° x 2° Quadrangle	. 1988	Nickerson and	Hoffman	. Well locations, database	. 36°-36°33': 76°-78°15'	\$2.50
88-2.a	North Carolina Geological Survey Database Maps - Sheet 2: Florence 1° x 2° Quadrangle North Carolina Geological Survey Database Maps - Sheet 1: Raleigh 1° x 2° Quadrangle	1988	Nickerson and I	Hoffman	. Well locations, database	. 33°50'-35°: 78°-80°20'	\$2.50
88-1	North Carolina Geological Survey Database Maps - Sheet 1: Raleigh 1° x 2° Quadrangle	1988	Nickerson and I	Hoffman	. Well locations, database	. Lat.35°-36°:Long.78°-80°	\$2.50
87-3	North Carolina Geological Survey Sample Repository of Core, Cuttings, and Well Logs Lithostratigraphic-Seismic Eval. of Hydrocarbon Potential, N.C. Coastal and Continental Margine	1988	Hoffman and N	ickerson	. Sample Repository	State-wide	\$1.50
87-2	Lithostratigraphic-Seismic Eval. of Hydrocarbon Potential, N.C. Coastal and Continental Margins	1987	CC Almy, Jr		Lithostratig., seismic eval	Coastal & Cont. Margins	\$25.00
87-1	Residual Bouguer Gravity Map of North Carolina and Vicinity. Simple Bouguer Gravity Map of North Carolina and Vicinity	1986	W W Black		. Gravity	. State-wide	\$4.50
81-5	Simple Bouguer Gravity Map of North Carolina and Vicinity	1986	W W Black		. Gravity	State-wide	\$4.50
81-4	Geologic Map of REGION J (Chatham, Durham, Johnston, Lee, Orange, & Wake Cos.) 1:125,000 Geologic Map of REGION H (Anson, Montgomery, Moore, & Richmond Cos.) (incl. text) 1:125,000.	1981	Wilson and Car	penter III	Region J, geologic map	Piedmont.	\$3.00
81-3	Geologic Map of REGION H (Anson, Montgomery, Moore, & Richmond Cos.) (incl. text) 1:125,000 Geology and Land Use, HALIFAX Co., Including Geologic Map of Halifax Co. (incl. text) 1:125,000	1981	E R Burt		Region H, geologic map	. Piedmont	\$2.50
81-2	Geology and Land Use, HALIFAX Co., Including Geologic Map of Halifax Co. (incl. text) 1:125,000 Geology & Land Use, CHATHAM Co., Including Geologic Map of Chatham Co. (incl. text) 1:125,000	1981	W F Wilson		. Geologic map, land use	Halifax	\$3.00
80-4	Geology & Land Use, CHATHAM Co., Including Geologic Map of Thamax Co. (incl. text) 1:125,000 Clays and Shales of the North Carolina Piedmont (includes map and text)	1981	W F Wilson		. Geologic map, land use	Chatham County	NA
80-3	Clays and Shales of the North Carolina Piedmont (includes map and text) Protraction Diagram: North Carolina Submerged Land Leases	1980	E P Allen and K	K Liles	Clays and shales	Piedmont	\$25.00
80-2	Protraction Diagram: North Carolina Submerged Land Leases	. 1980			. Submerged lands, leases	Coastal Plain	\$5.00
80-1	Geologic Map of REGION K (Franklin, Granville, Person, Vance, & Warren Co.) incl. text, 1:125,000 North Carolina's bay lakes, the "Carolina Bays": and undate on their origin and character (dep(t))	. 1980	R McDaniel		. Geologic map	Piedmont	\$5.00
79-3	North Carolina's bay lakes, the "Carolina Bays": and update on their origin and character (draft)	. 1980	FL Beyer		. Carolina Bays	Coastal Plain	\$1.50
79-2	Geologic Map of NASH County, scale 1:125,000	1979	Wilson and Spe	nce	. Geologic map	Nash	\$1.50
79-1	Geology of WILSON County, including geologic map of Wilson County (includes text) 1:125,000 Geological and Geophysical Evaluation of the Graingers Basin for Triassic Sediments	1979	W F Wilson		. Geologic map	Wilson	\$4.00
78-1	Geological and Geophysical Evaluation of the Graingers Basin for Trassic Sediments	1979	J L Sampair		Graingers basin	. Coastal Plain	\$6.00
76-1	Roadless Area Review and Evaluation (RARE II): Mineral Resources	1978	L S Wiener		. Rare II, mineral resources	Blue Ridge	\$5.00
75-1							\$2.50
73-1							\$2.00
67-1							\$15.00
58-2							\$1.50
43-1							\$6.00
43-1	Report on the development of industries in North Carolina (The Brassert Report, 1943) USGS OPEN-FILE REPORTS	. 1943	H A Brassert an	d Co	Coal, iron	Blue Ridge, Piedmont	\$11.00
94-629			and the second second second				\$11.00
92-429	Geologic map of the Clarksville and Tungsten 7.5-minute quadrangles, Virginia & North Carolina	1994	J D Peper, et al.		Geologic map	Piedmont	\$6.00
92-396	Whole-rk. & trace-element analyses of some Al-rich gneiss and schist from the Blue Ridge, NC & GA	1992	FG Lesure				\$1.50
92-269		. 1992	Grosz, et al				\$4.00
90-417	Geologic map of the Falls Lake-Wake Forest area, North-Central N.C. (1pl., 1:24,000; 9 p. text) Provisional geologic map of the Snow Camp, Saxanahaw area, North Carolina	1992	Horton, et al		. Geologic map	Wake Franklin Granville	\$8.50
80-229	Provisional geologic map of the Snow Camp, Saxapahaw area, North Carolina. Preliminary Aeromagnetic Map of the Charlotte 1x2 Degree Quadrangle N.C. S.C.	. 1990	Schmidt, et al		. Geologic map, gold	Alamance, Chatham	\$5.00
78-765	Preliminary Aeromagnetic Map of the Charlotte 1x2 Degree Quadrangle, N.C., S.C., Aerorad. Map of SOUTHEASTERN NORTH CAROLINA (1 pt 1:250.000)	. 1980	Daniels and Zie	tz	Aeromagnetic map	Piedmont	\$4.00
78-764							\$4.00
78-762							\$3.00
78-759							\$2.00
78-758							\$2.50
77-722							\$2.50
77-206							\$2.50
77-206							\$2.50
77-206							\$3.00
77-205							\$1.50
77-205							\$1.50
							\$2.50
77-205	Aeromag. Maps of SOUTH-CENTRAL NORTH CAROLINA (1 pl., 1:250,000; composite)	1977	U S Geological	Survey	Aeromagnetic map	Piedmont & Coastal Pln	\$2.50

1.4

1°-2 -4

NCGS home page - http://www.enr.state.nc.us/ENR/DLR/ncgeology/Default.htm

Page 10

	PUBLICATION					
		Date	Author	Subject/Commodity	County/Region	Price
	USGS OPEN-FILE REPORTS (continued)					The
77-193	Aerorad. Maps of NORTH-CENTRAL NORTH CAROLINA (4 pt 1:250 000)	077				
77-193	Aerorad. Maps of NORTH-CENTRAL NORTH CAROLINA (4 pl., 1:250,000)	911	U S Geological Survey	Aeroradiometric map	Piedmont*	\$2.50
77-193	Aerorad, Maps of NORTH-CENTRAL NORTH CAPOLINIA (1 -1 -1.250.000	~	o s ocological Survey	Aeroradiometric map	Piedmont *	\$1.50
77-192	Aeromag. Maps of NORTH-CENTRAL NORTH CAPOLINIA (4 -1		o o ocological Survey	Aeroradiometric map	Piedmont	\$2.50
77-192	Acromag, Maps of NORTH-CENTRAL NORTH CAPOLINA (2) -1 -1 (2 500)		o o ocological Survey	Aeromagnetic map	Piedmont *	\$2.50
76-816	Aerorad. Map of Parts of the ROCKY MOUNT and BEAUEODT 1:2 Developed to 1 100 to	,,,	o 5 Geological Survey	Aeromagnetic map	Piedmont *	\$1.50
76-816	Aerorad, Man of Parts of the BOCKY MOUNT and DEALIEODEL AD	10	o b ocological Sulvey	Aeroradiometric man	Coactal Plain *	\$2.50
76-815	Aeromag, Map of Parts of the ROCKY MT and REALIEODT 1-2 December 1	-10	o o ocological Survey	Aeroradiometric map	Coastal Plain *	\$1.50
76-815	Aeromag. Map of Parts of the ROCKY MT. and BEAUFORT 1x2 Degree Quads. (8 pl., 1:62,500)	976	U S Geological Survey	Aeromagnetic map	Coastal Plain *	\$2.50
76-534	Aeromae, Map of Part of WINSTON SALEM 1/2 Dea Oright MC Winston (8 pl., 1:62,500)	976	U S Geological Survey	Aeromagnetic map	Coastal Plain *	
76-181	Aeromag. Map of Part of WINSTON-SALEM 1x2 Deg. Quad., N.C., Va., Tenn. (1 pl., 1:125,000)	976	U S Geological Survey	Aeromagnetic map	Piedmont	\$1.50
75-400	Aeromag. Maps of Parts of GEORGIA, SOUTH CAROL., and NORTH CAROL.(13 pl., 1:250,000)	976	U S Geological Survey	. Aeromagnetic map	Coastal Plain Diadmont *	\$6.00
74-29	Aerorad. Maps of Part of GEORGIA, SOUTH CAROL., and NORTH CAROL.(13 pl., 1:250,000)	975	U S Geological Survey	. Aeroradiometric man	Coastal Plain, Picumont	\$2.50
74-29	Aeromag. Map of Parts of the GREENSBORO and RALEIGH 1x2 Degree Quad. (1 pl., 1:125,000)	974	U S Geological Survey	. Aeromagnetic man	Piedmont	\$2.50
74-0124	Aeromag. Map of Parts of the GREENSBORO and RALEIGH 1x2 Degree Quad. (1 pl., 1:125,000)	974	U S Geological Survey	Acromagnetic map	Diadmont	\$5.00
66-140	Map Showing Sample Coll. Sta. and Gold Analyses in and Near the SHUFORD GOLD MINE	974	Whitlow and Windolph	Gold analyses Shuford Mine	Cotouba	\$1.50
	Aeromagnetic Map of the Southern Part of the KNOXVILLE Quad., N.C., S.C., and TN (1:125,000)	966	U S Geological Survey	Aeromagnetic man	Plus Didas	\$3.00
	GEOLOGIC NOTES			and and a map	blue Kluge	\$8.00
100	Farth Science Requires Child for Teachanny fit to too t					
2	Earth Science Resource Guide for Teachers as of July 1994	994	Watson & Bumgarner	Resource Guide	State wide	
이번, 귀엽, 성	Investigating the Miocene Geology of the NC Continental Shelf Exercises for Grades 9-12	994	Louden, Stanfill, Watson	Miocene Educational Exercises	Continental Shalf	\$1.00
3	(designed to accompany Geologic Map Series #3: Miocene Geology of the Continental Shelf, page 7)		Property Mathematics	Bucatonal Excicises	Continental Shell	\$1.50
4	Materials from the Earth- Rock & Mineral Products from the Asheville-Buncombe Co. Area	995	NCGS	Mineral Resources	Burnster G	
5	A Listing of North Carolina Minerals	995	Wiener & Ballew	Minerals	State will	Free
	Geology of Yancey County	997	Merschat	Geologic Man and text	Vanaam Ca	Free
	LISCS DUBLICATIONS ON NODEL CARDON DOLLARS		den en el competence	· · · · · · · · · · · · · · · · · · ·	Talleey Co	Free
MAPS	USGS PUBLICATIONS ON NORTH CAROLINA GEOLOGY		한 사람은 소비가 물건물건이 많			
1-654	Capitalia Manufatha Kanan III. O ta ta ta ta ta ta ta					
1-384	Geologic Map of the Knoxville Quadrangle, North Carolina, Tennessee, and South Carolina	71	Hadley & Nelson	Geologic man	Disc Dia Maria	이 같은 가슴이 가지?
	Geologic Map of the Shelby Quadrangle, North Carolina (Scale 1:62,000)	963	Overstreet, et al	Geologic map	Diadage Mountains	\$4.00
I-709-B				Geologic map	Piedmont	\$4.00
				Geologic map	Inner Pied., Blue Ridge	\$4.00
1-000		075	Stromauist & Sundelius	Geologic man	Inner Pied., Piedmont	\$4.00
				Geologic map	Piedmont	\$6.00
1-1082	Interpret. Geol. Map of Bedrock, Mt. Pleasant Quad., Cabarrus & Stanley Cos. NC (Scale 1:48,000)	78	Sundelius & Stromonist	Geologia man		
				Geologic map		\$4.00
				Geologic map	Piedmont	\$4.00
				Aeromagnetic Map	. Piedmont	\$4.00
				Aeromagnetic Map	Piedmont	\$4.00
				Geologic map	Piedmont	\$4.00
				Geologic maps	Piedmont	\$4.00
				Gold, Mineral Resources	Piedmont	\$4.00
1 1400				Geologic map	Piedmont, Randolph Co	\$4.00
				Geologic map	Piedmont	\$4.00
I-1948-A		07 .	James P. Owens	Geologic map	Coastal Plain	\$4.00
I-1948-A I-2471						
I-1948-A I-2471 GQ-242	Geology of the Lenoir Ouadrangle, North Carolina (Scale 1:62 500)	96 1	Peper, Clark, & Kanahele	Geologic map	Piedmont	\$4.00
I-1948-A I-2471 GQ-242	Geologic Map of the Clarksville South and Tungsten 7.5-minute quadrangles, Virginia and NC	96 1	Peper, Clark, & Kanahele	Geologic map	Piedmont Blue Ridge Blue Ridge Mountains	

Page 11

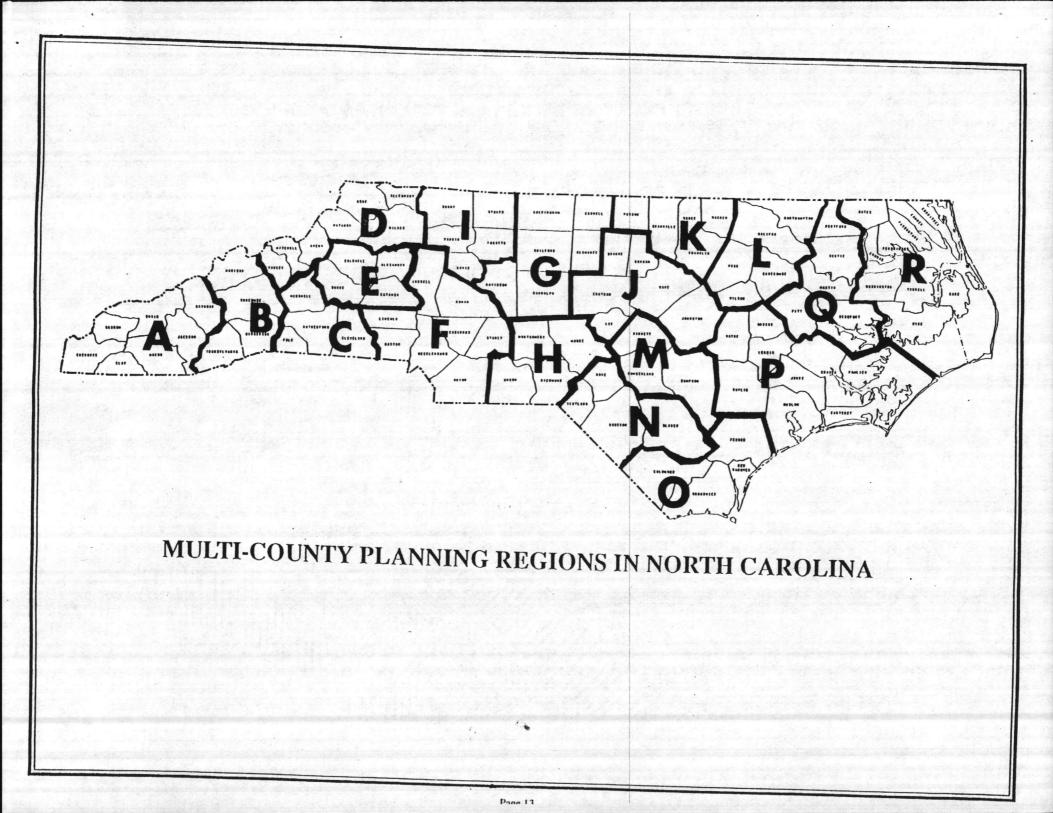
NCGS home page - http://www.enr.state.nc.us/ENR/DLR/ncgeology/Default.htm

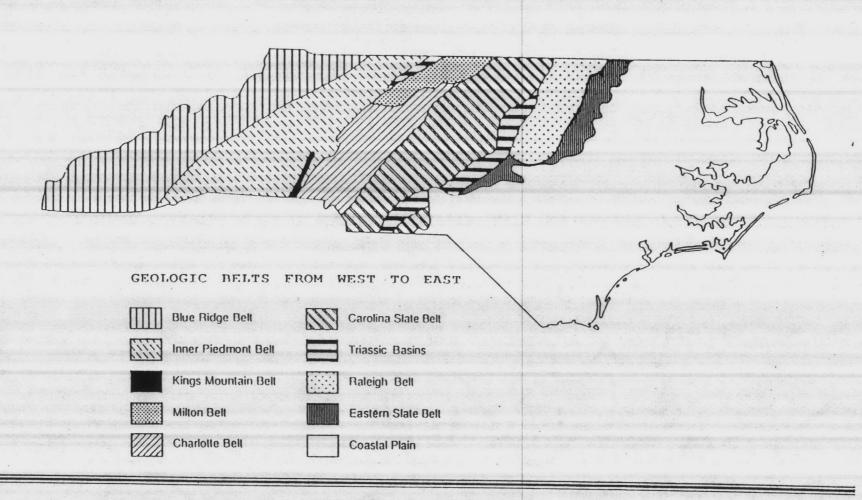
	PUBLICATION	Date	Author	Subject/Commodity	Count III 1	
	LIGOS BUBY LO UNIONS ON NOTIFIC STREET			Subject Commonly	County/Region	Price
MAPS	USGS PUBLICATIONS ON NORTH CAROLINA GEOLOGY		and the second			
	Conferma of the Line III Contact to the state of the second secon		and a state of the second second			
CO 973	Geology of the Linville Quadrangle, North Carolina (Scale 1:62,500)	1965	Bruce Bryant	Geologic map	Blue Ridge Mountains	\$4.00
CD 591	Geologic Map of the Denton Quadrangle, North Carolina (Scale 162,500)	1971	Stromquist, et. al	Geologic map	Piedmont	\$4.00
CD 749	Aeromagnetic Map of the Mt. Pleasant, Salisbury, Denton, Albemarle (Scale 1:62,500) Aeromagnetic Map of the Winstead Quadrangle, North Carolina (Scale 1:62,500).	1966	Henderson & Gilbert	. Aeromagnetic	Western Piedmont	
CP 740	Aeromagnetic Map of the Winstead Quadrangle, North Carolina (Scale 1:62,500)	1971	U.S. Geological Survey	Aeromagnetic	Piedmont	\$4.00
CD 059	Aeromagnetic Map of the Roxboro Quadrangle, North Carolina (Scale 1:62,500) Aeromagnetic Map of North Carolina: in color (Scale 1:1 000 000)	1971	U.S. Geological Survey	Aeromagnetic	Piedmont	\$4.00
ME-140	Aeromagnetic Map of North Carolina: in color (Scale 1:1,000,000)	1984	Zietz, Riggle, & Gilbert	Aeromagnetic	State-wide	\$4.00
ME 170	Carolina Trough Structure Contour Map (Scale 1:1,000,000)	1982	Paull & Dillon	Trough Structure	NC/SC Coast & Offshore	\$4.00
						\$4.00
ME-1986	Seismicity map of the State of North Carolina.	1987	Reagor, et. al	Seismicity	State-wide	\$1.50
HA.331	Geologic Map of the Bracey 7.5-minute Quadrangle, VA & NC (Scale 1:24,000) Floods on the Little Buffalo Creek at West Jefferson, North Carolina	1996	Paul E. Sacks	Geologic map	Piedmont	\$4.00
HA.3/3	Floods on the Little Buffalo Creek at West Jefferson, North Carolina.	1969	William J. Haire	Hydrologic Investigations	Blue Ridge Mountains	\$4.00
HA_130						\$4.00
HA-540	Chemical Quality of Water in Streams of North Carolina	1971	Wilder & Slack	Hydrologic Investigations	State-wide	\$4.00
Drofond	Groundwater Resources of the Cape Hatteras National Seashore, North Carolina	1975	M. D. Winner, Jr	Hydrologic Investigations	Coastal Plain	\$4.00
			and the second			
PP246	Geology of the Deep River Coal Field	1955	Reinemund 1	Geologia Engrationa		
PP1462		1989	Gair. Editor	Mineral Pasouroos	Deep River	\$11.25
B1979	Bedrock Geology and Mineral Resources of the Knoxville 1° X 2° Quadrangle, TN, NC & SC	1992	Robinson, et. al	Geologic Map, Mineral Resources	Rive Ridge	\$9.00
	AUDIO-VISUAL MATERIALS				one Mage	\$9.00
	Muddy Water: Its More Dengerous Than You Think (VIIC tare for several and the second		an or which has been a surgery of the second second			
	Muddy Water: Its More Dangerous Than You Think (VHS tape for general audiences; 10 min.)	1988	Dept. of EHNR	Film; Erosion	State-wide	**
	It Comes from a Mine (VHS tape for Jr. High audience; 13 min.)	1987	Dept. of EHNR	Film, Slides, Mining	State-wide	**
	The State Library of North Carolina		· · · · · · · · · · · · · · · · · · ·			
	Audiovisual Services Branch		Mentipaper contractor and population of			
energi anter	1811 Capital Blvd.		administration of the second se			
	Raleigh, N.C. 27635					
	Phone: 919-733-4376 Fax: 919-733-6910					
	To borrow these materials, contact your public library or college library. The library will order of		competenced of an end of			
	or the second se	directly I	or you.			
Publicat	ons of the American Association of State Geologists					
	1) Association of American State Geologists, "The State Geologists Journal" Annual Publication. Price	. \$10.00				
	2) Association of American State Geologists, "Fact Book." Price - \$15.00	c - \$10.00	in the state of the state of			
	3) Socolow, Arthur A., Editor. The State Geological Surveys: A History. Association of American St	tata Goole	with Turneloune Alabam	1000 100 51 100 00		
Please no	te in each case that these may be ordered from:	ale Ocult	gists, Tuscaloosa, Aladama	a, 1988. 499 pages. Price - \$20.00		
	John P. Bluemle		and the second second			
	North Dakota Geological Survey					
	600 East Boulevard Ave.					
	Bismarck, ND 58505-0840					
	North Courts Bartin to the state		and the state of the state of the			
	North Carolina Board For Licensing of Geologists		States of the states			
	Robert M. Upton		Capital State State State			
	P. O. Box 41225, Raleigh, North Carolina 27629					
	(919) 850-1598					
		1				
			Strange and the strange of the straight of the			

Page 12

4

NCGS home page - http://www.enr.state.nc.us/ENR/DLR/ncgeology/Default.htm





GEOLOGICAL SURVEY SECTION

The Geological Survey Section examines, surveys and maps the geology, mineral resources, and topography of the state to encourage the wise conservation and use of these resources by industry, commerce, agriculture and government agencies for the general welfare of the citizens of North Carolina.

The section conducts basic and applied research projects in environmental geology, mineral resource exploration and systematic geologic mapping. Services include identifying rock and mineral samples submitted by citizens and providing consulting services and specially prepared reports to agencies that need geological information.

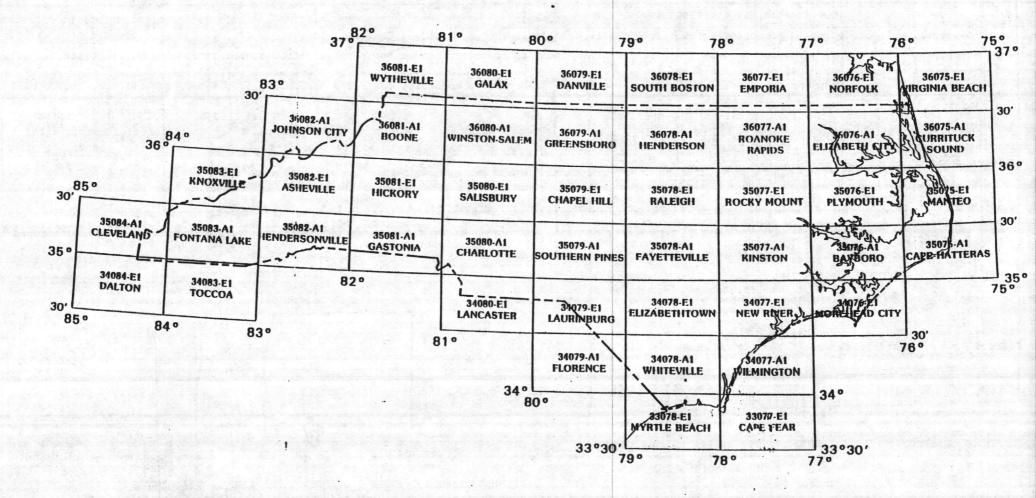
The Geological Survey Section publishes Bulletins, Economic Papers, Information Circulars, Educational Series, Geologic Maps and Special Publications. For a list of publications or more information about the section contact the Geological Survey Section, Division of Land Resources, at P.O. Box 27687, Raleigh, North Carolina 27611-7687, or call (919) 733-2423.

Pape 14

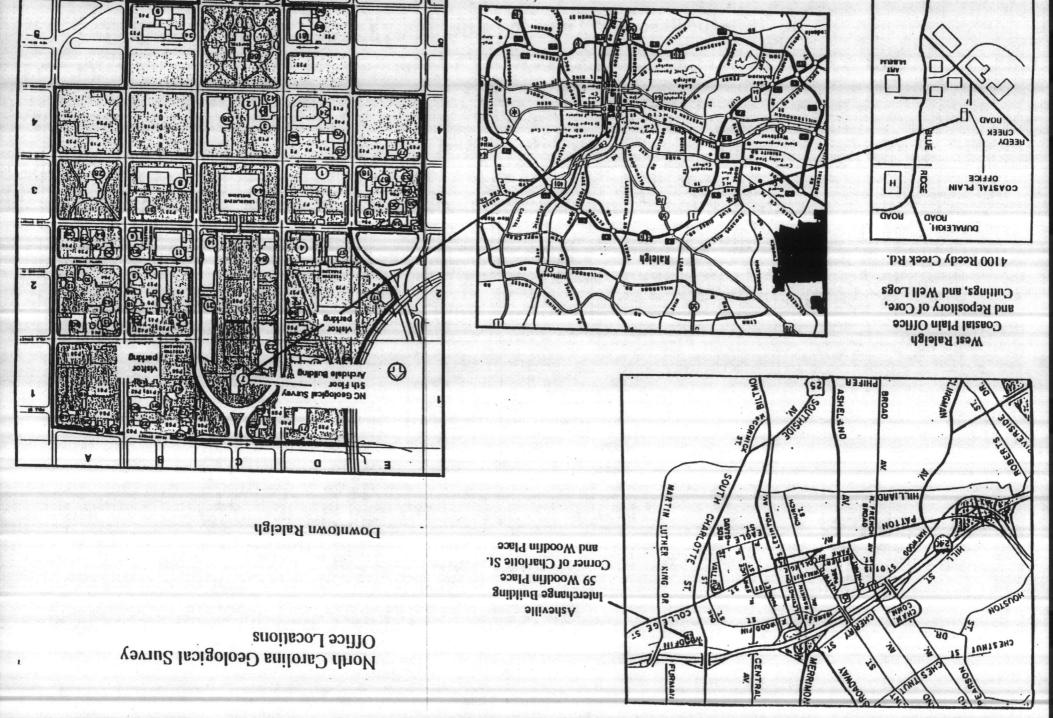
Jeffrey C. Reid Chief Geologist

30 X 60 MINUTE SERIES 1:100 000 SCALE

Open-File Reports 93-3 through 93-34 refer to the maps shown here.



1.1



91 aged

101.40

MYDE

YAE'

8

יסי

9

a

E


SERIES	NO.	TITLE OF PUBLICATION	Price Ea.	Qıy	TOTAL	NAME
			the second second second			
						ADDRESS
1-2-2						ZIP
						THANK YOU FOR YOUR ORDER
						RETURN TO: NORTH CAROLINA
	Sec.	6% N.C. Sales Tax (N.C. Residents Only)		5	P.O. BOX 27687
REPAY	MENT REQU	JIRED- U. S. DOLLARS ONLY MAKE CHECKS PAYABLE TO: NORTH C	Total	- Mil		RALEIGH, N.C. 27611 (919) 733-2423 Fax # (919) 733-0900

PUBLICATION ORDER FORM - NORTH CAROLINA GEOLOGICAL SURVEY

PUBLICATION ORDER FORM - NORTH CAROLINA GEOLOGICAL SURVEY


SERIES	No.	TITLE OF PUBLICATION	Price Ea.	Qıy	TOTAL	NAME
1.1					Carl Star	
			a talan sa a sa ta			
11.5			an a		en de la composition de la composition La composition de la c	ADDRESS
	- Landard - State					ZIP
-2029						THANK YOU FOR YOUR ORDER
			la construction a construction a construction a const			RETURN TO: NORTH CAROLINA
6% N.C. Sales Tax (N.C. Residents Only)						GEOLOGICAL SURVEY P.O. BOX 27687
PAYN	MENT REQU	IRED- U. S. DOLLARS ONLY	Tota	1		RALEIGH, N.C. 27611 (919) 733-2423
REPAYN	MENT REQU	IRED- U. S. DOLLARS ONLY	🐪 Tota			

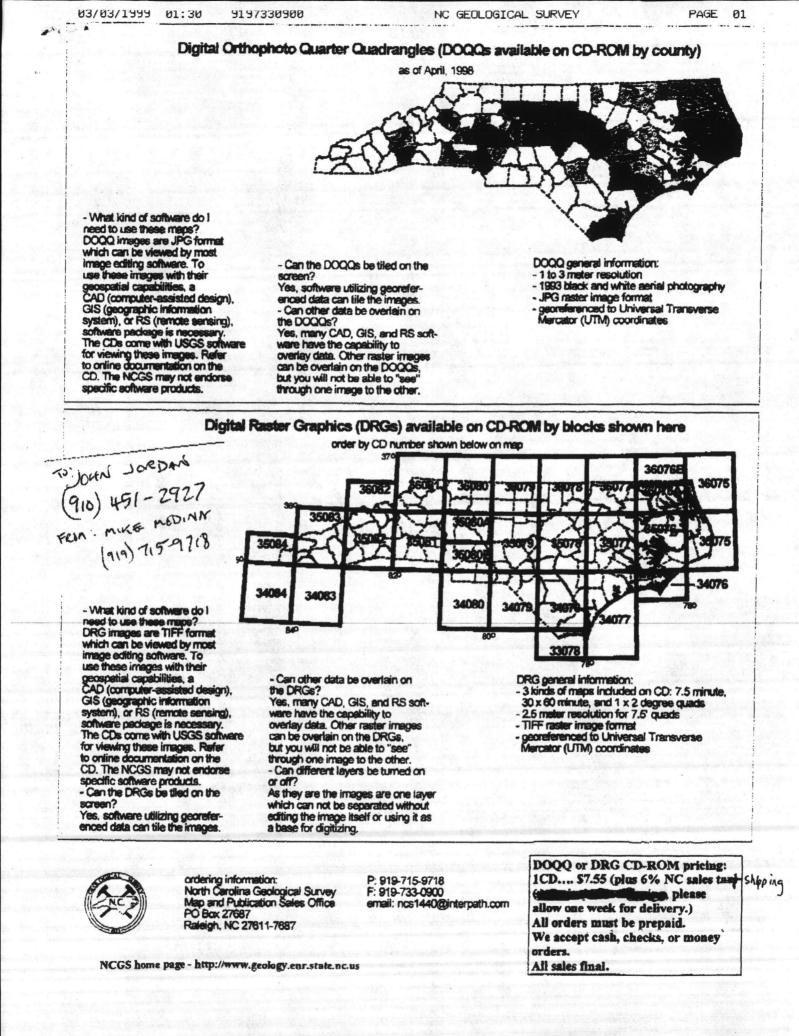
MAKE CHECKS PAYABLE TO: NORTH CAROLINA GEOLOGICAL SURVEY




TOPOGRAPHIC MAP NAME	Map Scale	Qty	Price Ea.	TOTAL	NAME
					ADDDESS
The second s	<u> 1981 (j. 1987)</u>			9 1	ADDRESS
					ZIP
					THANK YOU FOR YOUR ORDEI
					RETURN TO:
6% N.C. Sale	The Children in				NORTH CAROLINA GEOLOGICAL SURVE
PREPAYMENT REQUIRED- U. S. DOLLARS ONLY	es Tax (N.C. Resid		H	an an an comh	P.O. BOX 27687 RALEIGH, N.C. 27611
THE THE REQUIRED- U.S. DULLARS ONLY		5111	pping		(919) 733-2423
AKE CHECKS PAYABLE TO: NORTH CAROLINA GROUPS			Total	Sec. Sec.	and the second
OPOGRAPHIC MAP ORDER FORM - NORTH CAI			6	URVEY	
		LOG	6	URVEY TOTAL	NAME
POGRAPHIC MAP ORDER FORM - NORTH CAI	ROLINA GEO	LOG	SICAL S		NAME
POGRAPHIC MAP ORDER FORM - NORTH CAI	ROLINA GEO	LOG	SICAL S		NAME
PPOGRAPHIC MAP ORDER FORM - NORTH CAI	ROLINA GEO	LOG	SICAL S		ADDRESS
POGRAPHIC MAP ORDER FORM - NORTH CAI	ROLINA GEO	LOG	SICAL S		ADDRESS
PPOGRAPHIC MAP ORDER FORM - NORTH CAI	ROLINA GEO	LOG	SICAL S		ADDRESS
DPOGRAPHIC MAP ORDER FORM - NORTH CAI	ROLINA GEO	LOG	SICAL S		ADDRESS ZIP THANK YOU FOR YOUR ORDER RETURN TO:
DPOGRAPHIC MAP ORDER FORM - NORTH CAN TOPOGRAPHIC MAP NAME	ROLINA GEO Map Scale	Qiy	SICAL S		ADDRESS ZIP THANK YOU FOR YOUR ORDER RETURN TO: NORTH CAROLINA
DPOGRAPHIC MAP ORDER FORM - NORTH CAN TOPOGRAPHIC MAP NAME	ROLINA GEO	Qiy	SICAL S		ADDRESS ZIP THANK YOU FOR YOUR ORDER RETURN TO: NORTH CAROLINA GEOLOGICAL SURVE P.O. BOX 27687
	ROLINA GEO Map Scale	Qiy	SICAL S		ADDRESS ZIP THANK YOU FOR YOUR ORDER RETURN TO: NORTH CAROLINA GEOLOGICAL SURVE

TOPOGRAPHIC MAP ORDER FORM - NORTH CAROLINA GEOLOGICAL SURVEY








ALAMANCE BRUNSWICK BUNCOMBE CABARRUS CALDWELL CAMDEN CATAWBA CHATHAM CHOWAN CLEVELAND CRAVEN CUMBERLAND CURRITUCK DARE DAVIDSON


DUPLIN DURHAM FORSYTH GASTON GATES GUILFORD HALIFAX HENDERSON HERTFORD HYDE IREDELL JOHNSTON LEE LENOIR MECKLENBURG


NEW HANOVER NORTHAMPTON ONSLOW ORANGE PASQUOTANK PERQUIMANS PIIT RANDOLPH ROWAN TYRRELL VANCE WAKE WASHINGTON WAYNE WILSON

DIGITAL RASTER GRAPHICS (DRG'S) AVAILABLE FOR NORTH CAROLINA

BLOCK		1:100,000 SCALE QUADRANGLES	STATES COVERED
35079 35080A 35080B 35081 35082 35083 35084 34076 33077/34077 34078 1 34079	CURRITUCK SOUND NORFOLK EAST NORFOLK EAST NORFOLK WEST GREENSBORO EAST GREENSBORO WEST WINSTON-SALEM EAST WINSTON-SALEM WEST JOHNSON CITY MANTEO ROCKY MOUNT EAST ROCKY MOUNT WEST RALEIGH EAST RALEIGH EAST CHARLOTTE EAST CHARLOTTE EAST CHARLOTTE WEST CHARLOTTE WEST CHARLOTTE WEST CHARLOTTE WEST CHATTANOOGA BEAUFORT GEORGETOWN & BEAUFORT FLORENCE EAST FLORENCE WEST SPARTANBURG	CURRITUCK SOUND & VA BEACH ELIZABETH CITY NORFOLK ROANOKE RAPIDS & EMPORIA HENDERSON & SOUTH BOSTON GREENSBORO & DANVILLE WINSTON-SALEM & GALAX BOONE & WYTHEVILLE JOHNSON CITY CAPE HATTERAS & MANTEO BAYBORO & PLYMOUTH KINSTON & ROCKY MOUNT FAYETTEVILLE & RALEIGH CHAPEL HILL & SOUTHERN PINES SALISBURY CHARLOTTE HICKORY & GASTONIA ASHEVILLE & HENDERSONVILLE KNOXVILLE & FONTANA LAKE CLEVELAND MOREHEAD CITY CAPE FEAR, WILMINGTON & NEW R. WHITEVILLE & ELIZABETHTOWN FLORENCE & LAURINBURG	BY 1:250,000 SCALE NC, VA NC, VA NC, VA NC, VA NC, VA NC, VA NC, VA, TN NC, VA, TN NC NC NC NC NC NC NC NC NC N
34083 (34084 . F	GREENVILLE ROME GEORGETOWN	CAMDEN & LANCASTER COMMERCE & TOCCOA CARTERSVILLE & DALTON MYRTLE BEACH	NC, SC NC, SC, GA NC, GA, AL, TN NC, SC







To Our Valued Customers:

In 1916, when Andrew Gunnar Hagstrom opened the doors to his Nassau Street drafting shop, cars were a novelty, the suburbs were a sprinkling of small towns, and expressways were not even a dream.

From the beginning, Mr. Hagstrom earned a reputation for reliability and accuracy. Unfortunately, many potential customers could not find his office in the maze of lower Manhattan streets. To help them, he drew a small map.


That first map was an innovation: The blocks were smaller, the streets wider, with transportation lines and addresses clearly indicated. In short, it was a map

designed to help people get around. Mr. Hagstrom's first maps were given away to advertise his business, but soon they were being sold by area newsdealers and stationery stores. Thus the Hagstrom Map Company was born.

Mr. Hagstrom was passionate about the quality of his maps. It was said that he knew by heart every avenue, street, road, drive, and alley in the 303 square miles of New York City. His personal commitment to excellence set his maps and his map company apart.

The past 75 years have been rewarding. Hagstrom currently publishes more than 200 maps and atlases and is widely recognized as the premier map publisher in the Northeast. Among the keys to





our success have been our concentration on quality, innovation, and responsiveness to the needs of our customers. All our efforts are focused on publishing accurate, authoritative, easy-to-use maps in an array of styles to satisfy diverse needs.

Yet Mr. Hagstrom's vision still guides this company 75 years later. Through all the vicissitudes of business, economic, and social changes, the same standards still apply. Our staff blends the skills of dedicated craftspeople with the enthusiasm of true map lovers to produce the very best products possible. Researchers, draftspeople, artists, photographers, editors, and printers work hand in hand to ensure a quality product at a realistic price. Our mounting and framing specialists, customer service representatives, sales executives, and shipping agents make certain that the service level matches the product quality level.


It is a significant achievement for a business to survive and prosper for 75 years. And we are proud of our achievement. But we are not satisfied. We want to make travel easier and safer. We expect the next 75 years will witness changes as great as the past 75 years At Hagstrom, we look forward to

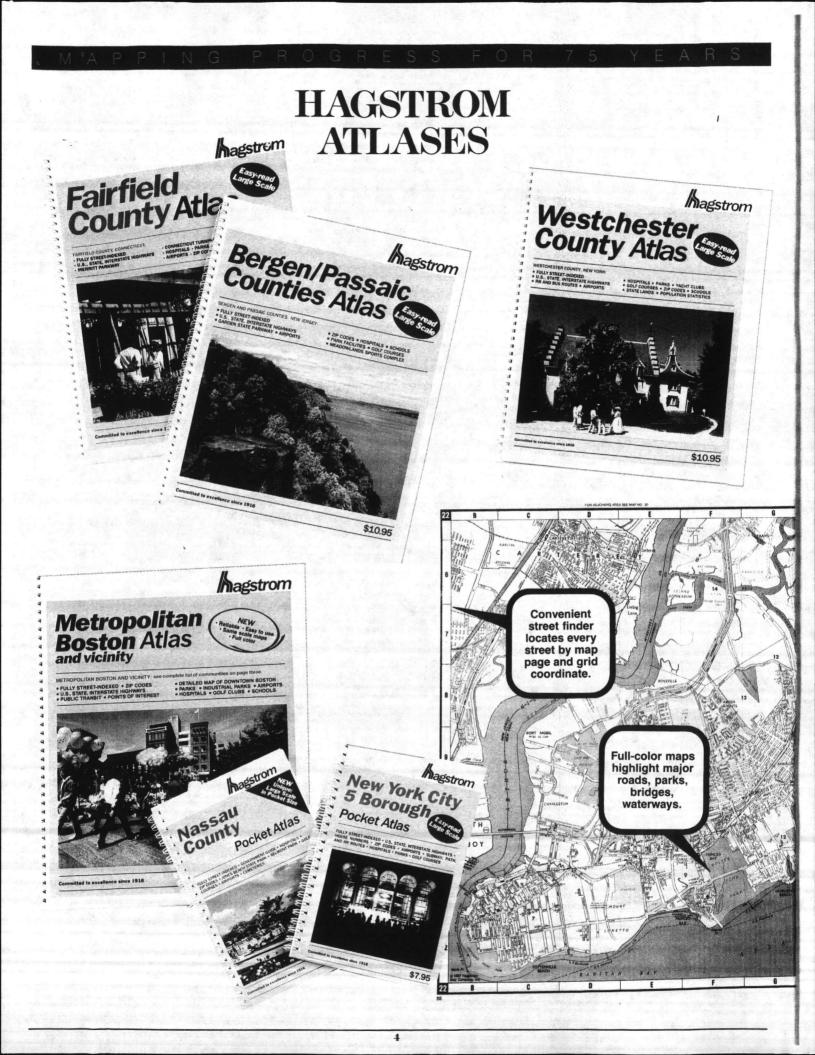
Strant Do


Stuart Dolgins Executive Vice President

mapping these changes for you.









AGSTROM HAS BEEN PUBLISHING atlases for more than 5 decades. From the first, their innovative features and high quality standards made them consumer favorites.

Today's Hagstrom Atlases may look different from our first atlases, but they are still the quality leaders. Our atlases contain the finest, most up-to-date maps available. And we continue to be the leaders in developing innovative forms to aid our customers.

LAMINATED ATLASES: Added durability for those who give their atlases especially hard use. POCKET ATLASES: A convenient new size. LARGE-SCALE ATLASES: The ultimate in readability, whether you are on the road, at home, or in the office.

NEW YORK ATLASES

Bergen/Rockland Bergen/Rockland Laminated Nassau County Nassau County Laminated Nassau County Pocket New York City (5 Boro) New York City (5 Boro) Laminated New York City (5 Boro) Pocket Orange County Putnam/Dutchess Suffolk County Suffolk County Laminated Eastern Suffolk Pocket Western Suffolk Pocket Westchester County Westchester County Laminated

CONNECTICUT ATLASES

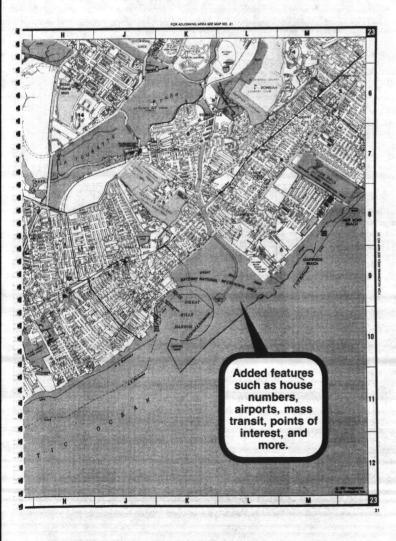
Fairfield County Fairfield County Laminated Hartford County New Haven County New Haven County Laminated


NEW JERSEY ATLASES

Bergen/Passaic Bergen/Passaic Laminated Bergen/Rockland Bergen/Rockland Laminated Mercer County Middlesex County Middlesex County Laminated Monmouth County Monmouth County Laminated Morris/Somerset Morris/Somerset Laminated Ocean County Passaic County Union/Hudson/ Essex Union/Hudson/ Essex Laminated

BOSTON ATLASES


Metropolitan Boston & Vicinity City of Boston Pocket

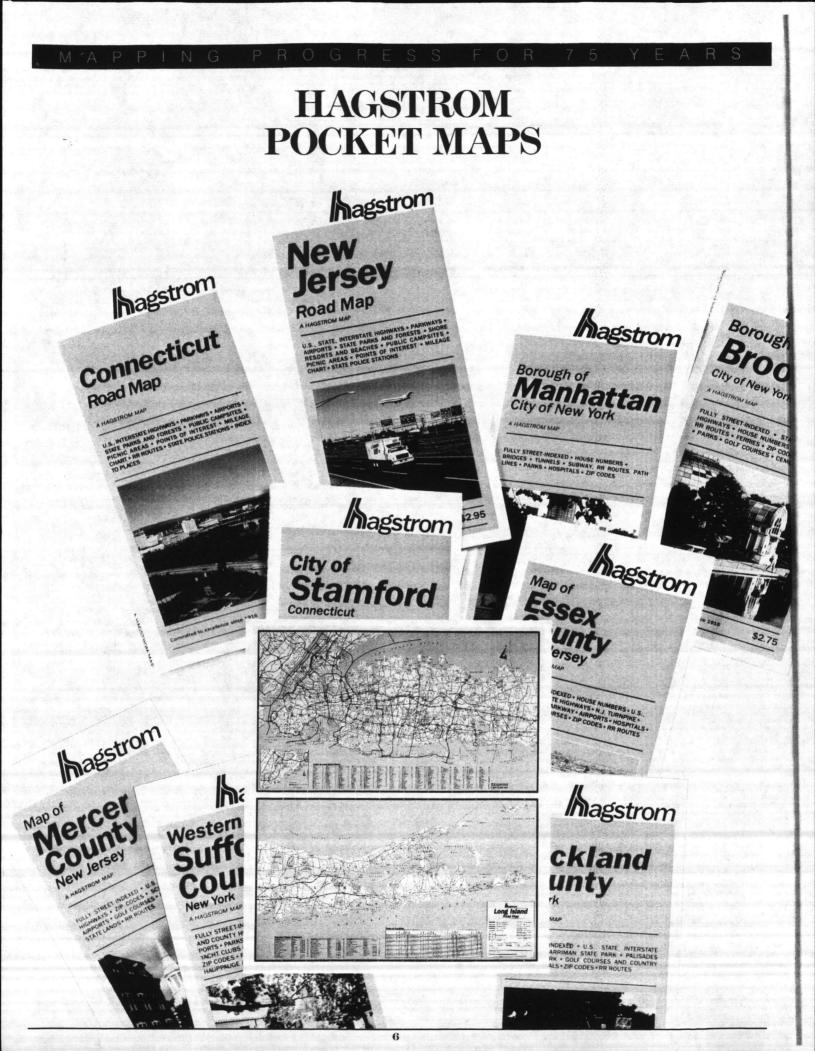





NEW YORK CITY TAXI AND LIMOUSINE DRIVERS GUIDE Second Edition The most comprehensive rece ence of its kind for polession of pleasure drivers. Dovides street address locator and a betical listings of hotels, resta fants, museums, clubs, and more plus lots more information and way in and around tew York City. 16 pages of fullcolor maps.









ONCE UPON A TIME, Hagstrom Pocket Maps were black and white; clear and easy to read, but not very attractive.

G

Today's pocket maps are still easy to read. But now they are published in beautiful full color. We use the color to highlight major roads, parks, bodies of water, malls, airports, and other important features. And our pleasing style attracts shoppers and stimulates purchases.

Hagstrom Pocket Maps feature attractive, durable covers. So whether the maps are carried in pocket, purse or briefcase, or left in the car, the map is always in good condition when it's needed.





NEW YORK POCKET MAPS

Bronx Brooklyn **Dutchess County** Long Island Road Lower Manhattan Manhattan (NYC) Midtown Manhattan Nassau County NYC 5-in-1 Souvenir **Orange County** Putnam County Queens **Rockland County** Staten Island Eastern Suffolk County Western Suffolk County Westchester County (Lower) Westchester County (Upper) 50 Mile Radius (from NYC) 75 Mile Radius (from NYC)

CONNECTICUT POCKET MAPS

Bridgeport Connecticut Road Fairfield County (Lower) Fairfield County (Upper) Hartford (Greater) Litchfield County Stamford Westport/Fairfield/Weston/Wilton

NEW JERSEY POCKET MAPS

Bergen County Essex County Hudson County Hunterdon County Jersey City Mercer County Middlesex County Monmouth County Morris County Newark New Jersey Road New Jersey Road, Northern New Jersey Road, Southern Ocean County Passaic County Somerset County Sussex County Union County

CITY POCKET MAPS

Greater Buffalo Philadelphia/Camden Philadelphia Center City Greater Rochester

STREETMATE® by Hagstrom

The newest Hagstrom brand. Offers all the quality of a traditional Hagstrom map in an economy priced line. These maps fit anywhere, from countertop displays to purse or pocket.

Bronx Brooklyn Manhattan Manhattan Bus Routes Metro New York Nassau County Norwalk/Darien/ New Canaan NYC Subways Queens Staten Island United States Eastern U.S. Westchester County (Lower) Westchester County (Upper) World

QUICK & EASY POCKET MAPS

A unique concept in pocket maps. Quick & Easy is laminated with clear mylar to withstand hard use. Special accordion fold means users are just a quick flip from their destination. It's also exceptionally easy to fold! Manhattan Central Boston/Cambridge

Westchester County Roads


SMARTMAP

An ingenious concept. With just a flip of the wrist, SmartMap pops up to reveal a full-size map. It's a bit of hightech map making that's fascinating, fun, and full of sales potential. Designed for tourists and business travelers—it's the perfect trip memento.

Boston New York Chicago Orlando Miami Washington, D.C.



7



STATE ROAD ATLASES

Created with the latest computer technology.


WHETHER YOU'RE GOING around the corner or across the state, our new state atlases will show you the way. The atlases feature accurate, up-to-date maps that show all interstates, expressways, parkways, through routes, and major local roads.

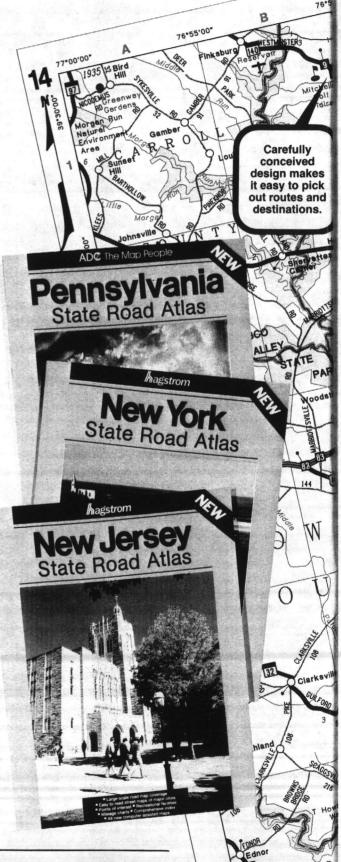
Maps are large scale for easy reading, whether you're at home planning a trip or you're cruising down the highway. The large scale also allows the inclusion of plenty of added information. You'll find points of interest, parks, scenic routes, and much more. Maps contain a level of information not possible on conventionally-scaled road maps.


Like all Hagstrom atlases, the maps in these new atlases are continuous from page to page, so it's easy to follow your route on long trips. And our comprehensive index makes it simple to locate your destination.

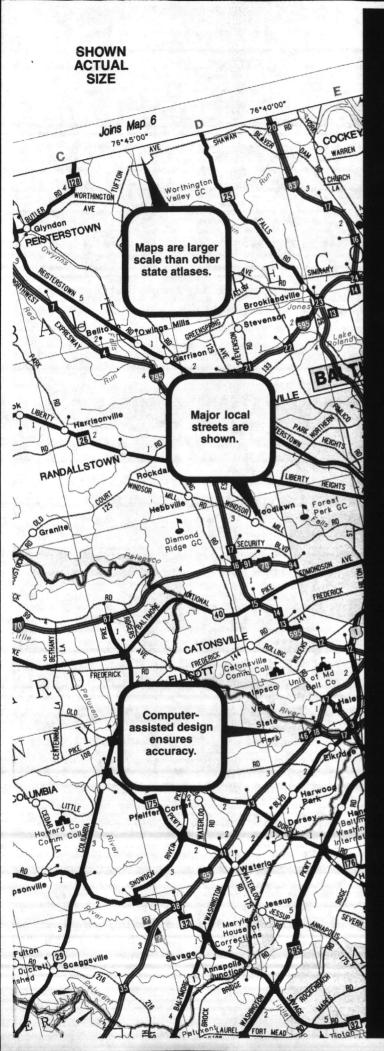
The atlases also offer carefully prepared introductions. These focus attention on points of particular interest within the states, tourist destinations, and more.


New York • New Jersey Pennsylvania • Maryland-Delaware











THE UNITED STATES ROAD ATLAS, Including Canada and Mexico

The United States Road Atlas is designed to move. Its convenient size makes it easy to display in stores; easy to handle on the road. Inside, the atlas is packed with large-scale, clear, accurate maps. Maps of major metro areas and guides to scenic routes and tourist destinations are also included. It's a combination that makes the United States Road Atlas the fastest growing atlas on the road.

Approximately 242 pages, perfect bound, 81/2" × 11"

THE TRUCKERS ATLAS


The only atlas recommended by the American Trucking Association. From the clearest, most accurate state and metroarea maps to precise reference information, the Truckers Atlas is everything professional drivers need to keep a big rig rolling. The atlas includes details for all U.S. interstates, state highways, through routes, as well as many back roads and city streets. Approximately 516 pages, spiral bound, $8\frac{1}{2}$ " $\times 11$ "

THE CITY TO CITY ATLAS

The first atlas designed specifically for the traveling professional. It offers maps of practically all the U.S. cities where business awaits. 68 detailed city center maps. 163 metropolitan area maps. Plus road maps of all 50 states;

Canada, and Mexico. It provides all the detail necessary to pinpoint hotel locations, conference centers, or restaurants. And its compact "briefcase" size makes it easy to carry on the road.

Approximately 352 pages, spiral bound, $8\frac{1}{2}$ " \times 11"



WALL MAPS • ROLLED MAPS



FULL SIZE: 46"×64"

HAGSTROM LAMINATED WALL MAPS

For Office, Home, School

Full-color, large-format street and road maps. These practical, attractive maps have a place in a wide variety of settings.

 \cap

Police and fire departments, taxi and limousine services, trucking companies, and emergency medical services and ambulance dispatchers all rely on Hagstrom Wall Maps. Businesses use Hagstrom Wall Maps to designate sales territories and plan distribution routes. And schools use Hagstrom Wall Maps to teach students about local geography.

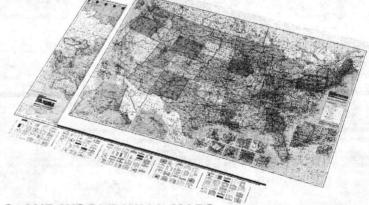
These beautiful maps contain an incredible amount of information. They include hospitals, schools, parks, historic sites, and points of interest. But the main focus of these maps is the road network. The maps feature the same attention to detail and accuracy that make our pocket maps and street atlases the unmatched best-sellers.

All maps are laminated on both sides with clear mylar. A variety of mounting styles are available. See order form for complete details.

Bronx Brooklyn Long Island Road Manhattan Queens Staten Island 5-Boro Nassau County Northern New Jersey Southern New Jersey Western Suffolk County Westchester County 50-Mile Radius (from NYC) 75-Mile Radius (from NYC)

FULL-COLOR POLITICAL WALL MAPS






U.S. AND WORLD WALL MAPS

Our most popular wall maps. These are beautiful, full-color maps that show political boundaries, capitals and major cities. Maps are giant 50" \times 38".


Available in a variety of formats. Rolled maps can be ordered laminated or plain paper. Paper maps are also available folded in a handsome polybag.

FREE DISPLAYS!

Displays fit into just 1 square foot of floor space, but the profits they generate are big league. **Paper:** Display holds 36 maps **Laminated:** Display holds 24 maps

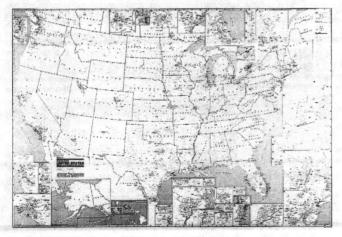


COLORPRINT POLITICAL MAPS



It's a new concept in maps. Giant $50'' \times 38'''$ full color beauties in sturdy tubes that make them easy to display and easy to carry. The maps come laminated, which makes them durable and markable. They are suitable for framing, or purchasers can hang the maps. Perfect for school, home, and office use.

*Sizes vary slightly from map to map.



CLEARTYPE BUSINESS MAPS

Cleartype Business Maps strip away unnecessary detail so business people can focus on the essentials. These are black and white outline maps with information such as populations of cities and towns, county names and outlines, and zip codes. Maps vary in size, information provided, and area of coverage.


Hundreds of Cleartype Maps are available. For catalog and price list, call toll-free 1-800-432-MAPS.

MOUNTING AND FRAMING

MOUNTING

We offer a variety of mountings to satisfy the diverse needs of users. Spring roller cases give immediate access to the maps, yet leave wall space available for other uses when the maps are not needed.


With board mounting, the map is pinnable, an option many business executives utilize for marking information on the map. Whether you select board mounting or the spring roller case, the map surface is laminated, adding durability and markability to the map.



FRAMING

From traditional to modern settings, we offer frames to fit the decor. Select from handsome walnut finished wood or stylish metal frames. Our framed maps are equally at home in corporate conference rooms and the family room.





STATE AND CITY ROAD MAPS

INDIANA



STATE MAPS

Alabama Alaska (Southern) Arizona Arkansas California Colorado Connecticut Delaware/Maryland Florida Georgia Hawaii Idaho/Montana Illinois Indiana lowa Kansas Kentucky Louisiana Maine Maryland/Delaware Massachusetts Michigan Minnesota Mississippi Missouri Nebraska Nevada New Hampshire New Jersev New Mexico New York North & South Carolina North & South Dakota Ohio Oklahoma Oregon Pennsylvania Rhode Island Tennessee/Kentucky Texas Utah Vermont/Maine/NH Virginia Washington West Virginia Wisconsin Wyoming

CITY MAPS (BY STATE) Alabama Birmingham Montgomery

Arizona Phoenix Tucson

Arkansas Little Rock

California

Contra Costa Co. West Fresno Long Beach & S. LA Los Angeles Freeway Los Angeles, Hollywood Marin County (Southern) Oakland & E. Bay Cities Orange County Riverside Sacramento San Bernardino San Diego San Fernando Valley San Francisco (Northern Peninsula) San Francisco Peninsula (Central) San Gabriel Valley San Jose & S. Bay Cities Stockton

Colorado Springs Denver

Connecticut Bridgeport & Vicinity Greater Hartford Litchfield-Torrington New London/Groton/ Norwich Norwalk/Darien/New Canaan

Delaware Greater Wilmington District of Columbia Washington Visitors Map Washington D.C. & Vicinity

Florida Daytona Beach/Volusia Florida Keys Fort Lauderdale/Broward Jacksonville/Duval Cty. Kissimmee/St. Cloud/ Osceola Cty. Miami/Dade Cty. Naples Ocala/Marion Cty. Orlando/Orange County Palm Beach Cty./ West Palm Sarasota St. Petersburg Tampa/Hillsborough

ADCS VISITO

Georgia Atlanta Visitors Map Augusta Savannah

Idaho Pocatello

Illinois Chicago Metro

Chicago Streets Joliet & Vicinity Indiana

Indianapolis

lowa Des Moines

Kentucky Louisville

Louisiana New Orleans

Maryland Annapolis Visitors Baltimore Visitors

Massachusetts Boston Red Map Boston Souvenir Map Boston Transit Greater Springfield Greater Worcester

Michigan Detroit

Minnesota Minneapolis/St. Paul

Mississippi Jackson

Missouri Kansas City Springfield St. Louis (Greater)

Nebraska Omaha/Council Bluffs

New Mexico Albuquerque/Santa Fe

Nevada Las Vegas Reno

New York Albany & Capital District Bronx Brooklyn Buffalo Long Island Roads Manhattan Manhattan Bus Routes NYC 5-in-1 Souvenir NYC Subways Queens Staten Island Syracuse (Greater)

New

WEnglan

WE IZATI OUCH NO

1111

North Carolina Burlington

1.18

Charlotte Durham Fayetteville Greensboro & Vicinity Lumberton Raleigh Rocky Mount Wilmington Winston-Salem

Ohio Akron Canton Cincinnati Cleveland Columbus Dayton Fairfield/Middletown Portsmouth & Scioto Cty. Sandusky & Erie Cty. Toledo Youngstown Zanesville & Mukingum Cty.

Oklahoma Oklahoma City/Tulsa

Oregon

Portland Salem Pennsylvania Allentown/Bethlehem Erie Harrisburg & Vicinity

Lancaster Pittsburgh Philadelphia/Camden Reading/Berks Cty. Greater Scranton Wilkes-Barre

Rhode Island Newport Providence South Carolina Anderson Columbia Florence Grand Strand/Myrtle Beach Greenville Hilton Head Spartanburg/Spartanburg Cty. Walterboro

Tennessee Chattanooga & Hamilton Cty. Clarksville & Montgomery Cty. Memphis Nashville

Texas Austin Corpus Christi Dallas El Paso Fort Worth Galveston Houston San Antonio

Utah Salt Lake City/Ogden

Virginia Arlington Cty. Hampton/Newport News Norfolk/Virginia Beach Richmond Roanoke & Roanoke Cty. Williamsburg Visitors Map


Washington Seattle Spokane Tacoma

West Virginia

Clarksburg Charleston Huntington, Cabell & Wayne Cty. Parkersburg

Wisconsin Milwaukee

Canada/Puerto Rico Ontario Quebec/Atlantic Provinces Puerto Rico



THE LANGENSCHEIDT PUBLISHING GROUP

ADC "THE MAP PEOPLE"

In the Mid-Atlantic, ADC's large-scale, colorful, accurate, and up-to-date publications have become the authoritative references for business, government, recreational, and tourist map users. Thousands of revisions are made in these maps every year to ensure their timeliness and accuracy.

CREATIVE SALES/AMERICAN MAP

Creative Sales publishes atlases, street maps, and wall maps that are renowned in Chicago and throughout the Mid-West. And its national road atlases are earning the same reputation for quality, comprehensiveness, and accuracy.

TRAKKER/NATIONWIDE

In Florida, America's No. 1 vacationland, Trakker maps are the No. 1 map brand. Trakker's complete line of pocket maps and atlases covers the state from Jacksonville and the panhandle to Miami and the Keys.

ARROW MAP, INC.

In New England, the shortest distance between two points is an Arrow. Whether you're in Boston to do business or vacationing on the Maine seashore, Arrow maps will help you find your way.












LANGENSCHEIDT PUBLISHERS, INC.

Bilingual Dictionaries


The most complete, bestselling line of bilingual dictionaries in the world. From Lilliput, the world's smallest dictionary to the four-volume Muret-Sanders Encyclopedic Dictionary, Langenscheidt offers a variety of sizes, prices, and languages to satisfy all manner of students, travelers, and business people.

Travel Products

Our Self-Guided Travel Guides give tourists the freedom to arrange their own trips, to get away from tour guides and tour groups. And, to make communication in foreign lands easier, we offer a variety of language aids: the Survival Series phrase books, Jiffy Phrasebooks and Travel Packs, and Quick & Easy Cassette Packs.



AMERICAN MAP CORPORATION New for 1991 · A New Line of Euro Maps



TAKE AN AMERICAN MAP WITH YOU WHEN YOU HIT THE ROADS OF EUROPE.

WITH OUR NEW LINE, travelers have the widest possible choice. Select from hard-cover atlases and easy-to-carry pocket maps. Pick from maps that cover broad regions of the continent or city maps that will guide users through every narrow passage. We cover all the most popular vacation spots as well as many offthe-beaten path destinations.

Whatever the selection, our maps make for easy travel. Scales are consistent, which makes it simple to compare distances between various points.

ATLASES

The perfect choice when you have a lot of ground to cover. The large size, $8\frac{1}{2}$ "×11", makes them easy to read. Our atlases detail countries and regions, including all major roads and points of interest. Maps are continuous from page to page, an arrangement that makes it easy to chart your progress as you drive. The atlases also feature detailed maps of important metropolitan areas.

THE TRAVEL ATLAS SERIES

A unique concept in maps. Pocket size makes them easy to carry. Large scale maps make them easy to read, even when driving on foreign roads. Generous overlapping of maps means your destination never drops off the edge of the page. The atlases show major roadways and points of interest. City insets show details of local streets. An index makes it simple to find destinations on the maps.

REGIONAL AND COUNTRY MAPS


Our regional and country maps combine coverage of a broad area, large scale that makes them easy to read, and the convenience of a pocket-size format.

Euro Tour maps are designed particularly for tourists. Points of interest are highlighted on the maps. These points of interest are shown in color photos accompanied by descriptions that help travelers plan their itineraries. It's a map and tour guide in one.


Euro Cart maps provide wider coverage. Most maps of this type cover either a large region of a country or an entire country. In addition to the basic map, special inset maps of major cities are included that are detailed enough to show local streets.

CITY MAPS

Everything you need to navigate city streets. Whether you are on foot or in a car, the exceptional detail and clarity of these maps lets you find your destination quickly and easily. In addition to city streets, major buildings, parks, and public transportation facilities are shown.




AMERICAN MAP CORPORATION America's Source for Atlases



THE GREAT WORLD ATLAS

The Great World Atlas provides state-of-the-art cartography; 32 pages of breathtaking landscape satellite photographs; a variety of thematic maps on population, climate, and religion; and more. It's a work of beauty, quality, and value that is unmatched anywhere. Hardcover

BUSINESS MAPS & ATLASES



PINSTRIPE MAPS

Perfect for the business person who's on the go. We've taken our best-selling, full-size Cleartype Wall Maps and put them in a pocket size format. Seven titles are available showing different geographic areas and business information. Protective cover makes the maps exceptionally durable.


THE BUSINESS CONTROL ATLAS (BCA)

The BCA is the single most comprehensive source of basic marketing data for the US, Canada, and Puerto Rico. It offers outline maps that show county outlines and names, all cities and towns with populations of 1,000 and over, and MSA boundaries. Essential for anyone involved in marketing, advertising, sales, distribution, transportation, traffic control, and site evaluation.

UNITED STATES ZIP CODE ATLAS (ZCA)

An essential tool for anyone who does business by mail. The ZCA's two-color maps clearly designate 3-digit zip code areas. The detailed indexes specify the 5-digit zip codes for all places shown on the maps.

ECONOMY ATLASES



QUICK AND EASY WORLD ATLAS

A unique combination of comprehensiveness and value. This new atlas contains more maps, place names, and data than many high priced atlases, but at an economy atlas price. All the maps are completely up to date. A comprehensive index makes it easy to find exactly the information desired.

Heavy, laminated paper cover, 48 pages

SCHICK ANATOMY ATLAS

Features 30 charts, each with its own transparent nomenclature overlay. The charts identify and illustrate body parts. Laminated paper cover with comb-binding.

SCHOLASTIC WORLD ATLAS

Our best seller. The Scholastic World Atlas is a perennial favorite of students of all ages. The maps are clear, accurate, and in beautiful full color.

Paperbound, 48 pages

STUDENT'S WORLD ATLAS

16 pages of full color maps plus an 8-page index make this an outstanding value. The maps give users clear understanding of geography. Available in English and Spanish. Paperbound, 24 pages

COLORPRINT WORLD ATLAS

The lowest priced of our economy atlases. This outstanding combination of value and quality provides 16 pages of full-color maps.

Paperbound, 16 pages

STUDENT'S ATLAS OF THE BIBLE

Breathes new life into the Old and New Testaments. Beautiful maps and illustrations show ancient kingdoms and the movements of biblical peoples. Available in English and Spanish.

Paperbound, 16 pages


ATLAS OF HUMAN ANATOMY

A perfect introduction to anatomy. Provides a quick, clear view of systems and organs. Available in English and Spanish. Paperbound, 16 pages


STUBS


Invaluable guide to seating arrangements of major New York City theatres, stadiums, and arenas. Includes seating capacities and box office addresses and phone numbers.











,


-

N

÷ 1

-

۱. •.



 \cdot , - · · ·

.

Ň