STANDARD FORM 118
DECEMBER 1953
PRESCRIBED BY GENERAL
SERVICES ADMINISTRATION
REGULATION 2-IV-201.00
0109 200 8600

REPORT OF EXCESS REAL PROPERTY

1. HOLDING AGENCY NO. E-76

2. DATE OF REPORT 28 Oct 1976 GSA CONTROL NO. (GSA use

DATE RECEIVED (GSA use only)

3. TO (Furnish address of GSA regional offices)
General Services Administration, Region 4
Real Property Division, Public Buildings
Atlanta, Georgia 30309 Service

4. FROM (Name and address of holding agency)
Commander, Atlantic Division, Naval
Facilities Engineering Command
Norfolk, Virginia 23511

5. NAME AND ADDRESS OF REPRESENTATIVE TO BE CONTACTED

Commander, Atlantic Division

Naval Facilities Engineering Command Norfolk, Virginia 23511

7. PROPERTY IDENTIFICATION

Well Sites Nos. 6 & 7 (1.31 acres) Jacksonville, North Carolina 6. NAME AND ADDRESS OF CUSTODIAN

Marine Corps Base

Camp Lejeune, North Carolina 28542

8. PROPERTY ADDRESS (Give full location)

Marine Corps Base

Camp Lejeune, North Carolina 28542

9.		SPACE D	ATA.			10.	LAND
USE	NUMBER OF BUILDINGS (1)	FLOOR AREA (Sq. ft.) (2)	NUMBER OF FLOORS (3)	FLOOR LOAD CAPACITY (4)	CLEAR HEADROOM (5)	(From SF 118b)	ACRE OR SQUARE FEET
A. OFFICE						A. FEE	1.31 acres
B. STORAGE						B. LEASED	
C. OTHER (See 9 F)						C. OTHER	
D. TOTAL (From SF 118a)						D. TOTAL	1.31 acres
E. GOV'T INTEREST: (1) OWNER			F. SPECIFY "OT	HER" USE ENTERED	IN C ABOVE		

11.	COST TO GOVE	RNMENT		12. LEASEHOLD(S) DATA (Use separate sheet i	if necessary)
п	ГЕМ	SCHEDULE	COST	A. TOTAL ANNUAL RENTAL	5
A. BUILDINGS, STRUG AND MISCELLANED	TURES, UTILITIES,			B. ANNUAL RENT PER SQ. FT. OR ACRE	5
AND MISCELLANEO	DUS FACILITIES	A (Cot d)	\$	C. DATE LEASE EXPIRES	
B. LAND		B (Col. f)	11.00	D. NOTICE REQUIRED FOR RENEWAL	
C. RELATED PERSON	AL PROPERTY	C (Col. h)		E. TERMINAL DATE OF RENEWAL RIGHTS	
D. TOTAL (Sum of 1)	(A, 11B, and 11C)		\$1.00	F. ANNUAL RENEWAL RENT PER SQ. FT. OR ACRE	5
E. ANNUAL PROTECT	TION AND MAINTENAL			G. TERMINATION RIGHTS (in days)	

None

3. DISPOSITION OF PROCEEDS

Net proceeds from the sale of family

housing related lands shall be remitted to the Family Housing Management Account, 15. HOLDING AGENCY USE Defense (97 x 0700)

14. TYPE OF CONSTRUCTION

N/A

16. RANGE OF POSSIBLE USES

Unused

17. NAMES AND ADDRESSES OF INTERESTED FEDERAL AGENCIES AND OTHER INTERESTED PARTIES


None known

Property is comprised of two tracts, identified as Well Sites Nos. 6 & 7, containing .56 of an acre and .75 of an acre, respectively, of unimproved land, together with an easement leading from Bell Fork Road along a trash road approximately 300 yards southwest to Well Site No. 6. General location of the property is indicated on (continued)

19. REPORT AUTHORIZED BY

N. D. FALK, CDR, CEC, USN

Head, Facilities Planning and Real Estate Department SIGNATURE



18. Remarks (continued)

Marine Corps Base, Camp Lejeune, Public Works Sketch No. 299, attached hereto as Exhibit "A".

Narrative descriptions and survey drawings of the excess property are indicated in the Attorney's Report on Title, attached hereto as Exhibit "B".


The property has been screened throughout the Department of Defense and the Coast Guard with negative results.

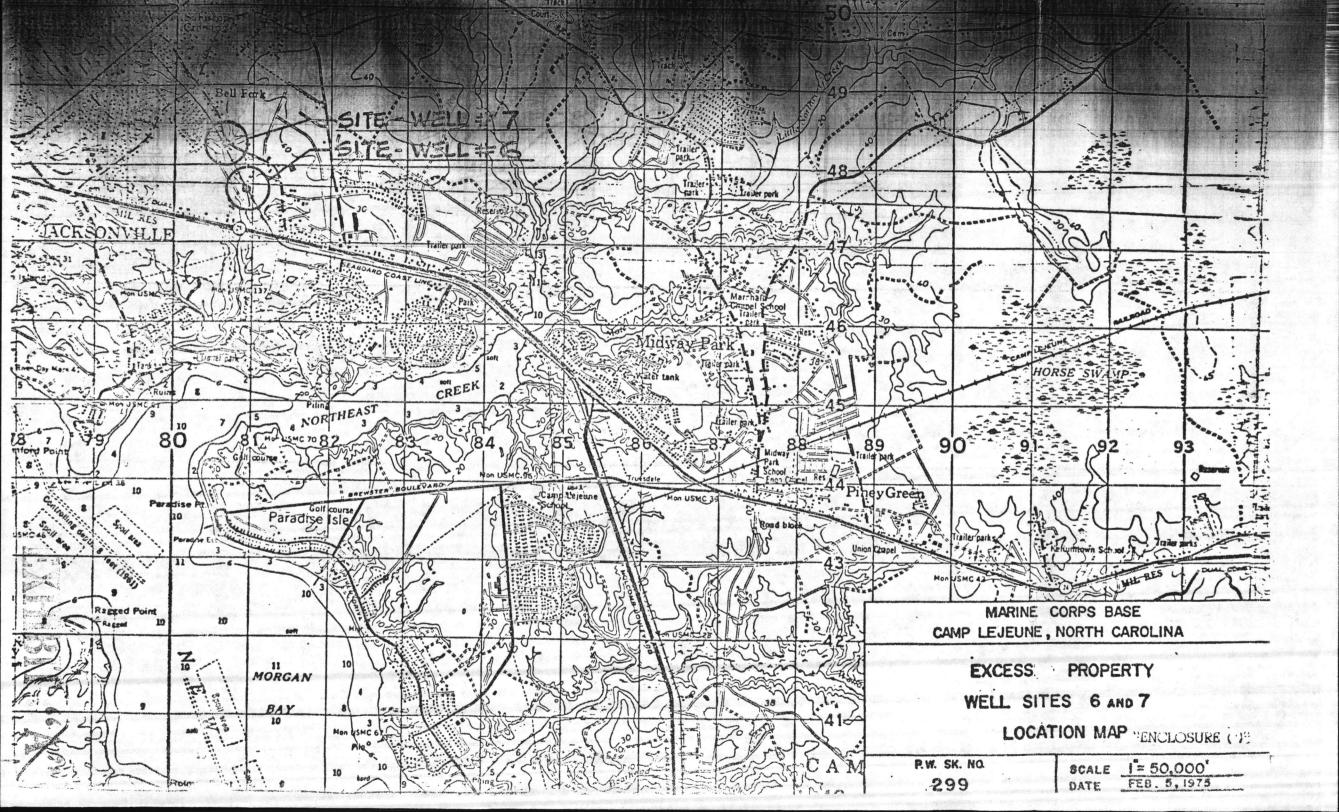
There is no known cultural or historical significance in regards to subject property.

No known flooding hazards exist in regards to subject property.

and the control of t The control of the control of
The state of the s
The state of the s
No. by

STANDARD FORM 118b DECEMBER 1953 1. HOLDING AGENCY NO. PRESCRIBED BY GENERAL PAGE 1 OF 1 PAGES
OF THIS SCHEDULE E-76 LAND SERVICES ADMINISTRATION 3. GOVERNMENT INTEREST REGULATION 2-1V-201.00 GSA CONTROL NO. (GSA 0109 200 8700 LEASE LICENSE SCHEDULE B-SUPPLEMENT TO REPORT OF EXCESS REAL PROPERTY PERMIT EASEMENT INFORMAL AGREEMENT FEE EXCESS REAL PROPERTY TRACT LINE TRACT NAME OF FORMER OWNER OR LESSOR ACQUIRED NO. NO. TYPE OF AND ADDRESS ACRES OR RESTRICTIONS ON USE OR TRANSFER OF (Acres or ANNUAL COST ACQUISITION SQUARE FEET GOVERNMENT INTEREST aq. 1t.) RENTAL (a) (c) (d) (e) (f) (g) (h) (i) 2 Net proceeds from the sale of family housing related lands shall be remitted to the 3 Family Housing Management Account, Defense (97 x 0700) 4 5 1* Tarawa Terrace Inc. .56ac 0 Purchase None known 6 1028 South Boulevard 1.31 ac £ 1.00 7 Charlotte, North .75ac 0 Purchase None known 8 Carolina 9 10 11 12 Tract 1 includes an easement leading from Bell Fork Road approximately 800 yards 13 southwest along a trash road to Well Site No. 6. 14 15 16 17 18 19 20 21 22 23 24 25 26 27 28 29 30 31 32 TOTAL 1.31 ac 1.31ac 1.00







	•
The Control of the Co	

